







and Context

Background Transportation Plan

Next Steps

and Context

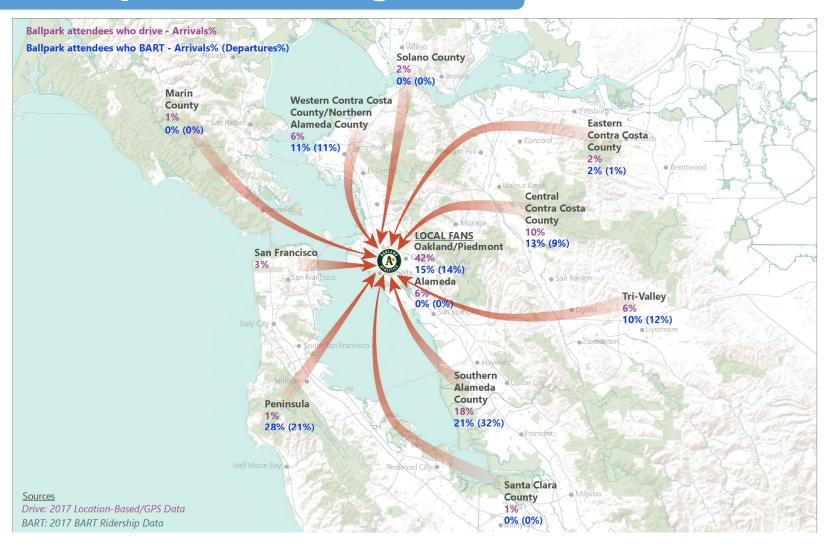
Background Transportation Plan

Next Steps





Where People Are Coming From?



Site Opportunities and Constraints

Challenges:

- BART ~1 mile from development
- Railroad tracks and waterfront constrain access and circulation
- Maintain access for current residents and businesses

Benefits:

- More urban location will allow for more walk, bike, transit, scooter trips
- Ability to use existing garage capacity
- More commerce across neighboring business districts
- Opportunity to build transportation infrastructure that will benefit *all Oaklanders*



Credit: bisnow.com

Evaluation Criteria

- 1. Conformance with City Policies and Plans
- **2. Reduce vehicle trips by 20%:** AB 734 expedited approval and time-limited appeals process
- **3. CEQA: Reduce VMT per capita by 15% compared to region:** *Transportation Impact Review Guidelines (TIRG)*










and Context

Background Transportation Plan

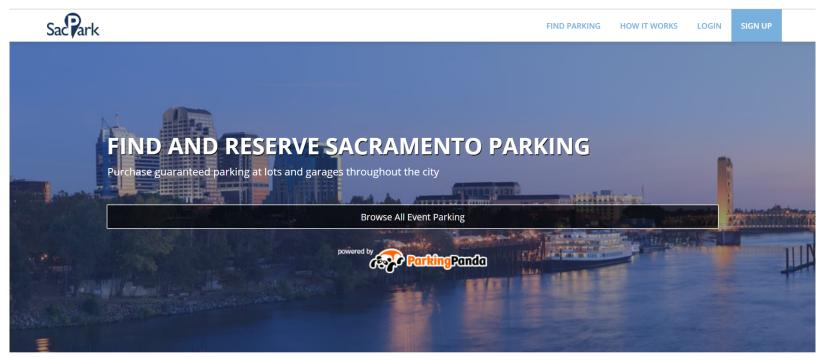
Next Steps

Parking Management

Parking supply and price are directly linked to whether or not people choose to drive or more sustainable modes








Credit: reserve.sacpark.org

- Downtown area parking reservation & management program run by City
- Established in conjunction with development of zero-parking Goldenl Arena
- In SacPark's first two weeks system generated nearly \$1 million in revenue from ticket holders only
- Over time, parking citations declined and parking revenue increased

Proposed Parking Strategies

- Reduced on-site parking
- Developing a city parking reservation system
- On street parking management tools:
 - RPP expanded hours and locations
 - More meters
 - Ability to meter until 10 PM and on Sundays/holidays
 - Dynamic pricing



Credit: www.parkme.com

TNC (Uber/Lyft) Management

- With parking restrictions, many would choose to take TNCs
- No local authority to regulate TNCs (CPUC regulates)
- Pick-up and drop-off activity must be managed



Credit: Sam Schwartz

TNC (Uber/Lyft) Management

- Proposal to limit activity to under freeway lots (0.5 miles from site), and 400 onsite vehicles per hour
- TNCs must voluntarily agree to participate
- Will enforce illegal pickups and drop-offs
- Considering restricting side streets to local access



Credit: Sam Schwartz

Transit

- With parking and TNC restrictions, need another way for people to arrive
- Project is seeking to improve the attractiveness of transit
- Benefits existing residents, essential for low-income and those with disabilities.

4

Figure 4: AC Transit Bus Frequency and Oakland Equity Index

Image: OakDOT/AC Transit Draft Transit Action Strategy

Transit – Increasing speed and reliability

- Exploring bus lanes to connect to each BART station
 - Reduces transit times by 25%
 - Benefits are yearround
 - Improve reliability, key passenger experience metric




Credit: Maryland Transit Administration

Transit – Increasing affordability & connections

- AC Transit proposal to extend/modify routes = more transit connections and service for Oaklanders
- Fare bundling, passes, and discounts
- Schedule coordination with BART, ferries, Amtrak, etc.



Mobility Hub



Credit: City of Long Beach

Mobility Hub

- Connections to transit, bike share, scooter share, etc.
- Bike valet/station to store bikes
- Restrooms, water fountains
- Other elements make this part of gameday experience



Second Crossing/BART Infill Station





BART Route with Proposed Station Locations Identifiable Districts within Downtown

Pedestrian Connections

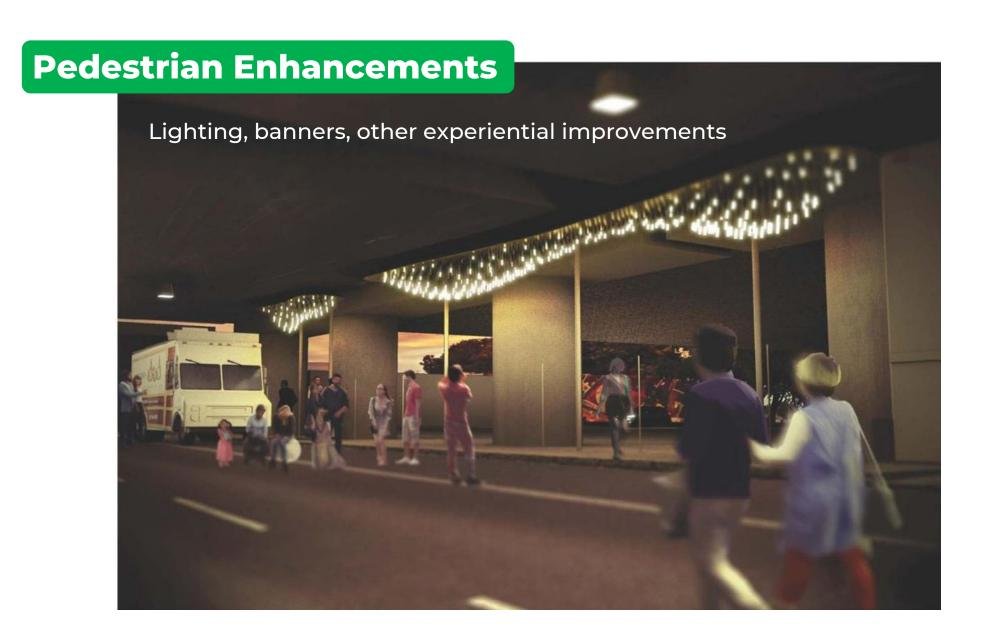
Key pedestrian routes to each BART station being developed; considering:

- 12th St/Downtown: Broadway, Washington & MLK; Washington ped only during gamedays
- West Oakland: 7th & 3rd Streets
- Lake Merritt: Oak, 8th, 2nd, & Water Streets

Evaluated for:

- Sidewalk and crossing improvements
- Evaluating sidewalk width, gaps and obstructions






Bicycle Connections

Proposed bike network connecting to each BART station; key projects:

- MLK cycletrack
- 3rd St bike lane improvements
- Embarcadero West path
- Additional routes being developed

Other amenities:

- Bike valet/bike station
- Bike parking



Pedestrian & Bicycle Grade Separation

Studying options for one grade separated Ped/Bike crossing at:

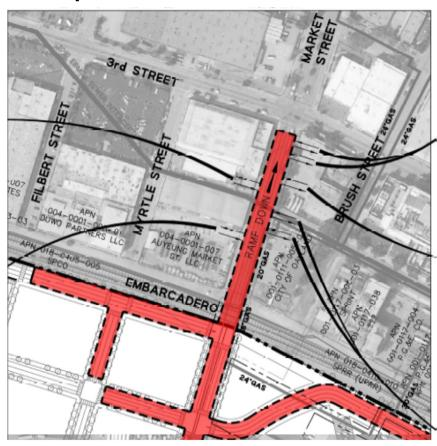
- Jefferson St
- Clay St
- Potentially Washington



Vehicle Access & Grade Separation

- Market Street main vehicle street
- Railroad tracks can be blocked for long periods of time
- Evaluating feasibility of grade separated crossing, especially at Market
- Assessing level of service (not a significance threshold under CEQA)

Underpass at Market Street



Credit: RSE and BKF Engineers

Port Truck Traffic

Port working with A's to:

- Ensure truck access and circulation with the project
- Ensure conformance with West Oakland Truck Management Plan
- Design for safety with growth



Credit: Noah Berger, SF Chronicle

Gondola



Credit: Oakland A's








and Context

Background Transportation Plan

Next Steps

Next Steps

- Further analysis with the applicant
- Council action needed on some items
- Identify implementation roles and responsibilities



Credit: Oakland A's