OFFIGE OF THE OIL TO CLERK
OAKLAND

APPROVED-AS TO FORM AND LEGALITY
DEPUTY CITY ATTORNEY

## **OAKLAND CITY COUNCIL**

RESOLUTION NO. 86960 C.M.S.

RESOLUTION OF FORMATION OF COMMUNITY FACILITIES DISTRICT NO. 2017-1 (BROOKLYN BASIN PUBLIC SERVICES) AND AUTHORIZATION OF LEVY OF SPECIAL TAX THEREIN

WHEREAS, on October 3, 2017, the City Council ("City Council") of the City of Oakland ("City") adopted Resolution No. 86921 C.M.S. entitled, "A RESOLUTION OF INTENTION OF THE CITY OF OAKLAND TO: ESTABLISH CITY OF OAKLAND COMMUNITY FACILITIES DISTRICT NO. 2017-1 (BROOKLYN BASIN PUBLIC SERVICES); SCHEDULE A PUBLIC HEARING; LEVY A SPECIAL TAX TO FINANCE THE MAINTENANCE OF CERTAIN PUBLIC IMPROVEMENTS: AND APPROVE A PROPOSED BOUNDARY MAP FOR COMMUNITY FACILITIES DISTRICT NO. 2017-1 PURSUANT TO THE MELLO-ROOS COMMUNITY FACILITIES ACT OF 1982; AND FIND COMPLIANCE WITH THE CALIFORNIA ENVIRONMENTAL QUALITY ACT (CEQA), EACH AS A SEPARATE AND INDEPENDENT BASIS, CEQA GUIDELINE SECTIONS 15162 SUBSEQUENT ENVIRONMENTAL IMPACT REPORTS (EIRS) AND NEGATIVE DECLARATIONS, 15183 PROJECTS CONSISTENT WITH A COMMUNITY PLAN, GENERAL PLAN, OR ZONING, 15301 EXISTING FACILITIES; AND SECTION 15308 ACTIONS BY REGULATORY AGENCIES FOR PROTECTION OF THE ENVIRONMENT" ("Resolution of Intention"), wherein it declared its intention to establish a community facilities district to be known as the "City of Oakland Community Facilities District No. 2017-1 (Brooklyn Basin Public Services)" ("CFD No. 2017-1" or the "Brooklyn Basin District"), and to levy an annual special tax ("Special Tax") to pay the costs to maintain certain public improvements pursuant to the Mello-Roos Community Facilities Act of 1982, as amended (Government Code Section 53311 et seq.) (the "Act"); and

WHEREAS, the Resolution of Intention incorporated by reference a map of the proposed boundaries of CFD No. 2017-1 (the "Boundary Map," attached as <u>Exhibit 4</u> to the Resolution of Intention); and

WHEREAS, the Resolution of Intention described the public services and administrative costs eligible to be funded by CFD No. 2017-1 (collectively, the "Services," attached as <u>Exhibit 2</u> to the Resolution of Intention); and

WHEREAS, the Resolution of Intention described the rate and method of apportionment of the Special Tax to be levied among parcels of nonexempt real property within CFD No. 2017-1 in order to pay for the Services (the "Rate and Method of Apportionment," attached as Exhibit 3 to the Resolution of Intention); and

WHEREAS, the Resolution of Intention and all of its exhibits and attachments, including the Fiscal Agreement attached thereto as Exhibit 6, are on file with the City Clerk of the City of Oakland ("City Clerk"), with a full copy of said Resolution of Intention and all of its exhibits attached hereto as Attachment A, and the provisions thereof are all incorporated herein by this reference as if fully set forth in this Resolution; and

WHEREAS, the Resolution of Intention called for the City Council to hold a public hearing on the formation of CFD No. 2017-1 on November 7, 2017, and the City Council held the public hearing on the formation of the CFD as required by the Act and the Resolution of Intention; and

WHEREAS, prior to the adoption of the Resolution of Intention, landowners representing 100% of the qualified electors within CFD No. 2017-1 subject to the Special Tax filed with the City Clerk a Waiver and Consent with Respect to Conduct of Public Hearings and Mail Ballot Election for Landowner Election for a Community Facilities District (the "Waiver and Consent," a form of which is attached as <a href="Exhibit 5">Exhibit 5</a> to the Resolution of Intention), by which, among other things, the time limits and related requirements with respect to the formation of CFD No. 2017-1 and preparation and distribution of election materials were waived; and

WHEREAS, consistent with the Waiver and Consent, no written protests have been filed with the City Clerk with respect to the formation of CFD No. 2017-1 by fifty percent (50%) or more of the registered voters residing within the boundaries of CFD No. 2017-1 or by property owners that own fifty percent (50%) or more of the land area within CFD No. 2017-1 and not exempt from the Special Tax; and

WHEREAS, the Special Tax proposed to be levied by CFD No. 2017-1 to pay for the Services has not been eliminated by protest of fifty percent (50%) or more of the registered voters residing within the boundaries of CFD No. 2017-1 or by property owners that own fifty percent (50%) or more of the land area within CFD No. 2017-1 and not exempt from the Special Tax; and

WHEREAS, all interested persons desiring to be heard on all matters relating to the formation of CFD No. 2017-1, the Services and the levy of the Special Tax were heard at the public hearing and a full and fair hearing was held; and

WHEREAS, the City was fully advised at the public hearing regarding the formation of CFD No. 2017-1, and it was determined that a majority protest under Section 53324 of the Act was not made at the hearing; and

WHEREAS, the City Council has adopted this Resolution pursuant to Section 53325.1 of the Act, thereby completing its proceedings for formation of proposed CFD; now, therefore, be it

**RESOLVED:** That the City Council finds and determines that the foregoing recitals are true and correct; and be it

**FURTHER RESOLVED:** That the proposed Special Tax to be levied within CFD No. 2017-1 has not been precluded by majority protest pursuant to Section 53324 of the Act; and be it

**FURTHER RESOLVED**: That formation of CFD No. 2017-1 is in conformity with the City's Amended and Restated Local Goals and Policies and Appraisal Standards for Community Facilities Districts, as adopted by Resolution No. 85664 C.M.S. on June 17, 2015 (the "Restated Goals and Policies"), with a copy of the Restated Goals and Policies attached as <u>Exhibit 1</u> to the Resolution of Intention; and be it

**FURTHER RESOLVED:** That the Services that are proposed to be financed by CFD No. 2017-1, as set forth in Exhibit 2 to the Resolution of Intention, are hereby found to be necessary as the result of development occurring within CFD No. 2017-1; and be it

FURTHER RESOLVED: That the proposed Rate and Method of Apportionment of the Special Tax among parcels of nonexempt real property within CFD No. 2017-1, described in sufficient detail to allow each parcel owner within the Brooklyn Basin District to estimate the maximum amount each such owner will have to pay (acknowledging certain permitted exemptions as provided for under the Rate and Method of Apportionment), as set forth in Exhibit 3 of the Resolution of Intention, is hereby found to be reasonable; and be it

<b>FURTHER RESOLVED:</b>	That the Office of the City Administrator	of the City of
Oakland or its designee ("City	Administrator"), located at	, Oakland,
California; Phone No. (510)	, is the office of the City that will be	responsible for
preparing annually a current roll of	special tax levy obligations by assessor's pare	cel number, and
that will be responsible for estimating	ng future special tax levies pursuant to Section	1 53340.2 of the
Act, and be it		

**FURTHER RESOLVED:** That upon recordation of a notice of special tax lien pursuant to Section 3114.5 of the Streets and Highways Code, a continuing lien to secure each levy of the Special Tax shall attach to all nonexempt real property in CFD No. 2017-1 and this lien shall continue in force and effect until collection of the tax by the legislative body ceases; and be it

**FURTHER RESOLVED:** That the Boundary Map, attached as Exhibit 4 to the Resolution of Intention, recorded in Book 18 of Maps of Assessments and Community Facilities Districts at Page 85 in the Office of the County Clerk-Recorder in Alameda County, is hereby approved and is incorporated herein by this reference, and shall be the boundaries of CFD No. 2017-1; and be it

**FURTHER RESOLVED:** That all proceedings taken in connection with the establishment of CFD No. 2017-1 and the levy of the Special Tax have been duly considered by the City Council and are hereby found and determined to be valid and in conformity with the requirements of the Act; and be it

**FURTHER RESOLVED**: That the community facilities district designated as "City of Oakland Community Facilities District No. 2017-1 (Brooklyn Basin Public Services)" in the City of Oakland, County of Alameda, is hereby established pursuant to the Act; and be it

**FURTHER RESOLVED:** That pursuant to the provisions of the Act, the proposition of the levy of the Special Tax shall be submitted to the qualified electors of CFD No. 2017-1 at an election, the time, place and conditions of which election shall be as specified by a separate resolution; and be it

**FURTHER RESOLVED:** That this Resolution shall become effective immediately upon passage.

IN COUNCIL, OAKLAND, CALIFORNIA,

, 2017

PASSED BY THE FOLLOWING VOTE:

**AYES-**

BROOKS, CAMPBELL-WASHINGTON, GALLO, GIBSON MCELHANEY, GUILLÉN, KALB, KAPLAN AND PRESIDENT REID—

TTEST:

NOES-Ø

ABSENT- (

ABSTENTION (1)

LaTonda Simmons

City Clerk and Clerk of the Council

City of Oakland, California

#### **ATTACHMENT A**

Copy of Resolution of Intention for City of Oakland Community Facilities District No. 2017-1 (Brooklyn Basin Public Services) FILED
OPPICE OF THE OILY GLERK
OAKLAND

2017 SEP 21 PH 12: 10

REVISED
APPROVED AS TO form AND LEGALITY
DEPUTY CITY ATTORNEY

### **OAKLAND CITY COUNCIL**

RESOLUTION NO8 6 9 2 1 ... C.M.S.

A RESOLUTION OF INTENTION OF THE CITY OF OAKLAND TO: ESTABLISH CITY OF OAKLAND COMMUNITY FACILITIES DISTRICT NO. 2017-1 (BROOKLYN BASIN PUBLIC SERVICES); SCHEDULE A PUBLIC HEARING: LEVY A SPECIAL TAX TO FINANCE THE MAINTENANCE OF CERTAIN PUBLIC IMPROVEMENTS; AND APPROVE A PROPOSED BOUNDARY MAP FOR COMMUNITY FACILITIES DISTRICT NO. 2017-1 PURSUANT TO THE MELLO-ROOS COMMUNITY FACILITIES ACT OF AND FIND COMPLIANCE WITH THE CALIFORNIA ENVIRONMENTAL QUALITY ACT (CEQA), EACH AS A SEPARATE AND INDEPENDENT BASIS, CEQA GUIDELINE SECTIONS 15162 SUBSEQUENT ENVIRONMENTAL IMPACT REPORTS (EIRS) AND DECLARATIONS, 15183 PROJECTS CONSISTENT WITH A COMMUNITY PLAN, GENERAL PLAN, OR ZONING, 15301 EXISTING FACILITIES; AND SECTION 15308 ACTIONS BY REGULATORY AGENCIES FOR PROTECTION OF THE ENVIRONMENT

WHEREAS, on January 20, 2009, the City of Oakland City Council ("City Council") adopted Resolution No. 81769 C.M.S., resolving all appeals and approving Vesting Tentative Tract Maps 7621 ("VTTMs") within the D-OTN Oak to Ninth District; where the VTTMs showed the creation of three small parks and other public improvements and services as part of the development project; and whereby Conditions of Approval 38 and 39 require the project sponsor, as defined in Resolution No. 79981 C.M.S., to enter into an agreement with the City to secure the long-term maintenance of said parks and other public improvements if the latter is offered for dedication to and accepted by the City as set forth in Attachment A to this resolution; and

WHEREAS, the City of Oakland (the "City") desires to establish a community facilities district to provide funds to maintain certain necessary public improvements to be constructed to meet increased demands to be placed on the City as a result of development within the Brooklyn Basin District (as defined below); and

WHEREAS, in order to finance the cost of such maintenance (the "Services," as set forth on Exhibit 2), the City proposes to establish a community facilities district in accordance with the Mello-Roos Community Facilities Act of 1982, as amended (Government Code Section 53311 et seq.) (the "Act"); and

WHEREAS, pursuant to the Act, on July 2, 2013, the City has heretofore adopted local goals establishing policies and appraisal standards for the formation and use of community facilities districts, which were subsequently amended and restated by the Amended and Restated Local Goals and Policies and Appraisal Standards for Community Facilities Districts, as adopted by the City Council (Resolution No. 85664 C.M.S.) on June 17, 2015 (the "Restated Goals and Policies"), with a copy of the Restated Goals and Policies attached hereto as Exhibit 1 and incorporated herein by reference; and

WHEREAS, the proposed community facilities district shall be known as the "City of Oakland Community Facilities District No. 2017-1 (Brooklyn Basin Public Services)" ("CFD No. 2017-1" or the "Brooklyn Basin District"); and

WHEREAS, the Services, including incidental expenses that are proposed to be financed by the Brooklyn Basin District are set forth on Exhibit 2 attached hereto and incorporated herein by reference; and

WHEREAS, except where funds are otherwise available, the City shall levy an annual special tax sufficient to pay for the Services, secured by recordation of a continuing lien against all nonexempt real property within CFD No. 2017-1 ("Special Tax"); and

WHEREAS, the proposed rate and method of apportionment of the Special Tax to be levied among parcels of non-exempt real property within the Brooklyn Basin District, in sufficient detail to allow each parcel owner within the proposed Brooklyn Basin District to estimate the maximum amount each such owner will have to pay, is set forth in Exhibit 3 attached hereto and incorporated herein by reference (the "Rate and Method of Apportionment"); and

WHEREAS, the City desires to proceed with the actions necessary to consider the establishment of the Brooklyn Basin District; and

WHEREAS, the proposed boundaries of the Brooklyn Basin District are shown on the boundary map entitled "Proposed Boundaries of Community Facilities District No. 2017-1 (Brooklyn Basin Public Services)" (the "Boundary Map") attached hereto as Exhibit 4 and incorporated herein by this reference; and

WHEREAS, the Special Tax will be levied on the nonexempt properties within the boundaries of the Brooklyn Basin District and will be subject to the approval of the qualified electors in the Brooklyn Basin District at a mail ballot election; and

WHEREAS, the landowners within CFD No. 2017-1, representing 100% of the qualified electors within CFD No. 2017-1 subject to the Special Tax, have each filed with the City Clerk a Waiver and Consent with Respect to Conduct of Public Hearings and Mail Ballot Election for Landowner Election for a Community Facilities District ("Waiver and Consent"), in substantially the form attached hereto as Exhibit 5 and hereby incorporated by reference, by which, among other things, the time limits and related requirements with respect to the formation of CFD No. 2017-1 and the preparation and distribution of election materials are waived; and

WHEREAS, the developer, Zarsion-OHP 1, LLC (the "Developer") has entered into a Fiscal Agreement with the City ("Fiscal Agreement") wherein the Developer agrees to pay any shortfall if the Special Tax revenues are insufficient to pay for the costs of the Services and also provides that Developer will be reimbursed for any overpayments subject to any amounts that are to be deposited into the Reserve Fund (as that term is defined under the Fiscal Agreement); and

WHEREAS, the Special Tax will be subject to annual audit; and

WHEREAS, pursuant to Section 53321 of the Act, the City Council wishes to declare its intention to form a community facilities district based on the Agenda Report submitted to and reviewed by the Rules & Legislation Committee of the City Council on May 4, 2017, and to establish a date, time and place for a public hearing on the formation of the Brooklyn Basin District; and

WHEREAS, on January 20, 2009, the City Council approved Resolution No. 81769 C.M.S. rescinding certification of the Oak to Ninth Project Environmental Impact Report, approving revisions to the analysis in the EIR, recertifying the EIR as revised, and readopting the CEQA findings and Statement of Overriding Considerations and Mitigation Monitoring and Reporting Program as revised; and

WHEREAS, in accordance with CEQA Guidelines sections 15162 and 15163, the City hereby finds that, based on substantial evidence in the record, the City finds that none of the circumstances necessitating preparation of a subsequent or supplemental EIR are present and each as a separate and independent basis, this action is otherwise exempt from CEQA review under CEQA Guidelines section 15183 (projects consistent with a community plan, general plan or zoning), 15301 (existing facilities), and 15308 (actions by regulatory agencies for the protection of the environment); now, therefore be it

**RESOLVED:** That the City Council hereby finds and determines that the foregoing recitals are true and correct; and be it

FURTHER RESOLVED: That the City Council hereby finds and determines that the proposed formation of CFD No. 2017-1 is in compliance with the Restated Goals and Policies; and be it

FURTHER RESOLVED: That the City Council hereby finds and determines that the proposed Services are in addition to those currently provided by the City and will be of benefit to the City; and be it

**FURTHER RESOLVED:** That the City Council hereby approves the Fiscal Agreement, attached hereto as Exhibit 6, and acknowledges receipt of the Estoppel Certificate, attached hereto as Exhibit 7; and be it

FURTHER RESOLVED: That the City Council hereby approves the Boundary Map attached hereto as Exhibit 4 and adopts the boundaries shown thereon as describing the extent of the territory to be included in the proposed community facilities district to be known as the "City of Oakland Community Facilities District No. 2017-1 (Brooklyn Basin Public Services)," and

finds that the Boundary Map is in the form and contains the matters prescribed by applicable law; and be it

FURTHER RESOLVED: That the City Clerk is hereby directed to certify the adoption of this resolution on the face of the Boundary map and to file a copy with the County Recorder in the book of maps of assessment and community facilities districts no later than fifteen (15) days after the adoption of this resolution; and be it

FURTHER RESOLVED: That the City Council hereby adopts the levy of the Special Tax and the Rate and Method of Apportionment set forth in Exhibit 3 and, upon recordation of a notice of special tax lien pursuant to Section 3114.5 of the Streets and Highways Code, a continuing lien to secure each levy of the Special Tax shall attach to all nonexempt real property within CFD No. 2017-1; that pursuant to Section 53340 of the Act, the Special Tax will be collected in the same manner as ordinary ad valorem property taxes, or by any other method or time that the City determines to be in its best interests, including, but not limited to, direct billing of the parcel owners and supplemental billing; and be it

FURTHER RESOLVED: That the levy of the Special Tax shall be subject to the approval of the qualified electors of the CFD No. 2017-1 at a special election, that the proposed voting procedure shall be by mailed or hand-delivered ballot among the landowners in the proposed CFD No. 2017-1, with each owner having one vote for each gross acre or portion of an acre of land such owner owns in CFD No. 2017-1 not exempt from the Special Tax; and be it

FURTHER RESOLVED: That except as may otherwise be provided by law or the Rate and Method of Apportionment of the Special Tax for CFD No. 2017-1, all lands owned by any public entity, including the United States, the State of California, the City and/or any departments or political subdivisions of any thereof, shall be omitted from the levy of the Special Tax made to cover the costs and expenses of the Services and any expenses of CFD No. 2017-1; and be it

**FURTHER RESOLVED**: Except where funds are otherwise available, the City shall levy the Special Tax secured by recordation of a continuing lien against all nonexempt real property within CFD No. 2017-1; and be it

FURTHER RESOLVED: That no bonds are authorized to be issued by these proceedings, and be it

**FURTHER RESOLVED:** That the City Administrator or its designee, as the officer who is or will be responsible for providing one or more of the proposed types of Services to be financed by the Brooklyn Basin District, in conjunction with a qualified consultant, is hereby ordered to prepare the report required by Section 53321.5 of the Act, and it will be considered as part of the public hearing on the formation of CFD No. 2017-1; and be it

FURTHER RESOLVED: That the City Administrator or its designee will create a separate fund for the Brooklyn Basin District and is authorized to reimburse Developer for overpayments as described in the Fiscal Agreement from moneys other than amounts set aside in the Reserve Fund; and be it

FURTHER RESOLVED: That the City Council hereby approves the form of the Waiver and Consent and finds that the rights, procedures and time periods therein waived are solely for the protection of the voters, may be waived under Section 53326(a) of the Act, and that the Waiver and Consent constitutes a full and knowing waiver, by any voter who has executed the form, of those rights, procedures and time periods. Pursuant to the Waiver and Consent, the City Council hereby sets a public hearing to be held on November 7, 2017, at 7:00 p.m., or as soon thereafter so the item may be heard, in the Council Chambers, One Frank Ogawa Plaza, Oakland, California as the time and place for the public hearing on the formation of CFD No. 2017-1; and be it

FURTHER RESOLVED: That the City Council, as legislative body for CFD No. 2017-1 will conduct a public hearing on the establishment of CFD No. 2017-1 and shall consider and finally determine whether the public interest, convenience and necessity require the formation of CFD No. 2017-1 and the levy of the Special Tax; that at the hearing, testimony concerning CFD No. 2017-1, the extent of CFD No. 2017-1 and the furnishing of the particular types of public services will be heard and protests will be considered from registered voters residing within CFD No. 2017-1 and persons owning real property within CFD No. 2017-1; that written protests by a majority of the registered voters (if at least six such voters protest), or by the owners of a majority of the land which would be subject to the Special Tax within the proposed CFD No. 2017-1, received by the City Clerk will be made available by the City Clerk at or before the time fixed for the hearing, and that if such protests are directed against certain elements of the proposed Services or proposed Special Tax, and if such protests constitute a majority protest, only those elements shall be deleted from the proceedings; and be it

FURTHER RESOLVED: The City Council independently finds and determines that CFD 2017-1 is subject to the Oak to Ninth Avenue Project Environmental Impact Report and, because CFD 2017-1 is not a substantive change to the approved project, that no further environmental review is required. None of the circumstances that require a supplemental or subsequent EIR pursuant to CEQA Guidelines Sections 15162 or 15163 have occurred, and the Environmental Review Officer is directed to file, or cause to be filed, a Notice of Determination/Exemption with the appropriate agencies; and be it

FURTHER RESOLVED: The City Council independently finds and determines each as a separate and independent basis that CFD No. 2017-1 is exempt from CEQA pursuant to CEQA Section 15183 (Projects Consistent with a Community Plan, General Plan, or Zoning), Section 15301 (Existing Facilities), and Section 15308 (Actions by Regulatory Agencies for Protection of the Environment); and be it


FURTHER RESOLVED: The City Clerk is hereby directed to cause notice of the public hearing to be given by publication one time in a newspaper published in the area of the Brooklyn Basin District. The publication shall be completed at least 7 days before the date of the public hearing specified above. The notice of the public hearing shall be substantially in the form specified in Section 53322 of the Act, with the notice summarizing the provisions hereby specifically approved; and be it

## FURTHER RESOLVED: That this Resolution shall take effect upon its adoption.

IN COUNCIL, OAKLAND, CALIFORNIA,, 2017
PASSED BY THE FOLLOWING VOTE:
AYES - BROOKS, CAMPBELL-WASHINGTON, GALLO, GIBSON MCELHANEY, GUILLÉN, KALB, KAPLAN AND PRESIDENT REID
ABSENT -
ABSTENTION () ATTEST:
LaTonda Simmons City Clerk and Clerk of the Council of the City of Oakland, California

## FILED OFFICE OF THE OIT I OLDANG OAKLAND

2017 SEP 21 PM 12: 10



#### OAKLAND CITY COUNCIL

_				
D	raii	UTION	NIC)	C.M.S.
17	$\mathbf{O}$	O $I$ $I$ $O$ $I$ $A$	110.	U.141.U.

A RESOLUTION OF INTENTION OF THE CITY OF OAKLAND TO: ESTABLISH CITY OF OAKLAND COMMUNITY FACILITIES DISTRICT NO. 2017-1 (BROOKLYN BASIN PUBLIC SERVICES); SCHEDULE A PUBLIC HEARING; LEVY A SPECIAL TAX TO FINANCE THE MAINTENANCE OF CERTAIN PUBLIC IMPROVEMENTS: AND APPROVE A PROPOSED BOUNDARY MAP FOR COMMUNITY FACILITIES DISTRICT NO. 2017-1 PURSUANT TO THE MELLO-ROOS COMMUNITY FACILITIES ACT OF 1982; AND FIND **COMPLIANCE** WITH THE **CALIFORNIA** ENVIRONMENTAL QUALITY ACT (CEQA), EACH AS A SEPARATE AND INDEPENDENT BASIS, CALIFORNIA ENVIRONMENTAL QUALITY ACT (CEQA) GUIDELINE SECTIONS 15162 SUBSEQUENT ENVIRONMENTAL IMPACT REPORTS (EIRS) AND NEGATIVE DECLARATIONS, 15183 PROJECTS CONSISTENT WITH A COMMUNITY PLAN, GENERAL PLAN, OR ZONING, 15301 EXISTING FACILITIES; AND SECTION 15308 ACTIONS BY REGULATORY AGENCIES FOR PROTECTION OF THE ENVIRONMENT

WHEREAS, on January 20, 2009, the City of Oakland City Council ("City Council") adopted Resolution No. 81769 C.M.S., resolving all appeals and approving Vesting Tentative Tract Maps 7621 ("VTTMs") within the <u>D-OTN Oak to Ninth Zoning-District</u>; where the VTPTMs showed the creation of three small parks and other public improvements and services as part of the development project; and whereby Conditions of Approval 38 and 39 require the project sponsor, as defined in Resolution No. 79981 C.M.S., to enter into an agreement with the City to secure the long-term maintenance of said parks and other public improvements if the latter is offered for dedication to and accepted by the City as set forth in <u>Attachment A</u> to this resolution; and

WHEREAS, the City of Oakland (the "City") desires to establish a community facilities district to provide funds to maintain certain necessary public improvements to be constructed to meet increased demands to be placed on the City as a result of development within the Brooklyn Basin District (as defined below); and

WHEREAS, in order to finance the cost of such maintenance (the "Services," as set forth on Exhibit 2), the City proposes to establish a community facilities district in accordance with the Mello-Roos Community Facilities Act of 1982, as amended (Government Code Section 53311 et seq.) (the "Act"); and

WHEREAS, pursuant to the Act, on July 2, 2013, the City has heretofore adopted local goals establishing policies and appraisal standards for the formation and use of community facilities districts, which were subsequently amended and restated by the Amended and Restated Local Goals and Policies and Appraisal Standards for Community Facilities Districts, and as adopted by the City Council (Resolution No. 85664 C.M.S.) -on June 17, 2015 (the "Restated Goals and Policies"), with a copy of the Restated Goals and Policies attached hereto as Exhibit 1 and incorporated herein by reference; and

WHEREAS, the proposed community facilities district shall be known as the "City of Oakland Community Facilities District No. 2017-1 (Brooklyn Basin Public Services)" ("CFD No. 2017-1" or the "Brooklyn Basin District"); and

WHEREAS, the Services, including incidental expenses that are proposed to be financed by the Brooklyn Basin District are set forth on Exhibit 2 attached hereto and incorporated herein by reference; and

WHEREAS, except where funds are otherwise available, the City shall levy an annual special tax sufficient to pay for the Services, secured by recordation of a continuing lien against all nonexempt real property within CFD No. 2017-1 ("Special Tax"); and

WHEREAS, the proposed rate and method of apportionment of the Special Tax to be levied among parcels of non-exempt real property within the Brooklyn Basin District, in sufficient detail to allow each parcel owner within the proposed Brooklyn Basin District to estimate the maximum amount each such owner will have to pay, is set forth in Exhibit 3 attached hereto and incorporated herein by reference (the "Rate and Method of Apportionment"); and

WHEREAS, the City desires to proceed with the actions necessary to consider the establishment of the Brooklyn Basin District; and

WHEREAS, the proposed boundaries of the Brooklyn Basin District are shown on the boundary map entitled "Proposed Boundaries of Community Facilities District No. 2017-1 (Brooklyn Basin Public Services)" (the "Boundary Map") attached hereto as Exhibit 4 and incorporated herein by this reference; and

WHEREAS, the Special Tax will be levied on the nonexempt properties within the boundaries of the Brooklyn Basin District and will be subject to the approval of the qualified electors in the Brooklyn Basin District at a mail ballot election; and

WHEREAS, the landowners within CFD No. 2017-1, representing 100% of the qualified electors within CFD No. 2017-1 subject to the Special Tax, have each filed with the City Clerk a Waiver and Consent with Respect to Conduct of Public Hearings and Mail Ballot Election for Landowner Election for a Community Facilities District ("Waiver and Consent"), in substantially the form of which is attached hereto as Exhibit 5 and hereby incorporated by reference, by which, among other things, the time limits and related requirements with respect to the formation of CFD No. 2017-1 and the preparation and distribution of election materials are waived; and

WHEREAS, the developer, Zarsion-OHP 1, LLC (the "Developer") has entered into a Fiscal Agreement with the City ("Fiscal Agreement") wherein the Developer agrees to pay any shortfall if the Special Tax revenues are insufficient to pay for the costs of the Services and also provides that Developer will be reimbursed for any overpayments subject to any amounts that are to be deposited into the Reserve Fund (as that term is defined under the Fiscal Agreement); and

WHEREAS, the Special Tax will be subject to annual audit; and

WHEREAS, pursuant to Section 53321 of the Act, the City Council wishes to declare its intention to form a community facilities district based on the Agenda Report submitted to and reviewed by the Rules & Legislation Committee of the City Council on May 4, 2017, and to establish a date, time and place for a public hearing on the formation of the Brooklyn Basin District; and

WHEREAS, on January 20, 2009, the City Council approved Resolution No. 81769 C.M.S. rescinding certification of the Oak to Ninth Project Environmental Impact Report, approving revisions to the analysis in the EIR, recertifying the EIR as revised, and readopting the CEQA findings and Statement of Overriding Considerations and Mitigation Monitoring and Reporting Program as revised; and

WHEREAS, in accordance with CEQA Guidelines sections 15162 and 15163, the City hereby finds that, based on substantial evidence in the record, the City finds that none of the circumstances necessitating preparation of a subsequent or supplemental EIR are present and each as a separate and independent basis, this action is otherwise exempt from CEQA review under CEQA Guidelines section 15183 (projects consistent with a community plan, general plan or zoning), 15301 (existing facilities), and 15308 (actions by regulatory agencies for the protection of the environment); now, therefore be it

**RESOLVED:** That the City Council hereby finds and determines that the foregoing recitals are true and correct; and be it

FURTHER RESOLVED: That the City Council hereby finds and determines that the proposed formation of CFD No. 2017-1 is in compliance with the <u>Restated</u> Goals and Policies; and be it

FURTHER RESOLVED: That the City Council hereby finds and determines that the proposed Services are in addition to those currently provided by the City and will be of benefit to the City; and be it

**FURTHER RESOLVED:** That the City Council hereby approves the Fiscal Agreement, attached hereto as <u>Exhibit 6</u>, and acknowledges receipt of the Estoppel Certificate, attached hereto as <u>Exhibit 7</u>; and be it

FURTHER RESOLVED: That the City Council hereby approves the Boundary Map attached hereto as Exhibit 4 and adopts the boundaries shown thereon as describing the extent of the territory to be included in the proposed community facilities district to be known as the "City of Oakland Community Facilities District No. 2017-1 (Brooklyn Basin Public Services)," and

finds that the Boundary Map is in the form and contains the matters prescribed by applicable law; and be it

FURTHER RESOLVED: That the City Clerk is hereby directed to certify the adoption of this resolution on the face of the Boundary map and to file a copy with the County Recorder in the book of maps of assessment and community facilities districts no later than fifteen (15) days after the adoption of this resolution; and be it

FURTHER RESOLVED: That the City Council hereby adopts the levy of the Special Tax and the Rate and Method of Apportionment set forth in Exhibit 3 and, upon recordation of a notice of special tax lien pursuant to Section 3114.5 of the Streets and Highways Code, a continuing lien to secure each levy of the Special Tax shall attach to all nonexempt real property within CFD No. 2017-1; that pursuant to Section 53340 of the Act, the Special Tax will be collected in the same manner as ordinary ad valorem property taxes, or by any other method or time that the City determines to be in its best interests, including, but not limited to, direct billing of the parcel owners and supplemental billing; and be it

FURTHER RESOLVED: That the levy of the Special Tax shall be subject to the approval of the qualified electors of the CFD No. 2017-1 at a special election, that the proposed voting procedure shall be by mailed or hand-delivered ballot among the landowners in the proposed CFD No. 2017-1, with each owner having one vote for each gross acre or portion of an acre of land such owner owns in CFD No. 2017-1 not exempt from the Special Tax; and be it

FURTHER RESOLVED: That except as may otherwise be provided by law or the Rate and Method of Apportionment of the Special Tax for CFD No. 2017-1, all lands owned by any public entity, including the United States, the State of California, the City and/or any departments or political subdivisions of any thereof, shall be omitted from the levy of the Special Tax made to cover the costs and expenses of the Services and any expenses of CFD No. 2017-1; and be it

**FURTHER RESOLVED**: Except where funds are otherwise available, the City shall levy the Special Tax secured by recordation of a continuing lien against all nonexempt real property within CFD No. 2017-1; and be it

FURTHER RESOLVED: That no bonds are authorized to be issued by these proceedings, and be it

FURTHER RESOLVED: That the City Administrator or its designee, as the officer who is or will be responsible for providing one or more of the proposed types of Services to be financed by the Brooklyn Basin District, in conjunction with a qualified consultant, is hereby ordered to prepare the report required by Section 53321.5 of the Act, and it will be considered as part of the public hearing on the formation of CFD No. 2017-1; and be it

FURTHER RESOLVED: That the City Administrator or its designee will create a separate fund for the Brooklyn Basin District and is authorized to reimburse Developer for overpayments as described in the Fiscal Agreement from moneys other than amounts set aside in the Reserve Fund; and be it

FURTHER RESOLVED: That the City Council hereby approves the form of the Waiver and Consent and finds that the rights, procedures and time periods therein waived are solely for the protection of the voters, may be waived under Section 53326(a) of the Act, and that the Waiver and Consent constitutes a full and knowing waiver, by any voter who has executed the form, of those rights, procedures and time periods. Pursuant to the Waiver and Consent, the City Council hereby sets a public hearing to be held on July 18November 7, 2017, at 7:00 p.m., or as soon thereafter so the item may be heard, in the Council Chambers, One Frank Ogawa Plaza, Oakland, California as the time and place for the public hearing on the formation of CFD No. 2017-1; and be it

FURTHER RESOLVED: That the City Council, as legislative body for CFD No. 2017-1 will conduct a public hearing on the establishment of CFD No. 2017-1 and shall consider and finally determine whether the public interest, convenience and necessity require the formation of CFD No. 2017-1 and the levy of the Special Tax; that at the hearing, testimony concerning CFD No. 2017-1, the extent of CFD No. 2017-1 and the furnishing of the particular types of public services will be heard and protests will be considered from registered voters residing within CFD No. 2017-1 and persons owning real property within CFD No. 2017-1; that written protests by a majority of the registered voters (if at least six such voters protest), or by the owners of a majority of the land which would be subject to the Special Tax within the proposed CFD No. 2017-1, received by the City Clerk will be made available by the City Clerk at or before the time fixed for the hearing, and that if such protests are directed against certain elements of the proposed Services or proposed Special Tax, and if such protests constitute a majority protest, only those elements shall be deleted from the proceedings; and be it

FURTHER RESOLVED: The City Council independently finds and determines that the-CFD 2017-1 is subject to the Oak to Ninth Avenue Project Environmental Impact Report and, because CFD 2017-1 is not a substantive change to the approved project, that no further environmental review is required. None of the circumstances that require a supplemental or subsequent EIR pursuant to CEQA Guidelines Sections 15162 or 15163 have occurred, and the Environmental Review Officer is directed to file, or cause to be filed, a Notice of Determination/Exemption with the appropriate agencies; and be it

FURTHER RESOLVED: The City Council independently finds and determines each as a separate and independent basis that CFD No. 2017-1 is exempt from CEQA pursuant to CEQA Section 15183 (Projects Consistent with a Community Plan, General Plan, or Zoning), Section 15301 (Existing Facilities), and Section 15308 (Actions by Regulatory Agencies for Protection of the Environment); and be it

FURTHER RESOLVED: The City Clerk is hereby directed to cause notice of the public hearing to be given by publication one time in a newspaper published in the area of the Brooklyn Basin District. The publication shall be completed at least 7 days before the date of the public hearing specified above. The notice of the public hearing shall be substantially in the form specified in Section 53322 of the Act, with the notice summarizing the provisions hereby specifically approved; and be it

## FURTHER RESOLVED: That this Resolution shall take effect upon its adoption.

IN COU	NCIL, OAKL	AND, CALIFORNI	Α,		, 2017	
PASSED	BY THE FO	OLLOWING VOT	E:			
AYES -		CAMPBELL-WAS KALB, KAPLAN A	-	•	GIBSON	MCELHANEY,
NOES -					,	
ABSENT	r -			·		
ABSTEN	ITION -			•		
					·	
			ATTEST:			
				City Cle		k of the City of Oakland,

## Attachment A

Resolution No. 79981 C.M.S.

SOUP TOUR BHID: 13



# OAKLAND CITY COUNCIL RESOLUTION NO. 79981 C. M. S.

RESOLUTION DENYING THE APPEAL FILED BY ARTHUR D. LEVY AND SUSTAINING THE MARCH 15, 2006 PLANNING COMMISSION ACTIONS IN CONNECTION WITH THE APPROVALS, AND CERTIFICATION OF THE ENVIRONMENTAL IMPACT REPORT, FOR THE OAK TO NINTH AVENUE MIXED USE DEVELOPMENT PROJECT

WHEREAS, on May 28, 2004, in accordance with the California Environmental Quality Act ("CEQA"), City staff issued a Notice of Preparation stating the City's intent to prepare an Environmental Impact Report ("EIR") for the Oak to Ninth Avenue Mixed Use Development Project ("Project"); and

WHEREAS, as part of the proposed Project, the applicant requested approval of amendments to the Estuary Policy Plan, amendments to the City's Zoning Code to rezone the Project site and adopt the Planned Waterfront Zoning District (PWD-4), amendments to the Central City East Redevelopment Plan and the Central District Urban Renewal Plan, a Development Agreement, a Vesting Tentative Tract Map, a Preliminary Development Plan, a Tree Removal Permit, and a Conditional Use Permit for activities in the Open Space-Region Serving Park zone; and

WHEREAS, on September 1, 2005, the Draft EIR for the Project, SCH #2004062013, was released by the City for a 54-day public review and comment period, and on September 28, 2005, October 12, 2005, and October 17, 2005, respectively, the Planning Commission, the Parks and Recreation Advisory Commission, and the Landmarks Preservation Advisory Board held public hearings to provide the public with additional opportunities to comment on the DEIR; and

WHEREAS, on December 3, 2005, the Planning Commission conducted a site visit to the Project site; and

WHEREAS, on February 1, 2006, the City released the Final EIR for the Project and on June 9, 2006 the City published an addendum to the Final EIR; and

WHEREAS, on February 8, 2006, the Parks and Recreation Advisory Commission, and, on January 9, 2006 and February 27, 2006, the Landmarks Preservation Advisory Board, held public hearings on the Project, and

WHEREAS, on December 14, 2005 and January 25, 2006, the Design Review Committee of the Planning Commission held public hearings on the Project; and

WHEREAS, on January 25, 2006, the Planning Commission held a public hearing to discuss the major environmental and policy issues pertaining to the Project; and

WHEREAS, on March 15, 2006, the Planning Commission held a public hearing on the Project and certified the EIR, adopted CEQA Findings and a Statement of Overriding Considerations, adopted a Mitigation Monitoring and Reporting Program, adopted General Findings, recommended adoption of General Plan Amendments, recommended adoption of amendments to two Redevelopment Plans, recommended adoption of an ordinance rezoning the Project site from M-40 and S-2/S-4 to Planned Waterfront Zoning District-4, Open Space-Region Serving Park, and S-2/S-4, recommended adoption of an ordinance adopting the Planned Waterfront District-4 zoning district, recommended adoption of a Development Agreement ordinance, approved a Preliminary Development Plan, approved Design Guidelines, approved a Vesting Tentative Subdivision Map, and adopted Conditions of Approval; and

WHEREAS, an appeal of the Planning Commission actions was filed on March 24, 2006 by Arthur D. Levy on behalf of Oakland Heritage Alliance, Rajiv Bhatia, John Sutter, East Bay Bicycle Coalition, League of Women Voters of Oakland, Waterfront Action, Coalition of Advocates for Lake Merritt, and Sierra Club Northern Alameda County Regional Group; and

WHEREAS, on March 28, 2006 the City Council and the Oakland Redevelopment Agency held a public Informational Workshop on the Project and the Project approvals; and

WHEREAS, the City Council and Oakland Redevelopment Agency held a public hearing on June 20, 2006, which was noticed in accordance with legal requirements; and

WHEREAS, the appellants and all other interested parties were given the opportunity to participate in the public hearing through oral testimony and the submittal of written comments; and

WHEREAS, on June 20, 2006, the City Council fully reviewed, considered, and evaluated the Project EIR, all of the staff reports prepared for the Project including the attachments to the staff reports, public testimony, and all other documents and evidence in the public record on the Project and the appeal;

NOW, THEREFORE, BE IT RESOLVED that the appellants have not shown, based on evidence in the record, that the Planning Commission's decisions were made in error, that there was as abuse of discretion by the Planning Commission, that the Planning Commission's decision was otherwise improper, or that the City's notices, agendas, and appeal procedures were unlawful in any manner. This determination is based, in part, on the EIR, the staff reports and attachments prepared for the Planning Commission hearings on the Project and the staff report and attachments prepared for the City Council on the Project and this appeal, each of which is incorporated herein by reference. Accordingly, the appeal is denied and the Planning Commission's March 15, 2006 actions are upheld as modified by the City Council; and be it

FURTHER RESOLVED that the City Council affirms and adopts the CEQA Findings attached to this Resolution as Exhibit A, the Mitigation, Monitoring and Reporting Program attached as Exhibit B, the Conditions of Approval attached as Exhibit C, and the General Findings attached as Exhibit D, each of which is incorporated herein by reference; and be it

FURTHER RESOLVED that City staff is directed to undertake the clerical task of amending Exhibits A, B, C, and D, if necessary to conform to this Resolution.

IN COUNCIL, OAKLAND, CALIFORNIA, June 20, 2006

PASSED BY THE FOLLOWING VOTE:

JUN 2 0 2006

AYES-HIGHER, BRUNNER, CHANG, KERNIGHAN, NADEL,

REID, WALL, AND PRESIDENT DE LA FUENTE

ABSENT-0

Brooks And Quan ABSTENTION-2

City Clerk and Clerk of the Council of the City of Oakland, California

## Exhibit 1

## **Restated Goals and Policies**

## Exhibit 1

#### Resolution No. 85664 C.M.S.

(adopting the Amended and-Restated Local-Goals and Policies-and Appraisal Standards
for Community Facilities Districts City of Oakland)

#### **EXHIBIT 1**

# AMENDED AND RESTATED LOCAL GOALS AND POLICIES AND APPRAISAL STANDARDS FOR COMMUNITY FACILITIES DISTRICTS CITY OF OAKLAND

The City of Oakland ("City") hereby sets forth the following local goals and policies and appraisal standards ("Local Goals and Policies") in compliance with Section 53312.7 of the Mello-Roos Community Facilities Act of 1982 (Government Code Section 53311 et seq.) ("Act").

#### **General Policy**

The Local Goals and Policies delineated below have been prepared to provide guidelines for the City Council for the use of Community Facilities Districts ("CFD"). Proceedings to establish a CFD may be initiated by a petition of one or more property owners or by the City through a resolution adopted by the City Council.

The City shall consider the use of CFDs for (1) acquiring, constructing or providing financing for all or a prescribed portion of the cost and expense of public capital improvements ("Public Improvements") to be owned by the City or by such other public agencies or regulated public utility companies that serve a public purpose for the City and its inhabitants, (2) financing all or a prescribed portion of the estimated administrative cost and expense of maintaining and operating such Public Improvements, and (3) providing services permitted by the Act.

#### **Priorities**

The City hereby establishes the following priority for the implementation of CFDs:

- 1. Public Improvements which provide a community-wide benefit to all inhabitants of the City;
- 2 Public Improvements needed to serve a community plan or specific plan area that is currently deficient in off-site infrastructure needed to develop the area as planned:
- 3. Other Public Improvements for which there is a clearly demonstrated public benefit but which benefit is likely to be greater to specific sub-areas of the City rather than *community-wide*;
- 4. The administrative cost and expense of maintaining and operating any of the foregoing Public Improvements; and
- 5. Other improvements as permitted under the Act;

6. The cost of services permitted to be paid with special taxes under Section 53313 of the Act. To the extent required by the Act, the CFD may finance only services that supplement and are in addition to those provided in the territory of the CFD before creation of the CFD. Such additional services may not supplant services already available within the territory of the CFD when the CFD was created.

The funding of public facilities to be owned and operated by public agencies other than the City shall be considered on a case-by-case basis. If the proposed financing is consistent with a public facilities financing plan approved by the City or the proposed facilities are otherwise consistent with approved land use plans for the property, the City may consider entering into a joint community facilities agreement or joint powers authority agreement to finance these facilities. A joint agreement with the public agency that will own and operate any such facility must be entered at the time or times required by the Act.

A CFD may also be formed for the purpose of refinancing any fixed special assessment or other governmental lien on property, to the extent permitted under the Act.

#### **Required Credit Quality**

The Council adopts the requirements of Section 53345.8 of the Act (a copy of which is set forth in <u>Exhibit 1</u>, attached hereto) as sufficient minimum standards for the credit quality of any bonds issued pursuant to the Act.

#### **Disclosure to Property Purchasers**

- 1. At a minimum, any disclosures mandated by applicable state law shall apply to each CFD to inform prospective purchasers of property within the CFD of the existence of the special tax lien and their obligations with respect to the special taxes and the CFD. On a case-by-case basis, additional requirements may be mandated by the City for particular kinds of financings. The City may prescribe specific forms to be used to disclose the existence and extent of obligations imposed by CFD.
- 2. The City shall provide a notice of special taxes to sellers of property (other than developers), which will enable them to comply with their notice requirements under Section 1102.6 of the Civil Code. This notice shall be provided by the City after receipt of a written request for the notice from said seller. A reasonable fee may be charged for providing the notice, not to exceed any maximum fee specified in the Act.

#### Requirement for Special Tax Formulas

The proposed amount and apportionment of the special tax for each community facilities district ("CFD") shall comply with the following criteria:

1. The special tax formula shall be structured to produce sufficient annual special tax revenue to pay:

- (a) costs of Public Improvements designated for funding with the CFD special tax;
- (b) at a minimum, an amount equal to 110% gross annual debt service on special tax bonds which have been issued to finance the cost of Public Improvements, if any;
- (c) amounts needed to replenish any reserve funds for bonds issued to finance the cost of Public Improvements, if any;
- (d) amounts equal to the differences between expected earnings on any escrow fund and the interest payments due on related bonds of a CFD;
- (e) annual administrative expenses of the CFD, including, but not limited to, the issue and administration of special tax bonds, if any; and
- (f) funds reasonably required for future debt service on CFD bonds;
- (g) the cost of services designated for funding with the CFD special tax;
- (h) the costs of remarketing, credit enhancement and liquidity facility fees:
- (i) the cost of acquisition, construction, furnishing or equipping of authorized facilities;
- (i) lease payments for existing or future facilities;
- (k) costs associated with the release of funds from an escrow account;
- (I) the costs of services; and
- (m) any other costs or payments permitted by law.
- The CFD may levy sufficient special taxes to protect against unforeseen contingencies, including but not limited to, projected delinquencies in the payment of the special tax.
- 3. The rate and method of apportionment may provide for an annual increase in the maximum special tax for residential properties and shall provide for prepayment and discharge of that portion of the special tax obligation on any residential properties pertaining to debt service on special tax bonds, if any.
- 4. The total projected annual special tax revenues, less estimated annual administrative expenses and services and pay-as-you-go program costs shall be at minimum equal to the projected annual gross debt service on outstanding special tax bonds, if any.

- 5. All property within the CFD not otherwise statutorily exempted or owned (or to be owned) by a public entity and to be benefited shall bear its appropriate share of the special tax liability, as determined in the rate and method of apportionment of special taxes for the CFD.
- 6. The special tax shall be allocated and apportioned on the basis of reasonableness to all categories and classes of property within the CFD, as determined by the Council.
- 7. The total amount of projected *ad valorem* property tax and other direct and overlapping debt for the proposed CFD (including estimated CFD charges, projected benefit assessments, levies for authorized but unissued debt and any other anticipated municipal charges which may be included on a property owner's annual property tax bill), including the proposed maximum special tax, shall not exceed two and one-half percent (2.5%) of the estimated market value for any single family home, condominium or town home. Any deviations from the foregoing must be specifically approved by the Council.

Exemptions from the special tax may be given on a case-by-case basis at the discretion of the City, and may include without limitation parcels that are publicly owned, are held by a property owners' association, are used for a public purpose such as open space or wetlands, are affected by public utility easements making impractical their utilization for other than the purposes set forth in the easements, or that have insufficient value to support bonded indebtedness.

The annual increase, if any, in the maximum special tax for any parcel may not exceed any maximum specified in the Act. The increase in the special tax levied on any parcel as a consequence of delinquency or default by the owner of any other parcel may not exceed any maximum specified in the Act.

Special taxes will be levied only on an entire assessor's parcel, and any allocation of special tax liability of an assessor's parcel to leasehold or possessory interest in the fee ownership of such assessor's parcel shall be the responsibility of the fee owner of such parcel and the City shall have no responsibility therefore and has no interest therein. Failure of an owner of any parcel to pay or cause to be paid any special taxes in full when due, shall subject the entire assessor's parcel to foreclosure in accordance with the Act.

The City may retain a special tax consultant to prepare a report which: (a) recommends a special tax for the proposed CFD, and (b) evaluates the special tax proposed to determine its ability to adequately fund identified public facilities, administrative costs, services and other related expenditures. Such analysis may also address the resulting aggregate tax burden of all proposed special taxes plus existing special taxes, ad valorem taxes and assessments on the properties within the CFD.

#### **Appraisal Standards**

The Appraisal Standards for Land Secured Financings published by the California Debt and Investment Advisory Commission dated May 1994, as revised in July 2004, are adopted as the appraisal standards for the City with the following modifications:

- 1. The independent review appraiser is an option, and not a requirement.
- 2. The comparable sales method may be used whenever there is sufficient data available in the opinion of the appraiser.
- 3. The appraiser should assess value based on the assumption that the Public Improvements to be financed with the proposed special tax bonds are already completed.
- 4. The special tax lien need not be computed as the present value of the future tax payments if there is a pre-payment mechanism or other more appropriate measure.
- 5. Except where necessary to make a meaningful comparable sale comparison, the appraiser should not discount the value of property for the amount of the special tax lien.

#### **Minimum Standards Waivers and Amendments**

The policies set forth herein reflect the minimum standards under which the City will make use of CFDs to fund certain Public Improvements or public services. The City may, in its discretion and to the extent permitted by law, waive any of the policies set forth herein in particular cases.

The goals and policies set forth herein may be amended at any time and from time to time by the City.

#### **EXHIBIT 1**

#### **TEXT OF SECTION 53345.8 OF THE ACT**

**Section 53345.8.** (a) The legislative body may sell bonds pursuant to this chapter only if it determines prior to the award of sale of bonds that the value of the real property that would be subject to the special tax to pay debt service on the bonds will be at least three times the principal amount of the sum of the following:

- (1) The principal amount of the bonds to be sold.
- (2) The principal amount of all other bonds outstanding that are secured by a special tax levied pursuant to this chapter on property within the community facilities district or a special assessment levied on property within the community facilities district. The legislative body shall estimate the principal amount of these other bonds that are secured by property within the district by assuming that the maximum allowable tax or assessment applicable to each parcel of property within the district will be levied until the date of maximum maturity of the bonds. Any determination made pursuant to this subdivision shall be based upon the full cash value as shown on the ad valorem assessment roll or upon an appraisal of the subject property made in a manner consistent with the policies adopted pursuant to paragraph (5) of subdivision (a) of Section 53312.7 by a state certified real estate appraiser, as defined in subdivision (c) of Section 11340 of the Business and Professions Code. The Treasurer may recommend definitions, standards, and assumptions to be used for these appraisals. These definitions, standards, and assumptions are advisory only, and the definitions, standards, and assumptions to be applied to appraisals will be those adopted by the local agency pursuant to paragraph (5) of subdivision (a) of Section 53312.7.
- (b) Notwithstanding the provisions of subdivision (a), if the legislative body selling the bonds finds and determines that the proposed bonds do not present any unusual credit risk due to the availability of credit enhancements, or because a sufficient portion of the principal amount of a bond issue has been deposited in a self-financing and self-liquidating escrow account under conditions such that it cannot be withdrawn until the value of real property subject to special taxes has increased sufficiently so that the requirements of subdivision (a) will be met or for other reasons specified by the legislative body, the provisions of subdivision (a) may be disregarded.
- (c) Notwithstanding the provisions of subdivision (a), if the legislative body selling the bonds finds and determines by a vote of not less than four-fifths of all of its members that the proposed bond issue should proceed for specified public policy reasons, the provisions of subdivision (a) may be disregarded.

A finding and determination by the legislative body pursuant to this subdivision shall be final and conclusive upon all persons in the absence of actual fraud, and neither the legislative body nor the district shall have any liability of any kind whatsoever out of, or in connection with, any finding and determination.

#### Exhibit 2

#### Description of "Services" to be Financed by CFD No. 2017-1

#### **Services**

The services to be funded, in whole or in part, by the City of Oakland Community Facilities District No. 2017-1 (Brooklyn Basin Public Services) ("CFD" or "District") include the full cost of all direct and incidental costs related to providing public services and maintenance, operation, repair, or replacement of certain public infrastructure within the District. More specifically, the services may include, but are not limited to: (i) maintenance, repair, and replacement of parks and landscaping in public areas and in the public right of way along public streets, including, but not limited to, irrigation, tree trimming, mowing, hardscape, sidewalk, and related maintenance of equipment specific to the Brooklyn Basin facilities, and vegetation maintenance and control; (ii) operation and maintenance of street lights, street furniture, and other appurtenances; (iii) storm protection services, including, but not limited to, the operation and maintenance, repair, and replacement of storm drainage systems that are reasonably necessary for the storm water management, treatment and mitigation requirements for the District (storm water management expressly excludes gravity flow conveyance improvements (pipes, catch basins, etc.)); (iv) annual inspection and reporting obligations associated with the parks, open space areas, public rights-of-way and ground water monitoring wells as required by the applicable operations and maintenance plan and (v) any other public services authorized to be funded under Section 53313 of the California Government Code that are also stipulated as maintenance obligations pursuant to the Development Agreement dated as of August 24, 2006, as amended from time to time, relating to the Brooklyn Basin project and recorded against all of the real property covered thereby.

The CFD may fund any of the following related to the services described in the preceding paragraph: (i) obtaining, constructing, furnishing, operating, maintaining, repairing, replacing, and environmental monitoring of equipment, apparatus, or facilities related to providing the services and/or equipment, apparatus, facilities, or fixtures in areas to be maintained; (ii) paying the salaries and benefits, or consultant fees, of personnel necessary or convenient to provide the services; (iii) payment of insurance costs and other related expenses; (iv) the provision of reserves for deposit in a reserve fund to be used for repairs and replacements, particularly including decks and pilings associated with piers and marinas, the funds in which shall be used solely for repairs and replacement; and (v) administrative and incidental expenses, as described below. The services to be financed by the CFD are in addition to those provided in the territory of the CFD before the date of formation of the CFD and will not supplant services already available within that territory when the CFD is created.

#### **Administrative Expenses**

The administrative expenses to be funded by the CFD include the full cost of direct and indirect expenses incurred by the City of Oakland ("City") in carrying out its duties with respect to the CFD including, but not limited to: (i) the levy and collection of the special taxes; (ii) the fees and expenses of attorneys; (iii) any fees of the County of Alameda related to the CFD or the collection of special taxes; (iv) an allocable share of the salaries and benefits of any City staff, or consultant fees, directly related thereto and a proportionate amount of the City's general administrative overhead related thereto; (v) any amounts paid by the City with respect to the CFD or the services authorized to be financed by the CFD; (vi) expenses incurred by the City in undertaking action to foreclose on properties for which the payment of special taxes is delinquent; and (vii) all other costs and expenses of the City in any way related to the CFD.

#### Other

The incidental expenses that may be funded by the CFD include, in addition to the administrative expenses identified above, the payment or reimbursement to the CFD of the full cost of expenses associated with the establishment and ongoing administration of the CFD.

#### Exhibit 2

#### Description of "Services" to be Financed by CFD No. 2017-1

#### Services

The services to be funded, in whole or in part, by the City of Oakland Community Facilities District No. 2017-1 (Brooklyn Basin Public Services) ("CFD" or "District") include the full cost of all direct and incidental costs related to providing public services and maintenance, operation, repair, or replacement of certain public infrastructure within the District. More specifically, the services may include, but are not be-limited to: (i) maintenance, repair, and replacement of parks and landscaping in public areas and in the public -right of way along public streets, including, but not limited to, irrigation, tree trimming, mowing, hardscape, sidewalk, and related maintenance of equipment specific to the Brooklyn Basin facilities, and vegetation maintenance and control; (ii) operation and maintenance of street lights, street furniture, and other appurtenances; (iii) storm protection services, including, but not limited to, the operation and maintenance, repair, and replacement of storm drainage systems that are reasonably necessary for the storm water management, treatment and mitigation requirements for the District (storm water management expressly excludes gravity flow conveyance improvements (pipes, catch basins, etc.)); (iv) annual inspection and reporting obligations associated with the parks, open space areas, public rights-of-way and ground water monitoring wells as required by the applicable operations and maintenance plan and (v) any other public services authorized to be funded under Section 53313 of the California Government Code that are also stipulated as maintenance obligations pursuant to the Development Agreement dated as of August 24, 2006, as amended from time to time, relating to the Brooklyn Basin project and recorded against all of the real property covered thereby.

The CFD may fund any of the following related to the services described in the preceding paragraph: (i) obtaining, constructing, furnishing, operating, maintaining, repairing, replacing, and environmental monitoring of equipment, apparatus, or facilities related to providing the services and/or equipment, apparatus, facilities, or fixtures in areas to be maintained; (ii) paying the salaries and benefits, or consultant fees, of personnel necessary or convenient to provide the services; (iii) payment of insurance costs and other related expenses; (iv) the provision of reserves for deposit in a reserve fund to be used for repairs and replacements, particularly including decks and pilings associated with piers and marinas, the funds in which shall be used solely for repairs and replacement; and (v) administrative and incidental expenses, as described below. The services to be financed by the CFD are in addition to those provided in the territory of the CFD before the date of formation of the CFD and will not supplant services already available within that territory when the CFD is created.

#### **Administrative Expenses**

The administrative expenses to be funded by the CFD include the full cost of direct and indirect expenses incurred by the City of Oakland ("City") in carrying out its duties with respect to the CFD including, but not limited to: (i) the levy and collection of the special taxes; (ii) the fees and expenses of attorneys; (iii) any fees of the County of Alameda related to the CFD or the collection of special taxes; (iv) an allocable share of the salaries and benefits of any City staff, or consultant fees, directly related thereto and a proportionate amount of the City's general administrative overhead related thereto; (v) any amounts paid by the City with respect to the CFD or the services authorized to be financed by the CFD; (vi) expenses incurred by the City in undertaking action to foreclose on properties for which the payment of special taxes is delinquent; and (vii) all other costs and expenses of the City in any way related to the CFD.

#### **Other**

The incidental expenses that may be funded by the CFD include, in addition to the administrative expenses identified above, the payment or reimbursement to the CFD of the full cost of expenses associated with the establishment and ongoing administration of the CFD.

## Exhibit 3

Rate and Method of Apportionment

#### EXHIBIT 3

# CITY OF OAKLAND COMMUNITY FACILITIES DISTRICT No. 2017-1 (BROOKLYN BASIN PUBLIC SERVICES)

#### RATE AND METHOD OF APPORTIONMENT OF SPECIAL TAX

A Special Tax shall be levied on all Assessor's Parcels in the City of Oakland Community Facilities District No. 2017-1 (Brooklyn Basin Public Services) ("CFD No. 2017-1") and collected each Fiscal Year commencing in Fiscal Year 2017-18, in an amount determined by the City Council of the City of Oakland through the application of the Rate and Method of Apportionment, as described below. All of the real property in CFD No. 2017-1, unless exempted by law or by the provisions hereof, shall be taxed for the purposes, to the extent, and in the manner herein provided.

#### A. **DEFINITIONS**

The terms as may hereinafter be set forth have the following meanings:

"Act" means the Mello-Roos Community Facilities Act of 1982, as amended, being Chapter 2.5, Division 2 of Title 5 of the California Government Code.

"Administrative Expenses" means the following actual or reasonably estimated costs directly related to the administration of CFD No. 2017-1: the costs of computing the Special Taxes and preparing the annual Special Tax collection schedules (whether by the City or CFD No. 2017-1 or both); the costs of collecting the Special Taxes (whether by the County or otherwise); the costs associated with preparing Special Tax disclosure statements and responding to public inquiries regarding the Special Taxes; the costs of the City or CFD No. 2017-1 related to an appeal of the Special Tax; the City's administration fees and third party expenses; the costs of City staff time and reasonable overhead related to CFD No. 2017-1; and amounts estimated or advanced by the City or CFD No. 2017-1 for any other administrative purposes of CFD No. 2017-1, including attorney's fees and other costs related to commencing and pursuing to completion any foreclosure of delinquent Special Taxes.

"Affordable Housing Property" means, for each Fiscal Year, all or a portion of any Assessor's Parcel within the boundaries of CFD No. 2017-1 that is subject to a deed restriction, resale restriction, or regulatory agreement recorded in favor of the City that restricts rent or prices chargeable to lower income households.

"Airspace Parcel" means a parcel with an assigned Assessor's Parcel Number that constitutes vertical space of an underlying land parcel.

- "Assessor's Parcel" means a lot or parcel, including an Airspace Parcel, shown on an Assessor's Parcel Map with an assigned Assessor's Parcel Number.
- "Assessor's Parcel Map" means an official map of the Assessor of the County designating parcels by Assessor's Parcel Number.
- "Assessor's Parcel Number" means, with respect to an Assessor's Parcel, that number assigned to such Assessor's Parcel by the County for purposes of identification.
- "Building Department" means a designee from the Planning and Building Department of the City or any alternate department responsible for building permit issuance, inspections, and final approval. If there is any doubt as to the responsible party, the CFD Administrator shall coordinate with the City to determine the appropriate party to serve as the Building Department for purposes of this Rate and Method of Apportionment.
- "Certificate of Occupancy" or "COO" means a certificate issued by the City or a letter written by the Building Department to the CFD Administrator to confirm that a building or a portion of a building has met all of the building codes and can be occupied for residential and/or non-residential use. "Certificate of Occupancy" may include any temporary certificate of occupancy issued by the City.
- "CFD Administrator" means an official of the City responsible for determining the Special Tax Requirement, providing for the levy and collection of the Special Tax, and performing the other duties provided for herein.
- "CFD No. 2017-1" means City of Oakland Community Facilities District No. 2017-1 (Brooklyn Basin Public Services).
- "City" means the City of Oakland, California.
- "City Council" means the City Council of the City, acting as the legislative body of CFD No. 2017-1.
- "County" means the County of Alameda.
- "CPI" means, for each Fiscal Year, the Consumer Price Index published by the U.S. Bureau of Labor Statistics for All Urban Consumers in the San Francisco Oakland San Jose Area, measured as of the month of December in the calendar year that ends in the previous Fiscal Year. In the event this index ceases to be published, the CPI shall be another index as determined by the CFD Administrator that is reasonably comparable to the Consumer Price Index for the San Francisco Oakland San Jose Area.
- "Developed Property" means, for each Fiscal Year, all Assessor's Parcels of Taxable Property for which a Certificate of Occupancy was issued after January 1, 2017, and on or before June 30 of the previous Fiscal Year.

"Fiscal Year" means the period starting July 1 and ending on the following June 30.

"For Sale Unit" means, for each Fiscal Year, a residential dwelling unit which has been, or is deemed to be, offered for sale as part of an Initial Offering Event.

"Initial Offering Event" will be deemed to have occurred for all Units within a given Offering Building if, in any Fiscal Year, the CFD Administrator has determined that any Units in such Offering Building have been offered to the public for sale or rent for the first time during or following construction of the Offering Building and on or before June 30 of the previous Fiscal Year. An Initial Offering Event shall only occur once for each Offering Building and shall apply uniformly to all Units within each Offering Building, as either a for sale offering or rental offering, regardless of whether every Unit in an Offering Building was actually offered at the time of the Initial Offering Event.

"Interim Unit" means, for each Fiscal Year, a planned or constructed residential dwelling unit which has not been, or has not been deemed to be, offered for sale or rent as part of an Initial Offering Event.

"Land Use Class" means any of the classes listed in Table 1 below.

"Maximum Special Tax" means, with respect to an Assessor's Parcel of Taxable Property, the maximum Special Tax determined in accordance with Section C below that can be levied in any Fiscal Year on such Assessor's Parcel of Taxable Property.

"Non-Residential" means any buildings or portions of buildings that are used for or are expected to be used for a commercial lodging use, commercial retail use, institutional use (e.g., churches, private schools), commercial restaurant use, office use, or industrial use.

"Non-Residential Property" means, for each Fiscal Year, all or a portion of any Assessor's Parcel of Developed Property that is used for or is expected to be used for a Non-Residential use.

"Offering Building" means an exclusive group of Units within a permanent, enclosed structure that is planned for or constructed on an Assessor's Parcel of Taxable Property. An Offering Building shall consist of adjacent Units that are expected to be offered to the public at approximately the same time either exclusively for sale or exclusively for rent. An Offering Building may be physically connected to another structure or Offering Building, but each individual Offering Building will be treated separately for purposes of determining the Special Tax for each Unit within an Offering Building.

"Property Owner Association Property" means, for each Fiscal Year, property within the boundaries of CFD No. 2017-1 that was owned by a property owner association, including any master or sub-association, as of January 1 of the prior Fiscal Year.

"Proportionately" means that the ratio of the actual Special Tax levy to the Maximum Special Tax is equal for all Assessor's Parcels of Taxable Property.

"Public Property" means, for each Fiscal Year, property within the boundaries of CFD No. 2017-1 that is: (a) owned by, irrevocably offered to, or dedicated to the federal government, the State, the County, the City, or any local government or other public agency; or (b) encumbered by an easement for purposes of public right-of-way that makes impractical its use for any purpose other than that set forth in such easement, provided that any property leased by a public agency to a private entity and subject to taxation under Section 53340.1 of the Act shall be taxed and classified according to its use.

"Rate and Method of Apportionment" means this Rate and Method of Apportionment of Special Tax.

"Rental Unit" means, for each Fiscal Year, a residential dwelling unit which has been, or is deemed to be, offered for rent as part of an Initial Offering Event.

"Residential Property" means, for each Fiscal Year, all or a portion of any Assessor's Parcel of Developed Property that is planned for, or constructed as, one or more Units.

"Services" means the services authorized to be financed, in whole or in part, by CFD No. 2017-1, including all direct and incidental costs related to providing public services and maintenance, operation, repair, or replacement of certain public infrastructure within the Brooklyn Basin project area.

"Special Tax" means the special tax authorized by the qualified electors of CFD No. 2017-1 to be levied within the boundaries of CFD No. 2017-1.

"Special Tax Requirement" means the amount necessary in any Fiscal Year to pay the cost of the Services, Administrative Expenses, and an amount equal to Special Tax delinquencies based on the historical delinquency rate for Special Taxes, as determined by the CFD Administrator.

"Square Footage" or "Sq. Ft." means the gross leasable square footage of a Non-Residential Property as reflected on a building permit or Certificate of Occupancy issued by the City, a lease agreement, or other such document.

"State" means the State of California.

"Taxable Property" means, for each Fiscal Year, all Assessor's Parcels within the boundaries of CFD No. 2017-1 which are not exempt from the Special Tax pursuant to law or Section E below.

"Unit" means a For Sale Unit, Interim Unit, or Rental Unit.

#### B. ASSIGNMENT TO LAND USE CATEGORIES

Each Fiscal Year, beginning with Fiscal Year 2017-18, the CFD Administrator shall identify the current Assessor's Parcel Numbers for all Taxable Property and Affordable Housing Property within CFD No. 2017-1. The CFD Administrator shall then identify all Developed Property by working with the Building Department to catalog all COOs issued on Taxable Property on or before June 30 of the prior Fiscal Year. Subsequently, all Developed Property shall be classified as Residential Property or Non-Residential Property. The CFD Administrator shall also determine: (i) the number of Units assigned to each Offering Building, which may include Units that can be classified as Affordable Housing Property; (ii) the current Assessor's Parcel Number associated with each Unit and Non-Residential Property; and (iii) the Square Footage of Non-Residential Property.

On or about July 1 of each Fiscal Year, the CFD Administrator shall determine whether an Initial Offering Event has occurred for any Offering Building, and if so, whether any Units within such Offering Building were offered for rent or for sale. After making these determinations, the CFD Administrator shall further classify each Unit of Residential Property as a For Sale Unit, Interim Unit, or Rental Unit. Once a residential dwelling unit has been classified as a For Sale Unit or a Rental Unit, it may not be reclassified in future Fiscal Years.

The CFD Administrator may make any determination in this Section B by using any reasonable source of information, including: a building permit issued by the City; an Assessor's Parcel Map; ownership information as reflected on the rolls of the County Assessor; a lease agreement; a close of escrow date; or any other relevant information as determined by the CFD Administrator.

#### C. MAXIMUM SPECIAL TAX

The Maximum Special Tax for each Assessor's Parcel classified as Taxable Property shall be determined by reference to Table 1 below.

TABLE 1
MAXIMUM SPECIAL TAX

Land Use Class	Maximum Special Tax Fiscal Year 2017-18
Residential Property:	Tomography With States (1997), Letter 1997, and States (1997), and the states (1997), and t
For Sale Unit	\$1,023 per Unit
Rental Unit	\$902 per Unit
Interim Unit	\$902 per Unit
Non-Residential Property	\$0.90 per Sq. Ft.

Beginning July 1, 2018, and each July 1 thereafter, the Maximum Special Tax shall be subject to an automatic increase at a rate equal to the greater of: (i) the percentage increase from the prior Fiscal Year, if any, in the CPI; or (ii) 4.8% of the amount in effect for the prior Fiscal Year.

In some instances an Assessor's Parcel of Taxable Property may contain more than one Land Use Class. The Maximum Special Tax levied on an Assessor's Parcel shall be the sum of the Maximum Special Tax for all Units of Residential Property and Square Footage of Non-Residential Property located on that Assessor's Parcel.

### D. <u>METHOD OF APPORTIONMENT OF THE SPECIAL TAX</u>

Each Fiscal Year, beginning with Fiscal Year 2017-18, the CFD Administrator shall determine the Special Tax Requirement. The Special Tax shall then be levied Proportionately on each Assessor's Parcel of Taxable Property up to 100% of the applicable Maximum Special Tax for such Assessor's Parcel, or until the Special Tax Requirement is satisfied, whichever is less.

#### E. EXEMPTIONS

Notwithstanding anything in this Rate and Method of Apportionment to the contrary, no Special Tax shall be levied on Public Property or Property Owner Association Property. Additionally, no Special Tax shall be levied on up to 465 Units of Affordable Housing Property. Tax-exempt status will be assigned to Units of Affordable Housing Property in the chronological order in which property becomes Affordable Housing Property. However, should a Unit no longer be classified as Affordable Housing Property, its tax-exempt status will be revoked.

#### F. APPEALS

Any property owner may file a written appeal of the Special Tax with CFD No. 2017-1 claiming that the amount or application of the Special Tax is not correct. The appeal must be filed not later than one calendar year after having paid the Special Tax that is disputed, and the appellant must be current in all payments of Special Taxes. In addition, during the term of the appeal process, all Special Taxes levied must be paid on or before the payment date established when the levy was made.

The appeal must specify the reasons why the appellant claims the Special Tax is in error. The CFD Administrator shall review the appeal, meet with the appellant if the CFD Administrator deems necessary, and advise the appellant of its determination.

If the property owner disagrees with the CFD Administrator's decision relative to the appeal, the owner may then file a written appeal with the City Council, whose subsequent decision shall be final and binding on all interested parties. If the decision of the CFD Administrator or subsequent decision by the City Council requires the Special Tax to be modified or changed in favor of the property owner, then the CFD Administrator shall determine if sufficient Special Tax revenue is available to make a cash refund. If a cash refund cannot be made, then an adjustment shall be made to credit future Special Tax levy(ies).

This procedure shall be exclusive and its exhaustion by any property owner shall be a condition precedent to filing any legal action by such owner.

#### G. MANNER OF COLLECTION

The Special Taxes shall be collected in the same manner and at the same time as ordinary ad valorem property taxes; provided, however, that the Special Taxes may be collected in such other manner as the City Council shall determine, including direct billing of affected property owners.

#### H. TERM OF SPECIAL TAX

The Special Tax shall continue to be levied indefinitely on an annual basis on all Taxable Property in CFD No. 2017-1.

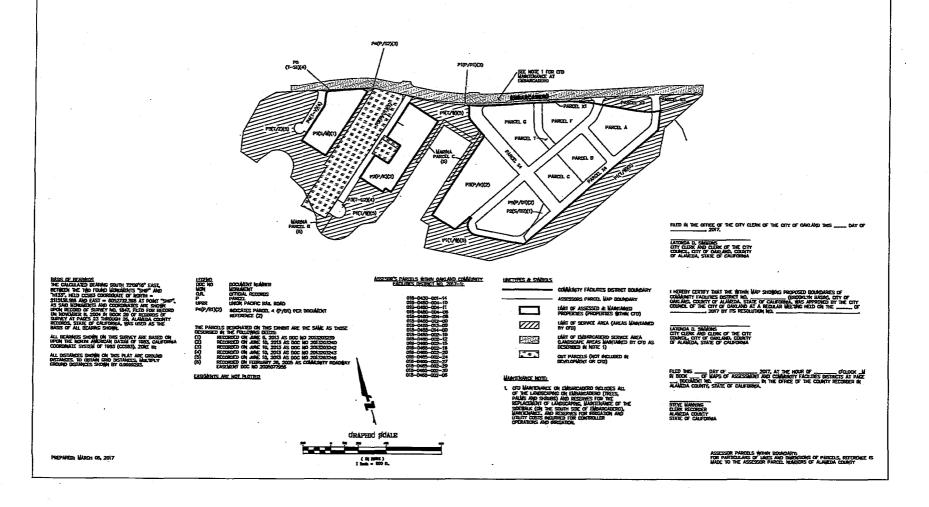
# I. <u>INTERPRETATION OF SPECIAL TAX FORMULA</u>

The City reserves the right to make minor administrative and technical changes to this document that do not materially affect the rate and method of apportioning the Special Tax. In addition, the interpretation and application of any section of this document shall be left to the City's discretion. Interpretations may be made by the City Council by ordinance or resolution for purposes of clarifying any vagueness or ambiguity in this Rate and Method of Apportionment of Special Tax.

# Exhibit 4

Boundary Map

# PROPOSED BOUNDARIES OF COMMUNITY FACILITIES DISTRICT NO. 2017-1 (BROOKLYN BASIN PUBLIC SERVICES) COUNTY OF AUTHOR STATE OF STATE



# Exhibit 5

# FORM OF WAIVER AND CONSENT WITH RESPECT TO CONDUCT OF PUBLIC HEARINGS AND MAIL BALLOT ELECTION FOR LANDOWNER ELECTION FOR A COMMUNITY FACILITIES DISTRICT

owner of <i>privately</i> a total of acr	owned land (Asseses), within Commu	ssor's Parcel Nu mity Facilities D	rized representative of mber(s)	, approximatel Brooklyn Basin Publi
Intention and all: Apportionment for deemed relevant to the proponents of	its attachments, inc r CFD No. 2017- o make an informed	cluding the Bou 1, together with decision with breby waives any	ving received copies and any Map and the any other informatespect to CFD No. 2 vight to protest at the second control of the second copies.	Rate and Method on tion the undersigned 2017-1, and as one of
cast the ballot for November 7, 2017 levy a special tax Code Sections 533	, LLC, within CFD No. 2 pursuant to the Me 311 et seq.) (the "A	s, in the landown 1017-1 to determ 101-Roos Comm 101-Roos Communication of the communication	ized to execute this We ner mail ballot election in whether the City nunity Facilities Act of the depth of the adopted by the	on to be conducted of shall be authorized to of 1982 (Government of Formation for CF
The under following:	signed, on behalf	of	, LLC hereby	waives each of th
pursuant to Section		-	relative to the public cation or mailing of	•
County Assessor's	s office prior to the	hearing on the	dary map for CFD adoption of a resolution of the Streets and H	ution of formation, a
	and all minimum ti		ive to the landowner	mail ballot election

5. the requirement to publish notice of the election under Section 53352 of the Act;

well as arguments in favor and against, under the authority of Section 53327(b) of the Act;

4.

the preparation and distribution of an impartial analysis of the ballot measure, as

6. the requirements regarding the time to mail ballots to the qualified electors under Elections Code Section 4101; the requirements regarding identification envelopes for the return of mailed ballots contained in Section 53327.5 of the Act; and any and all defects, whether known or unknown, in notice or procedure in the formation of CFD No. 2017-1, including but not limited to the public hearing and conduct of the election. The undersigned expressly acknowledges, represents and states that the election is being expedited by the City, pursuant to this waiver and consent, at the request of the undersigned as an authorized representative of \_\_\_\_\_\_, LLC. I declare, under penalty of perjury, under the laws of the State of California, that the foregoing is true and correct and that this declaration is executed on , 2017. , LLC a California limited liability company By: \_\_\_\_\_ Name:

Title:

# Exhibit 5

FORM OF WAIVER AND CONSENT WITH RESPECT TO CONDUCT OF PUBLIC HEARINGS AND MAIL BALLOT ELECTION FOR LANDOWNER ELECTION FOR A COMMUNITY FACILITIES DISTRICT

ine undersigned,, is an authorized representative of, the
owner of eertain parcels of privately owned land (Assessor's Parcel Number(s)
, approximately a total of acres), within Community Facilities District
No. 2017-1 (Brooklyn Basin Public Services), City of Oakland, County of Alameda, State of
California ("CFD No. 2017-1").
The undersigned expressly acknowledges having received copies of the Resolution of
Intention and all its attachments, including the Boundary Map and the Rate and Method of
Apportionment for CFD No. 2017-1, together with any other information the undersigned
deemed relevant to make an informed decision with respect to CFD No. 2017-1, and as one of
the proponents of CFD No. 2017-1 hereby waives any right to protest at the public hearing to be
held on, November 7, 2017, regarding CFD No. 2017-1.
The undersigned is legally entitled and authorized to execute this Waiver/Consent and to cast the ballot for, LLC, in the landowner mail ballot election to be conducted on, November 7, 2017, within CFD No. 2017-1 to determine whether the City shall be authorized to levy a special tax pursuant to the Mello-Roos Community Facilities Act of 1982 (Government Code Sections 53311 et seq.) (the "Act"), as provided by the Resolution of Formation for CFD No. 2017-1 ("Resolution of Formation"), proposed to be adopted by the City onNovember 7, 2017.  The undersigned, on behalf of, LLC hereby waives each of the
following:
1. any and all minimum time periods relative to the public hearing to be held pursuant to Section 53321 of the Act and the publication or mailing of the notice of hearing pursuant to Section 53322 of the Act;
2. if necessary, recordation of the boundary map for CFD No. 2017-1 with the County Assessor's office prior to the hearing on the adoption of a resolution of formation, as required by Section 53321 of the Act and Section 3111 of the Streets and Highways Code;
3. any and all minimum time periods relative to the landowner mail ballot election to be held pursuant to Section 53326(a) of the Act;

the preparation and distribution of an impartial analysis of the ballot measure, as

well as arguments in favor and against, under the authority of Section 53327(b) of the Act;

- 5. the requirement to publish notice of the election under Section 53352 of the Act;
- 6. the requirements regarding the time to mail ballots to the qualified electors under Elections Code Section 4101;
- 7. the requirements regarding identification envelopes for the return of mailed ballots contained in Section 53327.5 of the Act; and
- 8. any and all defects, whether known or unknown, in notice or procedure in the formation of CFD No. 2017-1, including but not limited to the public hearing and conduct of the election.

The undersigned expressly acknowledges, represexpedited by the City, pursuant to this waiver and cons	and the second of the second o
an authorized representative of, LLC.	
I declare, under penalty of perjury, under the l foregoing is true and correct and that this declaration is e	•
IIC	
LLC a California limited liability company	
<del></del>	

ву:	 	<del></del>
Name:		
Title		

# Exhibit 6

Fiscal Agreement

#### FISCAL AGREEMENT

(Brooklyn Basin/Oak-to-Ninth Project)

This Fiscal Agreement (this "Agreement") is made and entered into this day of
, 2017 (the "Effective Date"), by and between the City of Oakland, California
a charter city and municipal corporation of the State of California (the "City"), and Zarsion-
OHP I, LLC, a California limited liability company (the "Developer").

#### RECITALS

- A. The Developer is the owner of that certain real property located in the City of Oakland, California and more particularly described in <a href="Exhibit A-1"><u>Exhibit A-1</u></a> attached hereto (the "Developer Development Parcels"). The Developer is the ground lessee of that certain real property owned by the Port of Oakland, located in the City of Oakland, California and more particularly described in <a href="Exhibit A-2"><u>Exhibit A-2</u></a>, attached hereto (the "Open Space Property"). The Developer has previously transferred that certain real property located in the City of Oakland, California and more particularly described in <a href="Exhibit A-3"><u>Exhibit A-3</u></a> attached hereto, to certain Finished Parcel Developers (as such term is defined in the Development Agreement (defined below)) (the "FPD Development Parcels"). The City is the owner of that certain real property located in the City of Oakland, California and more particularly described in <a href="Exhibit A-4"><u>Exhibit A-4</u></a> attached hereto (the "City Development Parcels"). The Developer Development Parcels, the FPD Development Parcels and the City Development Parcels are collectively referred to herein as the "Development Parcels." The Development Parcels and the Open Space Property are collectively referred to herein as the "Project Property."
- B. The Project Property is commonly referred to as the "Brooklyn Basin Project" (the "**Project**"), and is entitled for development as a mixed-use, master planned community that will include, when completed, up to 3,100 residential units, up to 200,000 square feet of commercial/retail uses and approximately 30 acres of open space/park uses.
- C. The Project is the subject of that certain Development Agreement, by and between the City and the Developer (as successor-by-assignment to Oakland Harbor Partners, LLC), dated August 24, 2006 and recorded in the Official Records of Alameda County as Document No. 2006-331819, as amended by that certain First Administrative Amendment to Development Agreement, dated August 28, 2014 and recorded in the Official Records of Alameda County as Document No. 2014-211182 (as amended, the "Development Agreement") and those Conditions of Approval for the Project approved by the City on August 24, 2006 (the "Conditions of Approval"). Capitalized terms not otherwise defined herein shall have the same meaning as set forth in the Development Agreement.
- D. The Development Agreement and the Conditions of Approval contemplate that the Developer will construct certain park facilities, open space, right of way improvements, and other public improvements as part of the Project at the Developer's sole expense. The foregoing improvements to be installed by the Developer and the park and such other improvements that are specified to be the responsibility of the City as identified in Section 4.4.2 of the Development Agreement are collectively referred to herein as the "Public Improvements."

- E. In accordance with the Development Agreement, the City will form a Mello-Roos Community Facilities District pursuant to California Government Code Section 53311 et seq., (the "**District**") to provide a perpetual source of funds to pay the cost of maintaining the Public Improvements as set forth on Exhibit B attached hereto (the "Services").
- F. As more particularly set forth in the District formation documents, the special tax will be levied against those Development Parcels that have been issued a Building Completion Confirmation (defined herein) (excluding any property that is subject to any statutory exemptions).
- G. The City has determined that the District is unlikely to generate sufficient revenue each year prior to Project Completion. Therefore, the City has required, and the Developer has agreed to enter into this Agreement to memorialize the Developer's agreement to pay any shortfall between the actual Special Tax Revenue (defined herein) received, if any, by the District and the Full Cost of the Services (defined herein) in any such year until Project Completion.

#### AGREEMENT

**NOW THEREFORE**, in consideration of the mutual promises contained herein and other good and sufficient consideration, the receipt and adequacy of which is hereby acknowledged, the parties hereto agree as follows:

# ARTICLE I DEFINED TERMS

In addition to other terms defined herein, each of the following capitalized terms shall have the meaning set forth below:

- "Bankruptcy Code" means Title 11 of the United States Code, as amended, and any successor statute or statutes having substantially the same function.
- "Building Completion Confirmation" means, for any building constructed on a Development Parcel, the City's issuance of a temporary or final certificate of occupancy.
- "District" or "CFD" means City of Oakland Community Facilities District No. 2017-1 (Brooklyn Basin Public Services).
- "District Budget" means the Brooklyn Basin CFD Annual Maintenance Costs at Buildout adopted or approved in conjunction with the formation of the District.
- "Fiscal Year" means a fiscal year of the City, commencing on July 1 of each calendar year and expiring on June 30 of each calendar year.
- "Full Cost of Services" means the greater of (a) the complete, actual costs, including all direct and indirect costs and scheduled reserves (each subject to any limitations included in the District Budget), incurred by the District in the delivery of the Services and (b) the aggregate

maximum annual tax permitted to be levied against the Development Parcels under the District formation documents.

"Meet and Confer Notice" means a written notice delivered by the Developer to the City requesting a meeting to discuss a projected Shortfall.

"Project Completion" means the date that the special tax under the District is levied against all of the Development Parcels (excluding any property that is subject to any statutory exemptions or that has been subdivided as a right-of-way or other non-development parcel).

"Project Property" is defined in Recital A.

"Reserve Fund" means an account established by and held by the City to fund the repair and replacement of facilities required by the CFD to provide the Services [pursuant to Section 33317(j) of the Act].

"Reserves" means the portion of Special Tax Revenues levied each year for deposit in the Reserve Fund.

"Shortfall" means for each Fiscal Year, the amount by which the Full Cost of the Services during said Fiscal Year (including amounts to be set aside for Reserves for such Fiscal Year) exceeds the amount of Special Tax Revenue (excluding any Special Tax Revenue allocated for other scheduled reserves) collected during the preceding Fiscal Year.

"Special Tax Revenue" means the amount of special taxes collected by the District in a Fiscal Year.

#### ARTICLE II REPRESENTATIONS

### **Section 2.1** The Developer represents and warrants as follows:

- (a) It is a limited liability company duly incorporated, validly existing and in good standing under the laws of the State of California, and has corporate and other legal power and authority to enter into and to perform the agreements and covenants on its part contained herein, and has duly authorized the execution, delivery and performance of and has duly approved this Agreement.
- (b) The execution and delivery by the Developer of this Agreement and the performance by the Developer of its obligations hereunder: (i) do not violate any provision of statutory law or regulation applicable to the Developer; (ii) do not violate its articles of organization or operating agreement; (iii) do not breach or result in a default under any other agreement to which it is a party; and (iv) do not violate the terms of any judicial or administrative judgment, order, decree or arbitral decision that names the Developer and is specifically directed to it or its properties.
- (c) There is no action, suit, proceeding, inquiry or investigation at law or in equity or before or by any court, public board or body pending, or, to the best knowledge of the

Developer, threatened against or affecting the Developer wherein an unfavorable decision, ruling or finding would adversely affect the transaction contemplated by, or the validity or enforceability of, this Agreement.

(d) No further authorizations, consents or approvals of governmental bodies or agencies are required in connection with the execution and delivery by the Developer of this Agreement or in connection with the carrying out by the Developer of its obligations under this Agreement.

# ARTICLE III COVENANTS

Section 3.1 By no later than May 15 of each calendar year, beginning in the 2018 calendar year, the City will notify the Developer of any actual Shortfall for the current Fiscal Year and any Shortfall projected for the succeeding Fiscal Year and provide a detailed accounting to the Developer of the projected Shortfall. The Developer shall pay said projected Shortfall to the City within fifteen (15) business days after the Developer's receipt of said notice. The Developer's obligations under this Agreement includes payment of any Shortfall related to the FPD Development Parcels and portions of the Developer Development Parcels which are transferred to third parties at any time prior to or after the Effective Date. The Developer shall be entitled to an offset against the projected Shortfall for any outstanding Overpayment (defined herein) then due by the City.

Provided that the Developer has timely paid the projected Shortfall, upon the City's receipt of a Meet and Confer Notice, the parties shall meet and confer within five (5) business days after the City's receipt of such notice to discuss the Developer's questions regarding the projected Shortfall. The City shall provide the Developer with written notice of whether or not the City has determined that an adjustment should be made to the projected Shortfall within fifteen (15) business days after the City's receipt of the Meet and Confer Notice. If the City determines that the projected Shortfall should be reduced, the City shall reimburse the amount of the reduction to the Developer within eighty (80) calendar days after the City's receipt of the Meet and Confer Notice. The City's failure to timely meet and confer or to provide a written notice as a result of such meet and confer shall toll any time periods related to the Developer's right to appeal or challenge the City's initial assessment of the projected Shortfall. The foregoing procedure shall not be deemed a waiver of (a) the Developer's rights under this Agreement or (b) the Developer's right to appeal/challenge the City's initial assessment of the projected Shortfall.

Within ninety (90) calendar days after the end of a Fiscal Year, the City shall conduct a true-up analysis for such Fiscal Year that considers the following matters applicable to such Fiscal Year: actual Special Tax Revenue, less Reserves, the Full Cost of the Services, and the amount of the projected Shortfall paid by the Developer. To the extent the Full Cost of the Services for that Fiscal Year are less than the aggregate of (i) the Special Tax Revenue, less Reserves, and (ii) the funds paid by the Developer with respect to the projected Shortfall for that Fiscal Year ("Overpayment"), the City shall reimburse the Developer for the Overpayment within one hundred and fifty (150) calendar days after the end of the subject Fiscal Year. To the extent the Full Cost of the Services for that Fiscal Year are greater than the aggregate of (a) the Special Tax Revenue, less Reserves, and (b) the funds previously paid by the Developer with respect to the projected Shortfall for that Fiscal Year ("Underpayment"), the City shall notify

the Developer that additional funds are required, and the Developer shall pay the City the amount of the Underpayment within fifteen (15) business days of the Developer's receipt of said notice.

- Section 3.2 The District shall maintain such books and records related to the provisions of the Services and Special Tax Revenue as are required by applicable law. The Developer shall have the right to request copies of, and access to, the District's books and records related to the determination of the cost of the Services and Special Tax Revenue; however, such a request may not be made more frequently than once per calendar year. The City shall cooperate with and give all reasonable assistance to any auditor, accountant or bookkeeper retained by the Developer to access and review the District books and records with respect to the Services. Such access will be provided only during regular business hours of the City at City offices and only after the Developer gives the City fourteen (14) calendar days' prior written notice. Upon completion of any inspection of the District's books and records, the results shall be sent to the City and, if applicable, any Overpayment or Underpayment shall be corrected pursuant to the provisions of Section 3.1 above. Developer shall reimburse the City for all of its costs and expenses in connection with providing such access and copies, including without limitation City staff time and overhead.
- Section 3.3 The City shall deposit Shortfall payments in the District account and utilize funds received from the Developer under this Agreement solely to pay costs for the Services.
- Section 3.4 The following shall be excluded from the calculation of any projected and actual Shortfall:
- (a) Any Services (and corresponding costs) related to Project improvements that have not been constructed or accepted by the City or the CFD for permanent maintenance;
- (b) Any Services (and corresponding costs) that the Developer is obligated under the Development Agreement and other Project approvals (including, without limitation, any Subdivision Improvement Agreement, and the applicable Conditions of Approval and Mitigation Monitoring and Reporting Program approved by the City Council on January 20, 2009), to perform, at the Developer's sole cost;
- (c) The services set forth in Section 4.4.4.3 of the Development Agreement (the parties acknowledge that the services set forth in items (i) and (ii) thereof shall be performed by the Project homeowners' association and the Developer hereby waives any right to require that the services set forth in item (iii) thereof be included in the District); and
- (d) Pursuant to Section 4.4.4.4 of the Development Agreement, any additional maintenance and security related to special events not expressly included in the Services, the costs of which shall be reimbursed to the City by the sponsor of such events.
- Section 3.5 After Project Completion, the Developer shall have no further Shortfall payment obligations to the City or the District under this Agreement, other than those relating to or arising from periods prior to Project Completion.

# ARTICLE IV EVENTS OF DEFAULT AND REMEDIES

#### Section 4.1 Events of Default. The following shall be Events of Default hereunder:

- (a) Failure by the Developer or the City to make any payment required to be made hereunder when due or comply with any required meet and confer procedures required by this Agreement within a reasonable time after the defaulting party's receipt of a written notice from the other party;
- (b) Any representation by the Developer contained in this Agreement that proves false or misleading in any material respect as of the date hereof;
- (c) Failure or non-compliance by the Developer or the City to observe or perform any of its other covenants or agreements under this Agreement for a period of ninety (90) calendar days after delivery of written notice, specifying such failure and requesting that it be remedied, is given to the defaulting party;
- (d) The Developer shall (i) apply for or consent to the appointment of, or the taking of possession by, a receiver, custodian, assignee, sequestrator, trustee, liquidator or similar official of the Developer or of all or a substantial part of its property, (ii) admit in writing its inability, or be generally unable, to pay its debts as such debts become due, (iii) make a general assignment for the benefit of its creditors, (iv) commence a voluntary case under the Bankruptcy Code, (v) file a petition seeking to take advantage of any other federal or state law relating to bankruptcy, insolvency, reorganization, arrangement, winding-up or composition or adjustment of debts, or (vi) take any corporate action for the purpose of effecting any of the foregoing; or
- (e) A proceeding or case shall be commenced, without the application or consent of the Developer, in any court of competent jurisdiction, seeking (i) the liquidation, reorganization, arrangement, dissolution, winding-up or composition or adjustment of debts of the Developer, (ii) the appointment of a trustee, receiver, custodian, assignee, sequestrator, liquidator or similar official of the Developer or of all or any substantial part of its assets, or (iii) similar relief in respect of the Developer under any law relating to bankruptcy, insolvency, reorganization, arrangement, winding-up or composition or adjustment of debts and such proceeding or case shall continue undismissed, or an order, judgment or decree approving or ordering any of the foregoing shall be entered and continue unstayed and in effect, for a period of ninety (90) calendar days from the commencement of such proceeding or case or the date of such order, judgment or decree, or an order for relief against the Developer shall be entered in an involuntary case under the Bankruptcy Code.
- Section 4.2 <u>Remedies on Default</u>. Upon the occurrence of an Event of Default, the non-defaulting party may take whatever action at law or in equity may appear necessary or desirable to collect the amounts payable pursuant hereto then due or to become due or to enforce the performance and observance of any obligation, agreement or covenant under this Agreement.

### ARTICLE V MISCELLANEOUS

Section 5.1 Notices. All notices, approvals, consents, requests, and other communications hereunder shall be in writing and shall be deemed to have been given when the writing is delivered if given or delivered by hand, overnight delivery service or facsimile transmitter (with confirmed receipt) to the address or facsimile number set forth below and shall be deemed to have been given on the date deposited in the mail, if mailed, by first-class, registered or certified mail, postage prepaid, addressed as set forth below. The parties hereto may, by written notice given hereunder, designate any different addresses, phone numbers and facsimile numbers to which subsequent notices, certificates, approvals, consents, requests or other communications shall be sent.

To the City:

City of Oakland

Department of Public Works 250 Frank Ogawa Plaza, 4<sup>th</sup> floor

Oakland, CA 94612

Attn: Director of Public Works

Tel: (510) 238-3961

with copy to:

Oakland City Attorney's Office One Frank Ogawa Plaza, 6<sup>th</sup> Floor

Oakland CA 94612 Attn: Finance Team Tel: (510) 238-3601

City of Oakland

Zoning and Major Projects Divisions 250 Frank Ogawa Plaza, Suite 2114

Oakland, CA 94612 Tel: (510) 238-3911

To Developer:

Zarsion-OHP I, LLC

c/o Signature Development Group, Inc.

2335 Broadway, Suite 200 Oakland, CA 94612 Attn: Michael Ghielmetti Tel: (510) 251-9271

Email: mghielmetti@signaturedevelopment.com

with a copy to:

Marc Stice, Esq. Stice & Block, LLP 2335 Broadway, Suite 201 Oakland, CA 94612 Tel: (510) 735-0032

Email: mstice@sticeblock.com

- Section 5.2. Entire Agreement as to Shortfall; Amendment. This Agreement constitutes the entire agreement between the parties with respect to the Developer's obligation to address a Shortfall as described herein, and supersedes and replaces all prior or contemporaneous discussions, negotiations, letters, memoranda or other communications, oral or written, with respect to the specific subject matter addressed herein, including any such terms set forth in that Estoppel Certificate dated April 13, 2015. Notwithstanding the foregoing, this Agreement is intended solely for the purpose of supplementing, refining, clarifying and further defining certain obligations established in the Development Agreement, the Conditions of Approval, and other Project Approvals, each of which remain in full force and effect. Nothing in this Agreement shall be construed to limit, abrogate, or supersede any rights and obligations of the City or the Developer under the Development Agreement, Conditions of Approval or other Project Approvals, or construed to contradict any of the District formation documents or proceedings. This Agreement may only be subsequently modified or amended in a writing signed by both the parties.
- Section 5.3 <u>Partial Invalidity</u>. If any provision of this Agreement is finally declared by a court of competent jurisdiction to be invalid, void or unenforceable, the remaining provisions of this Agreement shall continue in full force and effect, and to the extent possible, the invalid, void or unenforceable provision shall be replaced by a valid, enforceable provision which most closely achieves the intent of the invalid, void or unenforceable provision.
- Section 5.4 Governing Law. This Agreement shall be governed by and construed in accordance with the laws of the State of California, and any action to enforce this Agreement shall be brought in Alameda County.
- Section 5.5 No Waiver. No failure or delay of a party hereto in the exercise of any right given to such party hereunder or by law shall constitute a waiver thereof, nor shall any single or partial exercise of any such right preclude other further exercise thereof or of any other right. The waiver by a party hereto of any breach of any provision hereof shall not be deemed to be a waiver of any subsequent breach thereof, or of any breach of any other provision hereof.
- Section 5.6 Successors and Assigns. The parties, respectively, bind themselves, and their respective successors and assigns to the other party to this Agreement, and to the successors and assigns of such other party with respect to all covenants of this Agreement. Neither party shall assign its rights under this Agreement or any of its obligations under this Agreement to any other party without the prior written consent of the other party, which consent may be granted, withheld or conditioned in such party's sole and absolute discretion.
- Section 5.7 Further Assurances. Each party hereto will whenever reasonably requested by the other party, at no additional cost to the responding party, execute or cause to be executed all such instruments or agreements as may be necessary in order to carry out the purpose of this Agreement, and each party shall do all other acts necessary or reasonably requested by the other party to carry out the intent and purpose of this Agreement.
- Section 5.8 <u>Counterparts</u>. This Agreement may be executed in any number of counterparts, each of which shall be deemed to be an original and all of which together shall comprise a single instrument.

Section 5.9. <u>Exhibits</u>. All exhibits attached hereto are by reference hereby made a part hereof.

Section 5.10 <u>Time of Essence</u>. Time is of the essence as to each provision of this Agreement.

IN WITNESS WHEREOF, the parties hereto have executed this Agreement by their duly authorized representatives.

### CITY OF OAKLAND

By:
City Administrator
Approved as to form and legality:
City Attorney
DEVELOPER:
Zarsion-OHP I, LLC, a California limited liability company
By:
Name:
Title:

#### FISCAL AGREEMENT

(Brooklyn Basin/Oak-to-Ninth Project)

	This Fiscal Agreement (this "Agreement") is made and entered into this day of
	, 2017 (the "Effective Date"), by and between the City of Oakland, California
a cl	narter city and municipal corporation of the State of California (the "City"), and Zarsion-
OH	(PI, LLC, a California limited liability company (the "Developer").

#### RECITALS

- A. The Developer is the owner of that certain real property located in the City of Oakland, California and more particularly described in Exhibit A-1 attached hereto (the "Developer Development Parcels"). The Developer is the ground lessee of that certain real property owned by the Port of Oakland, located in the City of Oakland, California and more particularly described in Exhibit A-2, attached hereto (the "Open Space Property"). The Developer has previously transferred that certain real property located in the City of Oakland, California and more particularly described in Exhibit A-3 attached hereto, to certain Finished Parcel Developers (as such term is defined in the Development Agreement (defined below)) (the "FPD Development Parcels"). The City is the owner of that certain real property located in the City of Oakland, California and more particularly described in Exhibit A-4 attached hereto (the "City Development Parcels"). The Developer Development Parcels, the FPD Development Parcels and the City Development Parcels are collectively referred to herein as the "Development Parcels." The Development Parcels and the Open Space Property are collectively referred to herein as the "Project Property."
- B. The Project Property is commonly referred to as the "Brooklyn Basin Project" (the "Project"), and is entitled for development as a mixed-use, master planned community that will include, when completed, up to 3,100 residential units, up to 200,000 square feet of commercial/retail uses and approximately 30 acres of open space/park uses.
- C. The Project is the subject of that certain Development Agreement, by and between the City and the Developer (as successor-by-assignment to Oakland Harbor Partners, LLC), dated August 24, 2006 and recorded in the Official Records of Alameda County as Document No. 2006-331819, as amended by that certain First Administrative Amendment to Development Agreement, dated August 28, 2014 and recorded in the Official Records of Alameda County as Document No. 2014-211182 (as amended, the "Development Agreement") and those Conditions of Approval for the Project approved by the City on August 24, 2006 (the "Conditions of Approval"). Capitalized terms not otherwise defined herein shall have the same meaning as set forth in the Development Agreement.
- D. The Development Agreement and the Conditions of Approval contemplate that the Developer will construct certain park facilities, open space, right of way improvements, and other public improvements as part of the Project at the Developer's sole expense. The foregoing improvements to be installed by the Developer and the park and such other improvements that are specified to be the responsibility of the City as identified in Section 4.4.2 of the Development Agreement are collectively referred to herein as the "Public Improvements."

- E. In accordance with the Development Agreement, the City will form a Mello-Roos Community Facilities District pursuant to California Government Code Section 53311 et seq., (the "District") to provide a perpetual source of funds to pay the cost of maintaining the Public Improvements as set forth on Exhibit B attached hereto (the "Services").
- F. As more particularly set forth in the District formation documents, the special tax will be levied against those Development Parcels that have been issued a Building Completion Confirmation (defined herein) (excluding any property that is subject to any statutory exemptions).
- G. The City has determined that the District is unlikely to generate sufficient revenue each year prior to Project Completion. Therefore, the City has required, and the Developer has agreed to enter into this Agreement to memorialize the Developer's agreement to pay any shortfall between the actual Special Tax Revenue (defined herein) received, if any, by the District and the Full Cost of the Services (defined herein) in any such year until Project Completion.

#### AGREEMENT

**NOW THEREFORE**, in consideration of the mutual promises contained herein and other good and sufficient consideration, the receipt and adequacy of which is hereby acknowledged, the parties hereto agree as follows:

### ARTICLE I DEFINED TERMS

In addition to other terms defined herein, each of the following capitalized terms shall have the meaning set forth below:

"Bankruptcy Code" means Title 11 of the United States Code, as amended, and any successor statute or statutes having substantially the same function.

"Building Completion Confirmation" means, for any building constructed on a Development Parcel, the City's issuance of a temporary or final certificate of occupancy.

"District" or "CFD" means City of Oakland Community Facilities District No. 2017-1 (Brooklyn Basin Public Services).

"District Budget" means the Brooklyn Basin CFD Annual Maintenance Costs at Buildout adopted or approved in conjunction with the formation of the District.

"Fiscal Year" means a fiscal year of the City, commencing on July 1 of each calendar year and expiring on June 30 of each calendar year.

"Full Cost of Services" means the greater of (a) the complete, actual costs, including all direct and indirect costs and scheduled reserves (each subject to any limitations included in the District Budget), incurred by the District in the delivery of the Services and (b) the aggregate

maximum annual tax permitted to be levied against the Development Parcels under the District formation documents.

"Meet and Confer Notice" means a written notice delivered by the Developer to the City requesting a meeting to discuss a projected Shortfall.

"Project Completion" means the date that the special tax under the District is levied against all of the Development Parcels (excluding any property that is subject to any statutory exemptions or that has been subdivided as a right-of-way or other non-development parcel).

"Project Property" is defined in Recital A.

"Reserve Fund" means an account established by and held by the City to fund the repair and replacement of facilities required by the CFD to provide the Services [pursuant to Section 33317(j) of the Act].

"Reserves" means the portion of Special Tax Revenues levied each year for deposit in the Reserve Fund.

"Shortfall" means for each Fiscal Year, the amount by which the Full Cost of the Services during said Fiscal Year (including amounts to be set aside for Reserves for such Fiscal Year) exceeds the amount of Special Tax Revenue (excluding any Special Tax Revenue allocated for other scheduled reserves) collected during the preceding Fiscal Year.

"Special Tax Revenue" means the amount of special taxes collected by the District in a Fiscal Year.

#### ARTICLE II REPRESENTATIONS

#### **Section 2.1** The Developer represents and warrants as follows:

- (a) It is a limited liability company duly incorporated, validly existing and in good standing under the laws of the State of California, and has corporate and other legal power and authority to enter into and to perform the agreements and covenants on its part contained herein, and has duly authorized the execution, delivery and performance of and has duly approved this Agreement.
- (b) The execution and delivery by the Developer of this Agreement and the performance by the Developer of its obligations hereunder: (i) do not violate any provision of statutory law or regulation applicable to the Developer; (ii) do not violate its articles of organization or operating agreement; (iii) do not breach or result in a default under any other agreement to which it is a party; and (iv) do not violate the terms of any judicial or administrative judgment, order, decree or arbitral decision that names the Developer and is specifically directed to it or its properties.
- (c) There is no action, suit, proceeding, inquiry or investigation at law or in equity or before or by any court, public board or body pending, or, to the best knowledge of the

Developer, threatened against or affecting the Developer wherein an unfavorable decision, ruling or finding would adversely affect the transaction contemplated by, or the validity or enforceability of, this Agreement.

(d) No further authorizations, consents or approvals of governmental bodies or agencies are required in connection with the execution and delivery by the Developer of this Agreement or in connection with the carrying out by the Developer of its obligations under this Agreement.

#### ARTICLE III COVENANTS

Section 3.1 By no later than May 15 of each calendar year, beginning in the 2018 calendar year, the City will notify the Developer of any actual Shortfall for the current Fiscal Year and any Shortfall projected for the succeeding Fiscal Year and provide a detailed accounting to the Developer of the projected Shortfall. The Developer shall pay said projected Shortfall to the City within fifteen (15) business days after the Developer's receipt of said notice. The Developer's obligations under this Agreement includes payment of any Shortfall related to the FPD Development Parcels and portions of the Developer Development Parcels which are transferred to third parties at any time prior to or after the Effective Date. The Developer shall be entitled to an offset against the projected Shortfall for any outstanding Overpayment (defined herein) then due by the City.

Provided that the Developer has timely paid the projected Shortfall, upon the City's receipt of a Meet and Confer Notice, the parties shall meet and confer within five (5) business days after the City's receipt of such notice to discuss the Developer's questions regarding the projected Shortfall. The City shall provide the Developer with written notice of whether or not the City has determined that an adjustment should be made to the projected Shortfall within fifteen (15) business days after the City's receipt of the Meet and Confer Notice. If the City determines that the projected Shortfall should be reduced, the City shall reimburse the amount of the reduction to the Developer within eighty (80) calendar days after the City's receipt of the Meet and Confer Notice. The City's failure to timely meet and confer or to provide a written notice as a result of such meet and confer shall toll any time periods related to the Developer's right to appeal or challenge the City's initial assessment of the projected Shortfall. The foregoing procedure shall not be deemed a waiver of (a) the Developer's rights under this Agreement or (b) the Developer's right to appeal/challenge the City's initial assessment of the projected Shortfall.

Within ninety (90) calendar days after the end of a Fiscal Year, the City shall conduct a true-up analysis for such Fiscal Year that considers the following matters applicable to such Fiscal Year: actual Special Tax Revenue, less Reserves, the Full Cost of the Services, and the amount of the projected Shortfall paid by the Developer. To the extent the Full Cost of the Services for that Fiscal Year are less than the aggregate of (i) the Special Tax Revenue, less Reserves, and (ii) the funds paid by the Developer with respect to the projected Shortfall for that Fiscal Year ("Overpayment"), the City shall reimburse the Developer for the Overpayment within one hundred and fifty (150) calendar days after the end of the subject Fiscal Year. To the extent the Full Cost of the Services for that Fiscal Year are greater than the aggregate of (a) the Special Tax Revenue, less Reserves, and (b) the funds previously paid by the Developer with respect to the projected Shortfall for that Fiscal Year ("Underpayment"), the City shall notify

the Developer that additional funds are required, and the Developer shall pay the City the amount of the Underpayment within fifteen (15) business days of the Developer's receipt of said notice.

- Section 3.2 The District shall maintain such books and records related to the provisions of the Services and Special Tax Revenue as are required by applicable law. The Developer shall have the right to request copies of, and access to, the District's books and records related to the determination of the cost of the Services and Special Tax Revenue; however, such a request may not be made more frequently than once per calendar year. The City shall cooperate with and give all reasonable assistance to any auditor, accountant or bookkeeper retained by the Developer to access and review the District books and records with respect to the Services. Such access will be provided only during regular business hours of the City at City offices and only after the Developer gives the City fourteen (14) calendar days' prior written notice. Upon completion of any inspection of the District's books and records, the results shall be sent to the City and, if applicable, any Overpayment or Underpayment shall be corrected pursuant to the provisions of Section 3.1 above. Developer shall reimburse the City for all of its costs and expenses in connection with providing such access and copies, including without limitation City staff time and overhead.
- Section 3.3 The City shall deposit Shortfall payments in the District account and utilize funds received from the Developer under this Agreement solely to pay costs for the Services.
- **Section 3.4** The following shall be excluded from the calculation of any projected and actual Shortfall:
- (a) Any Services (and corresponding costs) related to Project improvements that have not been constructed or accepted by the City or the CFD for permanent maintenance;
- (b) Any Services (and corresponding costs) that the Developer is obligated under the Development Agreement and other Project approvals (including, without limitation, any Subdivision Improvement Agreement, and the applicable Conditions of Approval and Mitigation Monitoring and Reporting Program approved by the City Council on January 20, 2009), to perform, at the Developer's sole cost;
- (c) The services set forth in Section 4.4.4.3 of the Development Agreement (the parties acknowledge that the services set forth in items (i) and (ii) thereof shall be performed by the Project homeowners' association and the Developer hereby waives any right to require that the services set forth in item (iii) thereof be included in the District); and
- (d) Pursuant to Section 4.4.4.4 of the Development Agreement, any additional maintenance and security related to special events not expressly included in the Services, the costs of which shall be reimbursed to the City by the sponsor of such events.
- Section 3.5 After Project Completion, the Developer shall have no further Shortfall payment obligations to the City or the District under this Agreement, other than those relating to or arising from periods prior to Project Completion.

# ARTICLE IV EVENTS OF DEFAULT AND REMEDIES

### Section 4.1 Events of Default. The following shall be Events of Default hereunder:

- (a) Failure by the Developer or the City to make any payment required to be made hereunder when due or comply with any required meet and confer procedures required by this Agreement within a reasonable time after the defaulting party's receipt of a written notice from the other party;
- (b) Any representation by the Developer contained in this Agreement that proves false or misleading in any material respect as of the date hereof;
- (c) Failure or non-compliance by the Developer or the City to observe or perform any of its other covenants or agreements under this Agreement for a period of ninety (90) calendar days after delivery of written notice, specifying such failure and requesting that it be remedied, is given to the defaulting party;
- (d) The Developer shall (i) apply for or consent to the appointment of, or the taking of possession by, a receiver, custodian, assignee, sequestrator, trustee, liquidator or similar official of the Developer or of all or a substantial part of its property, (ii) admit in writing its inability, or be generally unable, to pay its debts as such debts become due, (iii) make a general assignment for the benefit of its creditors, (iv) commence a voluntary case under the Bankruptcy Code, (v) file a petition seeking to take advantage of any other federal or state law relating to bankruptcy, insolvency, reorganization, arrangement, winding-up or composition or adjustment of debts, or (vi) take any corporate action for the purpose of effecting any of the foregoing; or
- (e) A proceeding or case shall be commenced, without the application or consent of the Developer, in any court of competent jurisdiction, seeking (i) the liquidation, reorganization, arrangement, dissolution, winding-up or composition or adjustment of debts of the Developer, (ii) the appointment of a trustee, receiver, custodian, assignee, sequestrator, liquidator or similar official of the Developer or of all or any substantial part of its assets, or (iii) similar relief in respect of the Developer under any law relating to bankruptcy, insolvency, reorganization, arrangement, winding-up or composition or adjustment of debts and such proceeding or case shall continue undismissed, or an order, judgment or decree approving or ordering any of the foregoing shall be entered and continue unstayed and in effect, for a period of ninety (90) calendar days from the commencement of such proceeding or case or the date of such order, judgment or decree, or an order for relief against the Developer shall be entered in an involuntary case under the Bankruptcy Code.
- Section 4.2 Remedies on Default. Upon the occurrence of an Event of Default, the non-defaulting party may take whatever action at law or in equity may appear necessary or desirable to collect the amounts payable pursuant hereto then due or to become due or to enforce the performance and observance of any obligation, agreement or covenant under this Agreement.

# ARTICLE V MISCELLANEOUS

Section 5.1 Notices. All notices, approvals, consents, requests, and other communications hereunder shall be in writing and shall be deemed to have been given when the writing is delivered if given or delivered by hand, overnight delivery service or facsimile transmitter (with confirmed receipt) to the address or facsimile number set forth below and shall be deemed to have been given on the date deposited in the mail, if mailed, by first-class, registered or certified mail, postage prepaid, addressed as set forth below. The parties hereto may, by written notice given hereunder, designate any different addresses, phone numbers and facsimile numbers to which subsequent notices, certificates, approvals, consents, requests or other communications shall be sent.

To the City:

City of Oakland

Department of Public Works 250 Frank Ogawa Plaza, 4<sup>th</sup> floor

Oakland, CA 94612

Attn: Director of Public Works

Tel: (510) 238-3961

with copy to:

Oakland City Attorney's Office One Frank Ogawa Plaza, 6<sup>th</sup> Floor

Oakland CA 94612 Attn: Finance Team Tel: (510) 238-3601

City of Oakland

Zoning and Major Projects Divisions 250 Frank Ogawa Plaza, Suite 2114

Oakland, CA 94612 Tel: (510) 238-3911

To Developer:

Zarsion-OHP I, LLC

c/o Signature Development Group, Inc.

2335 Broadway, Suite 200 Oakland, CA 94612 Attn: Michael Ghielmetti Tel: (510) 251-9271

Email: mghielmetti@signaturedevelopment.com

with a copy to:

Marc Stice, Esq. Stice & Block, LLP 2335 Broadway, Suite 201 Oakland, CA 94612

Tel: (510) 735-0032

Email: mstice@sticeblock.com

- Section 5.2. Entire Agreement as to Shortfall; Amendment. This Agreement constitutes the entire agreement between the parties with respect to the Developer's obligation to address a Shortfall as described herein, and supersedes and replaces all prior or contemporaneous discussions, negotiations, letters, memoranda or other communications, oral or written, with respect to the specific subject matter addressed herein-, including any such terms set forth in that Estoppel Certificate dated April 13, 2015. Notwithstanding the foregoing, this Agreement is intended solely for the purpose of supplementing, refining, clarifying and further defining certain obligations established in the Development Agreement, the Conditions of Approval, and other Project Approvals, each of which remain in full force and effect. -Nothing in this Agreement shall be construed to limit, abrogate, or supersede any rights and obligations of the City or the Developer under the Development Agreement, Conditions of Approval or other Project Approvals, or construed to contradict any of the District formation documents or proceedings. This Agreement may only be subsequently modified or amended in a writing signed by both the parties.
- Section 5.3 Partial Invalidity. If any provision of this Agreement is finally declared by a court of competent jurisdiction to be invalid, void or unenforceable, the remaining provisions of this Agreement shall continue in full force and effect, and to the extent possible, the invalid, void or unenforceable provision shall be replaced by a valid, enforceable provision which most closely achieves the intent of the invalid, void or unenforceable provision.
- Section 5.4 Governing Law. This Agreement shall be governed by and construed in accordance with the laws of the State of California, and any action to enforce this Agreement shall be brought in Alameda County.
- Section 5.5 No Waiver. No failure or delay of a party hereto in the exercise of any right given to such party hereunder or by law shall constitute a waiver thereof, nor shall any single or partial exercise of any such right preclude other further exercise thereof or of any other right. The waiver by a party hereto of any breach of any provision hereof shall not be deemed to be a waiver of any subsequent breach thereof, or of any breach of any other provision hereof.
- Section 5.6 <u>Successors and Assigns</u>. The parties, respectively, bind themselves, and their respective successors and assigns to the other party to this Agreement, and to the successors and assigns of such other party with respect to all covenants of this Agreement. Neither party shall assign its rights under this Agreement or any of its obligations under this Agreement to any other party without the prior written consent of the other party, which consent may be granted, withheld or conditioned in such party's sole and absolute discretion.
- Section 5.7 <u>Further Assurances</u>. Each party hereto will whenever reasonably requested by the other party, at no additional cost to the responding party, execute or cause to be executed all such instruments or agreements as may be necessary in order to carry out the purpose of this Agreement, and each party shall do all other acts necessary or reasonably requested by the other party to carry out the intent and purpose of this Agreement.
- Section 5.8 <u>Counterparts</u>. This Agreement may be executed in any number of counterparts, each of which shall be deemed to be an original and all of which together shall comprise a single instrument.

Section 5.9. Exhibits. All exhibits attached hereto are by reference hereby made a part hereof.

Section 5.10 <u>Time of Essence</u>. Time is of the essence as to each provision of this Agreement.

# [Signatures-on next-page]

IN WITNESS WHEREOF, the parties hereto have executed this Agreement by their duly authorized representatives.

# CITY OF OAKLAND

By:
City Administrator
Approved as to form and legality:
City Attorney
DEVELOPER:
Zarsion-OHP I, LLC, a California limited liability company
Ву:
Name:
T!Al

# EXHIBIT A-1 LAND DESCRIPTION DEVELOPER DEVELOPMENT PARCELS

Seven parcels of land situate in the City of Oakland, County of Alameda, State of California, and being more particularly described as follows:

#### PARCEL 1

All of Parcel D as shown on Tract Map No. 8395, filed July 19, 2017, in Book 349 of Maps, at pages 4 – 8, Official Records of said County.

Containing an area of 62,538 square feet or 1.44 acres, more or less.

### PARCEL 2

All of Parcel E as shown on Tract Map No. 8395, filed July 19, 2017, in Book 349 of Maps, at pages 4 – 8, Official Records of said County.

Containing an area of 51,732 square feet or 1.19 acres, more or less.

#### PARCEL 3

All of Parcel H as shown on Tract Map No. 8395, filed July 19, 2017, in Book 349 of Maps, at pages 4 – 8, Official Records of said County.

Containing an area of 94,494 square feet or 2.17 acres, more or less.

#### PARCEL 4

All of Parcel J as shown on Tract Map No. 8395, filed July 19, 2017, in Book 349 of Maps, at pages 4 – 8, Official Records of said County.

Containing an area of 89,474 square feet or 2.05 acres, more or less.

# **PARCEL 5 (G, DOCUMENT NUMBER 2014-192520)**

All that land situate in the City of Oakland, County of Alameda, State of California being a portion of Parcel 4 (P/B1) as said parcel is described in that certain Grant Deed recorded on June 10, 2013 as Document Number 2013203240, Official Records of Alameda County, State of California and being more particularly described as follows:

**BEGINNING** at Monument "H133" having California Coordinate System of 1983, CCS83, Zone III, coordinate of Northing = 2114243.395, Easting = 6055505.473, as shown on the Record of Survey of the port area of the City of Oakland, R/S No. 1847, filed for record on November 8, 2004 in Book 29 of Records of Survey at pages 23 through 26, Alameda County Records, State of California;

thence North 78°53'23" West, 366.53 feet;

thence South 65°32'30" West, 36.61 feet to the beginning of a non-tangent curve to the

left, from which point a radial line, from the curve to the radius point, bears South 1°06'18" East;

thence along said curve having a radius of 398.00 feet, through a central angle of 3°18'25" and an arc length of 22.97 feet;

thence South 85°35'17" West, 149.96 feet to the beginning of a tangent curve to the right;

thence along said curve having a radius of 545.00 feet, through a central angle of 30°04'45" and an arc length of 286.11 feet;

thence North 64°19'58" West, 337.37 feet to a point on the northeasterly line of Parcel 3 (S/B2);

thence along the northeasterly line of said Parcel 3 (S/B2), North 64°19'58" West, 0.77 feet to the beginning of a tangent curve to the left;

thence continuing along last said line, along said curve having a radius of 972.00 feet, through a central angle of 12°11'41" and an arc length of 206.88 feet;

thence continuing along the northerly line of said Parcel 3 (S/B2), North 76°31'39" West, 90.54 feet to the common line between, filled tide and submerged land in the historic bed of San Antonio Estuary, and Rancho San Antonio as located by the U.S. Surveyor General, approved October 4, 1871 by the U.S. District Court, and the northwest corner of said Parcel 3 (S/B2) and the northeast corner of said Parcel 4 (P/B1);

thence along the northerly line of said Parcel 4 (P/B1), North 76°31'39" West, 122.29 feet to the TRUE POINT OF BEGINNING;

thence leaving last said northerly line, South 14°49'55" West, 165.02 feet to the beginning of a tangent curve to the left;

thence along said curve having a radius of 130.00 feet, through a central angle of 39°18'05" and an arc length of 89.17 feet;

thence South 24°28'10" East, 121.13 feet;

thence South 65°32'30" West, 197.05 feet to southwest line of said Parcel 4 (P/B1);

thence along last said southwest line, North 24°27'30" West, 504.18 feet to the beginning of a tangent curve to the right;

thence along the westerly line of said Parcel 4 (P/B1), along said curve having a radius of 15.00 feet, through a central angle of 28°14'39", and an arc length of 7.39 feet;

thence continuing along last said line, North 3°47'09" East, 20.39 feet to the beginning of a tangent curve to the right;

thence along the northwesterly line of said Parcel 4 (P/B1), along said curve having a radius of 35.00 feet, through a central angle of 101°12'29" and an arc length of 61.82 feet to a point of reverse curvature;

thence along the northerly line of said Parcel 4 (P/B1), along said curve having a radius of 1,992.00 feet, through a central angle of 1°31'17", and an arc length of 52.89 feet;

thence continuing along last said line, South 76°31'39" East, 285.406 feet to the TRUE POINT OF BEGINNING.

Containing 2.70 acres or 117,526 square feet, more or less.

### PARCEL 6 (S/M)

A parcel of filled tide and submerged land in the historic bed of San Antonio Estuary situate in the City of Oakland, County of Alameda, State of California and being more particularly described as follows:

**BEGINNING** at Monument "SHIP" having California Coordinate System of 1983, CCS83, Zone III, coordinate of Northing = 2115136.166, Easting = 6052732.398, as shown on the Record of Survey of the port area of the City of Oakland, R/S No. 1847, filed for record on November 8, 2004 in Book 29 of Records of Survey at pages 23 through 26, Alameda County Records, State of California;

thence North 82°51'11" West, 544.09 feet;

thence South 76°31'20" East, 295.07 feet;

thence South 69°13'14" East, 84.02 feet to the TRUE POINT OF BEGINNING:

thence South 78°26'43" East, 210.60 feet to the beginning of a tangent curve to the right;

thence along said curve having a radius of 512.00 feet, through a central angle of 4°24'30" and an arc length of 39.39 feet;

thence South 40°49'41" East, 39.73 feet;

thence South 49°10'19" West, 555.00 feet;

thence North 40°49'41" West, 208.00 feet;

thence North 49°10'19" East, 297.61 feet to the beginning of a tangent curve to the left;

thence along said curve having a radius of 25.00 feet, through a central angle of 22°59'41" and an arc length of 10.03 feet;

thence North 26°10'38" East, 85.29 feet to the beginning of a tangent curve to the right;

thence along said curve having a radius of 15.00 feet, through a central angle of 75°22'39" and an arc length of 19.73 feet to the **TRUE POINT OF BEGINNING**.

Containing an area of 107,288 square feet or 2.46 acres, more or less.

# Parcel 7 (P/K)

A parcel of land in Rancho San Antonio as located by the U.S. Surveyor General, approved October 4, 1871 by the U.S. District Court said parcel situate in the City of Oakland, County of Alameda, State of California and being more particularly described as follows:

**BEGINNING** at Monument "SHIP" having California Coordinate System of 1983, CCS83, Zone III, coordinate of Northing = 2115136.166, Easting = 6052732.398, as shown on the Record of Survey of the port area of the City of Oakland, R/S No. 1847, filed for record on November 8, 2004 in Book 29 of Records of Survey at pages 23 through 26, Alameda County Records, State of California;

thence North 82°51'11" West, 544.09 feet;

thence South 76°31'20" East, 683.45 feet;

thence South 61°43'52" East, 262.27 feet;

thence South 55°12'41" East, 61.58 feet to the beginning of a non-tangent curve to the left, from which point a radial line, from the curve to the radius point, bears South 28°16'02" West;

thence along said curve having a radius of 15.00 feet, through a central angle of 69°05'43" and an arc length of 18.09 feet;

thence South 49°10'19" West, 32.66 feet to the TRUE POINT OF BEGINNING;

thence South 40°49'41" East, 248.00 feet;

thence South 49°10'19" West, 625.00 feet;

thence North 40°49'41" West, 50.00 feet;

thence South 49°10'19" West, 32.00 feet:

thence North 40°49'41" West, 198.00 feet;

thence North 49°10'19" East, 200.00 feet to the southwesterly line of the land described in that certain Grant Deed recorded on December 13, 1979 as Document Number 79-252704, Official Records Alameda County;

thence along last said southwesterly line, South 40°49'41" East 116.56 feet, to the most southerly corner of said land described in said Document Number 79-252704;

thence along the southeasterly line of said land described in said Document Number 79-252704 and the southeasterly line of the parcel described as "(B)" in the Quitclaim Deed to Fred H. Slater and Virginia Slater, recorded on January 18, 1946 in Book 4832 of Official Records at page 53, Alameda County Records, North 49°10'19" East 160.00 feet to the most easterly corner of said parcel "(B)";

thence along the northeasterly line of said parcel "(B)", North 40°49'41" West, 116.56 feet:

thence North 49°10'19" East, 297.00 feet to the TRUE POINT OF BEGINNING.

Containing an area of 142,687 square feet or 3.28 acres, more or less.

Basis of Bearings: California Coordinate System of 1983 (CCS83), Epóch 1986, Zone 3. Held record CCS83 coordinate Northing = 2115136.166, Easting = 6052732.398, at point "SHIP", and the calculated bearing South 72°09'16" East to point "H133" having CCS83 coordinate Northing = 2114243.395, Easting = 6055505.473. The two monuments, "SHIP" and "H133" are shown on the Record of Survey of the port area of the City of Oakland, R/S No. 1847, filed for record on November 8, 2004 in Book 29 of Records of Survey at pages 23 through 26, Alameda County Records, State of California. All distances are ground distances. To obtain grid distances, multiply ground distances shown by 0.9999293.

This description was prepared by me or under my direction in conformance with the requirements of the Land Surveyor's Act.

Alex Calder, PLS 8863

Slee Cole

August 28, 2017 Dated

**END OF DESCRIPTION** 

# EXHIBIT A-2 LEGAL DESCRIPTION OF THE OPEN SPACE PARCELS

[See attached.]

#### LAND DESCRIPTION

#### OPEN SPACE PROPERTY

Those certain parcels of land situate in the City of Oakland, County of Alameda, State of California and being more particularly described as follows:

#### Parcel 1 (T/W)

A parcel of filled tide, tide and submerged land in the bed of San Antonio Estuary and a portion of land in Rancho San Antonio as located by the U.S. Surveyor General, approved October 1871 by the U.S. District Court said parcel situate in the City of Oakland, County of Alameda, State of California and being more particularly described as follows:

**BEGINNING** at Monument "H133" having California Coordinate System of 1983, CCS83, Zone III, coordinate of Northing = 2114243.395, Easting = 6055505.473, as shown on the Record of Survey of the port area of the City of Oakland, R/S No. 1847, filed for record on November 8, 2004 in Book 29 of Records of Survey at pages 23 through 26, Alameda County Records, State of California;

thence North 78°53'23" West, 366.53 feet to the intersection of the northwesterly line of Homewood Suites Lease Boundary, as said boundary is described in that certain lease between the Port of Oakland and JBN Lodging, recorded on January 2, 1997 as Document Number 97000487, Alameda County Records, with the southerly line of the Embarcadero, as said Embarcadero is shown on said record of survey;

thence along last said northwesterly line of Homewood Suites Lease Boundary, South 65°32'30" West, 36.61 feet to the TRUE POINT OF BEGINNING;

thence continuing along said line and its southwesterly prolongation, South 65°32'30" West, 328.52 feet;

thence South 26°30'11" West, 208.87 feet;

thence South 67°12'12" West, 242.09 feet:

thence South 65°40'44" West, 503.12 feet;

thence South 73°29'06" West, 317.84 feet:

thence South 88°11'55" West, 188.99 feet;

thence North 89°38'27" West, 218.96 feet;

thence North 61°40'04" West, 481.14 feet;

thence North 28°43'59" East, 173.04 feet:

thence North 40°49'41" West, 71.80 feet;

thence North 49°10'19" East, 673.87 feet;

thence North 40°49'41" West, 240.00 feet;

thence South 49°10'19" West, 675.00 feet;

thence South 65°54'30" West, 28.68 feet;

thence South 62°29'58" West, 20.70 feet;

thence South 55°10'57" West, 146.59 feet;

thence North 80°40'53" West, 76.80 feet to the beginning of a tangent curve to the left;

thence along said curve having a radius of 92.97 feet, through a central angle of 38°20'45" and an arc length of 62.22 feet;

thence South 60°58'22" West, 68.30 feet to the beginning of a tangent curve to the right;

thence along said curve having a radius of 146.77 feet, through a central angle of 117°22'03" and an arc length of 300.65 feet;

thence North 12°51'29" East, 69.26 feet;

thence North 9°08'32" West, 32.90 feet to the southwesterly line of the lands of Silveira, as said lands are described in that certain Grant Deed recorded on November 3, 1967 in Reel 2068 at image 141, Alameda County Records;

thence along last said southwesterly line, South 46°34'41" East, 90.57 feet to the most southerly corner of said lands described in last said deed;

thence along the southeasterly line of last said lands, North 49°10'19" East, 44.02 feet:

thence South 40°49'41" East, 53.00 feet to the beginning of a tangent curve to

the left:

thence along said curve having a radius of 51.00 feet, through a central angle of 180°00'00" and an arc length of 160.22 feet;

thence North 40°49'41" West, 1.00 feet;

thence North 49°10'19" East, 235.41 feet;

thence South 40°49'41" East, 196.00 feet;

thence North 49°10'19" East, 32.00 feet;

thence South 40°49'41" East, 50.00 feet;

thence North 49°10'19" East, 625.00 feet;

thence North 40°49'41" West, 248.00 feet;

thence North 49°10'19" East, 32.66 feet to the beginning of a tangent curve to the right;

thence along said curve having a radius of 15.00 feet, through a central angle of 69°05'43" and an arc length of 18.09 feet;

thence South 61°43'58" East, 68.53 feet to the beginning of a tangent curve to the left:

thence along said curve having a radius of 1,992.00 feet, through a central angle of 9°12'42" and an arc length of 320.26 feet to a point of reverse curvature;

thence along said curve having a radius of 15.00 feet, through a central angle of 88°43'49" and an arc length of 23.23 feet;

thence South 17°47'09" West, 48.55 feet to the beginning of a tangent curve to the left;

thence along said curve having a radius of 75.00 feet, through a central angle of 42°14'39" and an arc length of 55.30 feet;

thence South 24°27'30" East, 142.89 feet;

thence South 49°10'19" West, 690.00 feet;

thence South 40°49'41" East, 196.50 feet:

thence North 65°32'30" East, 142.44 feet;

thence South 24°27'30" East, 12.00 feet to the beginning of a non-tangent curve to the left, from which point a radial line, from the curve to the radius point, bears South 24°27'30" East;

thence along said curve having a radius of 73.00 feet, through a central angle of 128°00'00" and an arc length of 163.08 feet;

thence South 62°27'30" East, 351.97 feet;

thence North 65°32'30" East, 1,284.52 feet;

thence North 21°56'23" East, 127.14 feet to the beginning of a tangent curve to the right;

thence along said curve having a radius of 15.00 feet, through a central angle of 75°08'56" and an arc length of 19.67 feet to a point of reverse curvature;

thence along said curve having a radius of 545.00 feet, through a central angle of 11°30'02" and an arc length of 109.39 feet;

thence North 85°35'17" East, 149.96 feet to the beginning of a tangent curve to the right;

thence along said curve having a radius of 398.00 feet, through a central angle of 3°18'25" and an arc length of 22.97 feet to the **TRUE POINT OF BEGINNING**, containing an area of 564,525 square feet or 12.96 acres, more or less.

#### Parcel 2 (T/Y)

A parcel of filled tide, tide and submerged land in the bed of San Antonio Estuary and a portion of land in Rancho San Antonio as located by the U.S. Surveyor General, approved October 1871 by the U.S. District Court said parcel situate in the City of Oakland, County of Alameda, State of California and being more particularly described as follows:

**BEGINNING** at Monument "SHIP" having California Coordinate System of 1983, CCS83, Zone III, coordinate of Northing = 2115136.166, Easting = 6052732.398, as shown on the Record of Survey of the port area of the City of Oakland, R/S No. 1847, filed for record on November 8, 2004 in Book 29 of Records of Survey at pages 23 through 26, Alameda County Records, State of California;

thence North 82°51'11" West, 544.09 feet;

thence North 76°31'20" West, 258.45 feet to the beginning of a tangent curve to the right;

thence along said curve having a radius of 9,532.63 feet, through a central angle of 00°39'15" and an arc length of 108.84 feet to the TRUE POINT OF BEGINNING:

thence South 14°07'55" West, 18.98 feet;

thence North 88°42'49" West, 81.79 feet;

thence South 32°45'50" West, 50.04 feet:

thence South 35°54'12" West, 102.54 feet;

thence South 50°56'18" West, 176.73 feet;

thence South 72°16'27" West, 119.77 feet;

thence South 26°52'39" West, 28.71 feet;

thence North 62°36'54" West, 28.62 feet;

thence South 27°26'23" West, 102.54 feet;

thence North 62°34'50" West, 39.95 feet;

thence South 27°23'42" West, 304.64 feet;

thence North 73°21'04" West, 424.79 feet;

thence North 62°35'11" West, 62.33 feet to a point on the southwesterly prolongation of the southeasterly line of Tract 4391, as said tract is shown on that certain map entitled "TRACT 4391 FOR CONDOMINIUM PURPOSES", filed for record on October 30, 1980, in Book 122 of Maps at pages 60 and 61, Alameda County Records;

thence northeasterly along last said southwesterly prolongation and along last said southeasterly line, North 27°24'49" East, 435.62 feet;

thence South 62°35'11" East, 301.35 feet;

thence North 27°24'49" East, 427.29 feet to the beginning of a tangent curve to the left;

thence along said curve having a radius of 15.00 feet, through a central angle of 98°45'10" and an arc length of 25.85 feet;

thence South 71°20'21" East, 112.88 feet;

thence South 51°44'16" West, 14.03 feet to the beginning of a non-tangent curve to the left, from which point a radial line, from the curve to the radius point, bears North 16°36'09" East;

thence along said curve having a radius of 9,532.63 feet, through a central angle of 2°28'14" and an arc length of 411.04 feet to the TRUE POINT OF BEGINNING, containing an area of 359,584 square feet or 8.25 acres, more or less.

#### Parcel 3 (T/Z)

A parcel of filled tide, tide and submerged land in the bed of San Antonio Estuary and a portion of land in Rancho San Antonio as located by the U.S. Surveyor General, approved October 1871 by the U.S. District Court said parcel situate in the City of Oakland, County of Alameda, State of California and being more particularly described as follows:

**BEGINNING** at Monument "SHIP" having California Coordinate System of 1983, CCS83, Zone III, coordinate of Northing = 2115136.166, Easting = 6052732.398, as shown on the Record of Survey of the port area of the City of Oakland, R/S No. 1847, filed for record on November 8, 2004 in Book 29 of Records of Survey at pages 23 through 26, Alameda County Records, State of California;

thence North 82°51'11" West, 544.09 feet to the TRUE POINT OF BEGINNING;

thence South 76°31'20" East, 295.07 feet to the beginning of a non-tangent curve to the right, from which point a radial line, from the curve to the radius point, bears South 59°41'43" West;

thence along said curve having a radius of 30.00 feet, through a central angle of 56°28'55" and an arc length of 29.57 feet;

thence South 26°10'38" West, 35.39 feet;

thence South 49°10'19" West, 205.96 feet to the beginning of a non-tangent curve to the left, from which point a radial line, from the curve to the radius point, bears South 41°33'29" West;

thence along said curve having a radius of 40.00 feet, through a central angle of

262°23'10" and an arc length of 183.18 feet;

thence South 40°49'41" East, 23.30 feet;

thence South 49°10'19" West, 67.71 feet;

thence South 40°49'41" East, 208.00 feet;

thence North 49°10'19" East, 555.00 feet;

thence North 40°49'41" West, 39.73 feet to the beginning of a non-tangent curve to the right, from which point a radial line, from the curve to the radius point, bears South 15°57'47" West;

thence southeasterly along said curve having a radius of 512.00 feet, through a central angle of 08°54'37" and an arc length of 79.62 feet;

thence South 49°10'19" West, 655.33 feet;

thence South 40°49'41" East, 23.60 feet;

thence South 49°10'19" West, 268.67 feet;

thence North 9°08'32" West, 60.54 feet;

thence North 30°09'25" West, 129.33 feet;

thence North 34°14'40" East, 65.67 feet to the beginning of a non-tangent curve to the left, from which point a radial line, from the curve to the radius point, bears North 62°15'09" West;

thence along said curve having a radius of 119.81 feet, through a central angle of 124°39'57" and an arc length of 260.69 feet;

thence South 69°36'27" West, 91.23 feet;

thence South 59°44'47" West, 42.53 feet;

thence North 37°46'31" West, 142.15 feet;

thence North 22°49'03" East, 149.66 feet;

thence North 45°41'32" East, 191.87 feet;

thence North 44°32'05" East, 54.58 feet:

thence North 76°51'25" East, 109.64 feet;

thence North 80°40'23" East, 26.50 feet to the **TRUE POINT OF BEGINNING**, containing an area of 265,285 square feet or 6.09 acres, more or less.

#### Parcel 9 (P/N)

A parcel of land in Rancho San Antonio as located by the U.S. Surveyor General, approved October 4, 1871 by the U.S. District Court said parcel situate in the City of Oakland, County of Alameda, State of California and being more particularly described as follows:

**BEGINNING** at Monument "SHIP" having California Coordinate System of 1983, CCS83, Zone III, coordinate of Northing = 2115136.166, Easting = 6052732.398, as shown on the Record of Survey of the port area of the City of Oakland, R/S No. 1847, filed for record on November 8, 2004 in Book 29 of Records of Survey at pages 23 through 26, Alameda County Records, State of California;

thence North 82°51'11" West, 544.09 feet;

thence North 76°31'20" West, 258.45 feet to the beginning of a tangent curve to the right;

thence along said curve having a radius of 9,532.63 feet, through a central angle of 3°07'29" and an arc length of 519.88 feet;

thence North 51°44'16" East, 14.03 feet;

thence North 71°20'21" West, 112.88 feet to the TRUE POINT OF BEGINNING;

thence North 71°20'21" West, 122.15 feet to the beginning of a tangent curve to the left;

thence along said curve having a radius of 200.00 feet, through a central angle of 42°30'25" and an arc length of 148.38 feet;

thence South 66°09'14" West, 60.37 feet to the northeasterly projection of the southeasterly line of Tract 4391, as said tract is shown on that certain map entitled "TRACT 4391 FOR CONDOMINIUM PURPOSES", filed for record on October 30, 1980, in Book 122 of Maps at pages 60 and 61, Alameda County Records;

thence along said northeasterly projection and said line, South 27°24'49" West, 303.93 feet;

thence South 62°35'11" East, 301.35 feet;

thence North 27°24'49" East, 427.29 feet to the beginning of a tangent curve to the left;

thence along said curve having a radius of 15.00 feet, through a central angle of 98°45'10" and an arc length of 25.85 feet to the **TRUE POINT OF BEGINNING**, containing an area of 122,169 square feet or 2.80 acres, more or less.

Basis of Bearings: All bearings shown on this survey are based on upon the California Coordinate System of 1983 (CCS83), Epoch 1986, Zone III. Held record CCS83 coordinate Northing = 2115136.166, Easting = 6052732.398, at point "SHIP", and the calculated bearing South 72°09'16" East to point "H133" having CCS83 coordinate Northing = 2114243.395, Easting = 6055505.473. The two monuments, "SHIP" and "H133" are shown on the Record of Survey of the port area of the City of Oakland, R/S No. 1847, filed for record on November 8, 2004 in Book 29 of Records of Survey at pages 23 through 26, Alameda County Records, State of California. All distances ground distances. To obtain grid distances, multiply ground distances shown by 0,9999293.

This description was prepared by me or under my direction in conformance with the requirements of the Land Surveyor's Act.



Sly Cold

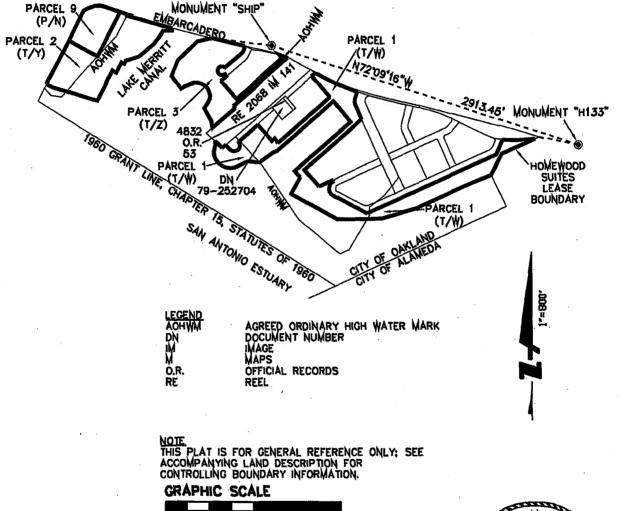
Alex Calder, P.L.S. 8863

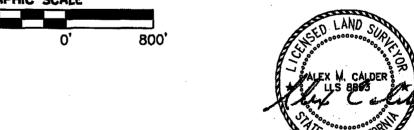
12/20/16

Dated

**END OF DESCRIPTION** 

#### OPEN SPACE PARCELS







255 SHORELINE DR SUITE 200 REDWOOD CITY, CA 94065 650-482-6300 650-482-6399 (FAX)

800

Subject EXHIBIT B PLAT TO ACCOMPANY
LEGAL DESCRIPTION
Job No. 20130175-30
By DJ Date 12/19/16 Chkd.
SHEET 1 OF 1

# EXHIBIT A-3 LEGAL DESCRIPTION OF THE FPD DEVELOPMENT PARCELS

That certain real property located in the City of Oakland, County of Alameda and State of California more particularly described as follows:

Parcels B and C as shown on Tract Map No. 7621, filed on June 2, 2015, in Book 331 of Maps, at Pages 81-86, as Series No. 2015-152281 in the Official Records of Alameda County.

# EXHIBIT A-4 LAND DESCRIPTION CITY DEVELOPMENT PARCELS

Three parcels of land situate in the City of Oakland, County of Alameda, State of California, and being more particularly described as follows:

#### PARCEL 1

All of Parcel A as shown on Tract Map No. 7621, filed June 2, 2015, in Book 331 of Maps, at pages 81 – 86, Official Records of said County.

Containing an area of 100,517 square feet or 2.31 acres, more or less.

#### PARCEL 2 (F, DOCUMENT NUMBER 2014-192520)

All that land situate in the City of Oakland, County of Alameda, State of California being a portion of Parcel 3 (S/B2) as said parcel is described in that certain State of California Patent and Trust Termination recorded on June 10, 2013 as Document Number 2013203239, Official Records of Alameda County, and a portion of Parcel 4 (P/B1) as said parcel is described in that certain Grant Deed recorded on June 10, 2013 as Document Number 2013203240, Official Records of Alameda County, State of California and being more particularly described as follows:

**BEGINNING** at Monument "H133" having California Coordinate System of 1983, CCS83, Zone III, coordinate of Northing = 2114243.395, Easting = 6055505.473, as shown on the Record of Survey of the port area of the City of Oakland, R/S No. 1847, filed for record on November 8, 2004 in Book 29 of Records of Survey at pages 23 through 26, Alameda County Records, State of California;

thence North 78°53'23" West, 366.53 feet;

thence South 65°32'30" West, 36.61 feet to the beginning of a non-tangent curve to the left, from which point a radial line, from the curve to the radius point, bears South 1°06'18" East;

thence along said curve having a radius of 398.00 feet, through a central angle of 3°18'25" and an arc length of 22.97 feet;

thence South 85°35'17" West, 149.96 feet to the beginning of a tangent curve to the right;

thence along said curve having a radius of 545.00 feet, through a central angle of 30°04'45" and an arc length of 286.11 feet;

thence North 64°19'58" West, 337.37 feet to a point on the northeasterly line of Parcel 3 (S/B2) and the **TRUE POINT OF BEGINNING**;

thence along the northeasterly line of said Parcel 3 (S/B2), North 64°19'58" West, 0.77 feet to the beginning of a tangent curve to the left;

thence continuing along last said line, along said curve having a radius of 972.00 feet, through a central angle of 12°11'41" and an arc length of 206.88 feet;

thence continuing along the northerly line of said Parcel 3 (S/B2), North 76°31'39" West, 90.54 feet to the common line between, filled tide and submerged land in the historic bed of San Antonio Estuary, and Rancho San Antonio as located by the U.S. Surveyor General, approved October 4, 1871 by the U.S. District Court, and the northwest corner of said Parcel 3 (S/B2) and the northeast corner of said Parcel 4 (P/B1);

thence along the northerly line of said Parcel 4 (P/B1), North 76°31'39" West, 62.271 feet:

thence leaving last said northerly line, South 14°49'55" West, 166.44 feet to the beginning of a tangent curve to the left;

thence along said curve having a radius of 70.00 feet, through a central angle of 39°18'05" and an arc length of 48.02 feet;

thence South 24°28'10" East, 121,14 feet;

thence North 65°32'30" East, 99.13 feet to the common line between, filled tide and submerged land in the historic bed of San Antonio Estuary, and Rancho San Antonio as located by the U.S. Surveyor General, approved October 4, 1871 by the U.S. District Court, being the common line between said Parcel 3 (S/B2) and said Parcel 4 (P/B1);

thence leaving last said common line, North 65°32'30" East, 98.52 feet to an angle point in the easterly line of said Parcel 3 (S/B2);

thence along the easterly line of said Parcel 3 (S/B2), North 65°32'30" East, 110.11 feet; to the beginning of a tangent curve to the left;

thence continuing along last said easterly line, along said curve having a radius of 70.00 feet, through a central angle 24°52′28″, and an arc length of 30.39 feet;

thence continuing along last said easterly line, North 40°40'02" East, 52.07 feet to the beginning of a tangent curve to the left;

thence continuing along last said easterly line and the northeasterly line of said Parcel 3 (S/B2), along said curve having a radius of 18.00 feet, through a central angel of 105°00'00", and an arc length of 32.99 feet to the **TRUE POINT OF BEGINNING**.

Containing an area of 1.73 acres or 75,306 square feet, more or less.

#### PARCEL 3 (T. DOCUMENT NUMBER 2014-192520)

All that land situate in the City of Oakland, County of Alameda, State of California being a portion of Parcel 4 (P/B1) as said parcel is described in that certain Grant Deed recorded on June 10, 2013 as Document Number 2013203240, Official Records of Alameda County, State of California and being more particularly described as follows:

BEGINNING at Monument "H133" having California Coordinate System of 1983, CCS83, Zone III, coordinate of Northing = 2114243.395, Easting = 6055505.473, as shown on the Record of Survey of the port area of the City of Oakland, R/S No. 1847, filed for record on November 8, 2004 in Book 29 of Records of Survey at pages 23 through 26, Alameda County Records, State of California;

thence North 78°53'23" West, 366.53 feet;

thence South 65°32'30" West, 36.61 feet to the beginning of a non-tangent curve to the left, from which point a radial line, from the curve to the radius point, bears South 1°06'18" East;

thence along said curve having a radius of 398.00 feet, through a central angle of 3°18'25" and an arc length of 22.97 feet;

thence South 85°35'17" West, 149.96 feet to the beginning of a tangent curve to the right;

thence along said curve having a radius of 545.00 feet, through a central angle of 30°04'45" and an arc length of 286.11 feet;

thence North 64°19'58" West, 337.37 feet to a point on the northeasterly line of Parcel 3 (S/B2):

thence along the northeasterly line of said Parcel 3 (S/B2), North 64°19'58" West, 0.77 feet to the beginning of a tangent curve to the left;

thence continuing along last said line, along said curve having a radius of 972.00 feet, through a central angle of 12°11'41" and an arc length of 206.88 feet;

thence continuing along the northerly line of said Parcel 3 (S/B2), North 76°31'39" West, 90.54 feet to the common line between, filled tide and submerged land in the historic bed of San Antonio Estuary, and Rancho San Antonio as located by the U.S. Surveyor General, approved October 4, 1871 by the U.S. District Court, and the northwest corner of said Parcel 3 (S/B2) and the northeast corner of said Parcel 4 (P/B1);

thence along the northerly line of said Parcel 4 (P/B1), North 76°31'39" West, 62.271 feet to the TRUE POINT OF BEGINNING;

thence leaving last said northerly line, South 14°49'55" West, 166.44 feet to the

beginning of a tangent curve to the left;

thence along said curve having a radius of 70.00 feet, through a central angle of 39°18'05" and an arc length of 48.02 feet;

thence South 24°28'10" East, 121.14 feet;

thence South 65°32'30" West, 60.00 feet;

thence North 24°28'10" West, 121.13 feet to the beginning of a tangent curve to the right;

thence along said curve having a radius of 130.00 feet, through a central angle of 39°18'05" and an arc length of 89.17 feet;

thence North 14°49'55" East, 165.02 feet to the northerly line of said Parcel 4 (P/B1).

thence along last said northerly line, South 76°31'39" East, 60.017 feet to the TRUE POINT OF BEGINNING.

Containing an area of 0.49 acres or 21,328 square feet, more or less.

Basis of Bearings: California Coordinate System of 1983 (CCS83), Epoch 1986, Zone 3. Held record CCS83 coordinate Northing = 2115136.166, Easting = 6052732.398, at point "SHIP", and the calculated bearing South 72°09'16" East to point "H133" having CCS83 coordinate Northing = 2114243.395, Easting = 6055505.473. The two monuments, "SHIP" and "H133" are shown on the Record of Survey of the port area of the City of Oakland, R/S No. 1847, filed for record on November 8, 2004 in Book 29 of Records of Survey at pages 23 through 26, Alameda County Records, State of California. All distances are ground distances. To obtain grid distances, multiply ground distances shown by 0.9999293.

This description was prepared by me or under my direction in conformance with the requirements of the Land Surveyor's Act.

Alex Calder, PLS 8863

Clu Colil

<u>August 28, 2017</u> Dated

**END OF DESCRIPTION** 

#### **EXHIBIT B**

#### CITY OF OAKLAND COMMUNITY FACILITIES DISTRICT NO. 2017-1 (BROOKLYN BASIN PUBLIC SERVICES)

#### DESCRIPTION OF SERVICES TO BE FINANCED BY THE CFD

#### **Services**

The services to be funded, in whole or in part, by the City of Oakland Community Facilities District No. 2017-1 (Brooklyn Basin Public Services) ("CFD" or "District") include the full cost of all direct and incidental costs related to providing public services and maintenance, operation, repair, or replacement of certain public infrastructure within the District. More specifically, the services may include, but are not limited to: (i) maintenance, repair, and replacement of parks and landscaping in public areas and in the public right of way along public streets, including, but not limited to, irrigation, tree trimming, mowing, hardscape, sidewalk, and related maintenance of equipment specific to the Brooklyn Basin facilities, and vegetation maintenance and control; (ii) operation and maintenance of street lights, street furniture, and other appurtenances; (iii) storm protection services, including, but not limited to, the operation and maintenance, repair, and replacement of storm drainage systems that are reasonably necessary for the storm water management, treatment and mitigation requirements for the District (storm water management expressly excludes gravity flow conveyance improvements (pipes, catch basins, etc.)); (iv) annual inspection and reporting obligations associated with the parks, open space areas, public rights-of-way and ground water monitoring wells as required by the applicable operations and maintenance plan and (v) any other public services authorized to be funded under Section 53313 of the California Government Code that are also stipulated as maintenance obligations pursuant to the Development Agreement dated as of August 24, 2006, as amended from time to time, relating to the Brooklyn Basin project and recorded against all of the real property covered thereby.

The CFD may fund any of the following related to the services described in the preceding paragraph: (i) obtaining, constructing, furnishing, operating, maintaining, repairing, replacing, and environmental monitoring of equipment, apparatus, or facilities related to providing the services and/or equipment, apparatus, facilities, or fixtures in areas to be maintained; (ii) paying the salaries and benefits, or consultant fees, of personnel necessary or convenient to provide the services; (iii) payment of insurance costs and other related expenses; (iv) the provision of reserves for deposit in a reserve fund to be used for repairs and replacements, particularly including decks and pilings associates with piers and marinas, the funds in which shall be used solely for repairs and replacement; and (v) administrative and incidental expenses, as described below. The services to be financed by the CFD are in addition to those provided in the territory of the CFD before the date of formation of the CFD and will not supplant services already available within that territory when the CFD is created.

#### Administrative Expenses

The administrative expenses to be funded by the CFD include the full cost of direct and indirect expenses incurred by the City of Oakland ("City") in carrying out its duties with respect to the CFD including, but not limited to: (i) the levy and collection of the special taxes; (ii) the fees and expenses of attorneys; (iii) any fees of the County of Alameda related to the CFD or the collection of special taxes; (iv) an allocable share of the salaries and benefits of any City staff, or consultant fees, directly related thereto and a proportionate amount of the City's general administrative overhead related thereto; (v) any amounts paid by the City with respect to the CFD or the services authorized to be financed by the CFD; (vi) expenses incurred by the City in undertaking action to foreclose on properties for which the payment of special taxes is delinquent; and (vii) all other costs and expenses of the City in any way related to the CFD.

#### Other

The incidental expenses that may be funded by the CFD include, in addition to the administrative expenses identified above, the payment or reimbursement to the CFD of the full cost of expenses associated with the establishment and ongoing administration of the CFD.

#### **EXHIBIT B**

#### CITY OF OAKLAND COMMUNITY FACILITIES DISTRICT NO. 2017-1 (BROOKLYN BASIN PUBLIC SERVICES)

#### DESCRIPTION OF SERVICES TO BE FINANCED BY THE CFD

#### **Services**

The services to be funded, in whole or in part, by the City of Oakland Community Facilities District No. 2017-1 (Brooklyn Basin Public Services) ("CFD" or "District") include the full cost of all direct and incidental costs related to providing public services and maintenance, operation, repair, or replacement of certain public infrastructure within the District. More specifically, the services may include, but are not be-limited to: (i) maintenance, repair, and replacement of parks and landscaping in public areas and in the public right of way along public streets, including, but not limited to, irrigation, tree trimming, mowing, hardscape, sidewalk, and related maintenance of equipment specific to the Brooklyn Basin facilities, and vegetation maintenance and control; (ii) operation and maintenance of street lights, street furniture, and other appurtenances; (iii) storm protection services, including, but not limited to, the operation and maintenance, repair, and replacement of storm drainage systems that are reasonably necessary for the storm water management, treatment and mitigation requirements for the District (storm water management expressly excludes gravity flow conveyance improvements (pipes, catch basins, etc.)); (iv) annual inspection and reporting obligations associated with the parks, open space areas, public rights-of-way and ground water monitoring wells as required by the applicable operations and maintenance plan and (v) any other public services authorized to be funded under Section 53313 of the California Government Code that are also stipulated as maintenance obligations pursuant to the Development Agreement dated as of August 24, 2006, as amended from time to time, relating to the Brooklyn Basin project and recorded against all of the real property covered thereby.

The CFD may fund any of the following related to the services described in the preceding paragraph: (i) obtaining, constructing, furnishing, operating, maintaining, repairing, replacing, and environmental monitoring of equipment, apparatus, or facilities related to providing the services and/or equipment, apparatus, facilities, or fixtures in areas to be maintained; (ii) paying the salaries and benefits, or consultant fees, of personnel necessary or convenient to provide the services; (iii) payment of insurance costs and other related expenses; (iv) the provision of reserves for deposit in a reserve fund to be used for repairs and replacements, particularly including decks and pilings associates with piers and marinas, the funds in which shall be used solely for repairs and replacement; and (v) administrative and incidental expenses, as described below. The services to be financed by the CFD are in addition to those provided in the territory of the CFD before the date of formation of the CFD and will not supplant services already available within that territory when the CFD is created.

#### **Administrative Expenses**

The administrative expenses to be funded by the CFD include the full cost of direct and indirect expenses incurred by the City of Oakland ("City") in carrying out its duties with respect to the CFD including, but not limited to: (i) the levy and collection of the special taxes; (ii) the fees and expenses of attorneys; (iii) any fees of the County of Alameda related to the CFD or the collection of special taxes; (iv) an allocable share of the salaries and benefits of any City staff, or consultant fees, directly related thereto and a proportionate amount of the City's general administrative overhead related thereto; (v) any amounts paid by the City with respect to the CFD or the services authorized to be financed by the CFD; (vi) expenses incurred by the City in undertaking action to foreclose on properties for which the payment of special taxes is delinquent; and (vii) all other costs and expenses of the City in any way related to the CFD.

#### **Other**

The incidental expenses that may be funded by the CFD include, in addition to the administrative expenses identified above, the payment or reimbursement to the CFD of the full cost of expenses associated with the establishment and ongoing administration of the CFD.

# Exhibit 7

**Estoppel Certificate** 

### Zarsion OHP I, LLC

#### **ESTOPPEL CERTIFICATE**

April 13, 2015

City of Oakland One Frank Ogawa Plaza Oakland, CA 94612

Re: Brooklyn Basin

Ladies and Gentlemen:

Reference is made herein to that certain Development Agreement dated as of August 24, 2006, by and between the City of Oakland, as an original party and successor to the Redevelopment Agency of the City of Oakland pursuant to California Health and Safety Code Section 34176 (the "City"), and Zarsion-OHP I, LLC, as successor-by-assignment to Oakland Harbor Partners, LLC ("ZOHP"), and recorded in the Official Records of Alameda County, California, on August 30, 2006, as Instrument No. 2006-331819, as amended by that First Administrative Amendment to Development Agreement dated August 28, 2014, by and between the City and ZOHP (as amended, the "Development Agreement"). The Development Agreement pertains to the Brooklyn Basin development project (the "Project"), also known as Oak to Ninth, as described in the Development Agreement.

Reference is also made to those Conditions of Approval for the Project approved by the City on August 24, 2006 (the "Conditions of Approval").

The Development Agreement and the Conditions of Approval contemplate that certain park facilities, open space, right of way improvements, and other public improvements (collectively, the "Public Improvements") will be constructed as part of the Project by ZOHP at its sole expense (subject to financing mechanisms available pursuant to the Development Agreement). The Development Agreement and Conditions of Approval provide for the formation of a Community Facilities District (the "CFD") or "or other similar financing mechanism acceptable to the City" ("Alternate Funding Mechanism") to finance the cost of maintaining the Public Improvements and providing other services, as more particularly described in Exhibit A, attached hereto ("Maintenance Obligation"). Condition of Approval No. 38 provides that, prior to or at the time of approval of the first final map for the Project, the CFD or similar financing mechanism must be "fully operational."

The City is in the midst of conducting the procedural prerequisites for the formation of the CFD. The City and ZOHP expect the proposed CFD to go before the City Council for consideration of adoption in or around the second quarter of 2015.

Alameda County Superior Court seeking to validate the City's action with respect to the formation of the CFD (the "Validation Action").

ZOHP filed an application with the City for the first final map for the Project on July 24, 2014 (the "Final Map"). The City is prepared to issue the Final Map prior to the establishment of the CFD or Alternate Funding Mechanism and, if appropriate, resolution of the Validation Action, contingent on ZOHP's execution of this Estoppel Certificate for the benefit of the City.

The undersigned on behalf of ZOHP hereby acknowledges, represents, warrants and/or agrees to and with the City as follows:

- 1. Under the Development Agreement and the Conditions of Approval, ZOHP has sole financial responsibility to fund the costs and expenses related to formation of a CFD or Alternate Funding Mechanism that will be responsible for funding the Maintenance Obligation.
- 2. Further, under the Development Agreement and the Conditions of Approval, ZOHP and the City have the responsibility to establish a CFD or Alternate Funding Mechanism with a budget sufficient to carry out all of the Maintenance Obligations required for the Public Improvements (the "Required Budget"). If the parties subsequently approve a budget for the Maintenance Obligations, such budget shall be the Required Budget.
- 3. Should the City Council not vote to establish the CFD (as permitted under the Development Agreement) or should the Validation Action fail to sustain formation of the CFD, or should the CFD formation be otherwise rescinded by a court of law, ZOHP shall work with the City, at ZOHP's cost, to rectify any legal deficiency with regard to the establishment of the CFD formation.
- 4. Should the parties agree to pursue an Alternate Funding Mechanism, ZOHP shall be solely responsible costs associated with funding such Alternative Funding Mechanism.
- 5. In any event, as consideration for the City's agreement to approve the Final Map prior to the establishment/formation of the CFD or Alternate Funding Mechanism, should the CFD or an Alternative Funding Mechanism not be formed or validated for any reason, ZOHP, as well as its successor owners to portions of the Property pursuant to Section 6, shall be responsible for funding the cost of the Maintenance Obligations pursuant to the Required Budget, notwithstanding the lack of any City-established financing mechanism (the "Funding Obligation"). Notwithstanding Section 6, ZOHP is solely responsible for any Funding Obligation amounts not paid by any successor owner in excess of such owner's pro rata share. The City is approving the Final Map in reliance on this Estoppel Certificate and the assurance by ZOHP contained herein.

- 6. The City and ZOHP recognize that ZOHP may sell portions of the Project as development continues. ZOHP hereby agrees that the Funding Obligation shall run with the land as an obligation under the Development Agreement as follows: each successor owner of a portion of the Property shall be obligated to pay its pro rata share of the Funding Obligation, which share shall be equal to the following: [(the number of equivalent dwelling units allocated to the portion of the Property owned by such successor owner divided by 2,880) multiplied by \$56.00]. ZOHP shall be jointly and severally liable with each successor owner for the payment of such successor owner's pro rata share of the Funding Obligation (however, the successor owners shall not be liable for any amounts in excess of their pro rata share). The foregoing obligations shall be memorialized in the applicable Assumption Agreement (as defined in the Development Agreement) executed in conjunction with a transfer to a successor owner.
- 7. Notwithstanding the provisions of the Development Agreement to the contrary, transfers to Exempt Transferees prior to the expiration of this Estoppel Certificate shall require the City's prior consent for the sole purpose of confirming that the Assumption Agreement contains the language required by Section 6 above.
- 8. In the event of any conflict between the terms and provisions of this Estoppel Certificate and the terms and provisions of either the Development Agreement or the Conditions of Approval, the terms and provisions set forth in this Estoppel Certificate shall control.
- 9. Subject to the terms of Section 6 above, the terms of this Estoppel Certificate shall bind ZOHP's successors and assigns and shall run to the benefit of the City's successors and assigns.
- 10. This Estoppel Certificate shall terminate upon the valid formation and validation of the CFD or an Alternate Funding Mechanism.
- 11. Nothing in this Estoppel Certificate shall alter (i) ZOHP's rights or the City's obligations with respect to the formation of the CFD or Alternate Funding Mechanism, or (ii) ZOHP's and the City's rights and obligations with respect to the construction, dedication and acceptance of the Open Space.
- 12. Notwithstanding any legal authorities to the contrary concerning the doctrine of waiver and estoppel as applied to public entities, ZOHP acknowledges that the City is relying on the contents of this Estoppel Certificate and its execution hereof, and that in consideration of such material reliance, ZOHP agrees that it shall now and forever be estopped from denying the validity of this Estoppel Certificate, and it knowingly and expressly waives any claim or defense of estoppel in connection therewith.
- 13. The person executing this Estoppel Certificate on ZOHP's behalf represents and warrants that: (i) ZOHP is duly organized and existing, (ii) said person is duly authorized to execute and deliver this Estoppel Certificate on behalf of ZOHP, (iii) ZOHP has taken any and all action as may be required by law to bind ZOHP, and ZOHP

is formally bound, to the provisions of this Estoppel Certificate, and (iv) entering into this Estoppel Certificate does not violate any provision of any other agreement to which ZOHP is bound.

IN WITNESS WHEREOF, the undersigned has executed this Estoppel Certificate as of the date first written above.

ZARSION-OHP I, LLC, a California limited liability company

By: \_\_\_ Name:

Name: Millael

Individual

### Exhibit A

### Scope of Maintenance Obligations

[See attached]

### EXHIBIT F

### PARK AND OPEN SPACE MAINTENANCE GUIDELINES

#### flaintenance Guidelines for Landscape Planting

.andscai	

lanting type a					Anna Mainteir	neraoseinovines anti-		
		Sping 5	Summer		Selection of the same to the Specifications of		A STATE OF	
rees								
*lanting	×	×			All tree selections to be based upon sound branching structure, drought tolerance, low maintenance and salt tolerance criteria.	Remove and salvage tree stakes. Inspect tree ties and remove if they are girdling the trunk. Pruning shall follow the International Society of Arboriculture's Pruning Guidelines	If tree grates are specified, remove sections of tree grates that will interfere with tree brunk. Inspect tree fies and remove if they are girdling the trunk	If tree grates are specified, remove sections of tree grates that will interfere with tree trunk Inspect tree ties and remove if they are girdling the trunk
entifization		×	×	×	Do NOT use string trimmers to cut weeds around trees unless a tree trunk protector is installed	Prune lower branches that may potentially be hazardous.		
luich		X		Euc	alyptus species are to be av	oided.		
/eed Control	×	×	×	×	Trees shall be removed if determined to be a hazard by an Arboricultural Inspector of the City's PWA. Weed Control will follow the Cities Integrated Pest Management Guidelines	Initial training of the tree's structure shall be completed in the third year after planting		
est Control		×	×		Replace removed trees no later than November. Pest Control will follow the Cities Integrated Pest Management Guidelines			
ant Repair			·	X	Provide two bubblers per tree per City Standard. Restake as necessary.			
បរាធាត្វ	· x			· -	Stake with 'Reddy Tree Stakes' per City Standard.	Future pruning shall occur every three years for the first lifteen years and every five years thereafter.	·	

			-			·		•
'atering		×	x	x	Water twice weekly with between 5 and 10 gallons of water per tree between the beginning of April and November. Hand water first two years.			
spections	×	×	×	x	Inspections shall be performed by a Certified Arborist annually and followed by a detailed recommendations of maintenance report. If using ornamental gravel in tree wells replace backfill annually and abate weeds as necessary.			
		<u></u>		·	<u> </u>	<del></del>	<u> </u>	
aming a you					A September 2000 Annual Manual Company			
	i time	Spane			Section Character.	TE CENTER OF THE PERSON OF THE	12 T (2005)	
rubs	-							
anting	×	×				Prune back woody branches where this will improve the look	Prune back woody branches where this will improve the look of the	Replace shrubs that are thin and overly woody.
	·			·	select "burnout" shrubs that mature too quickly and get leggy. For median strips only use shurbs with good track record.	of the shrubs.	shrubs.	
rtilization		<b>x</b> ·	×	x		Selectively replace shrubs that have become overly woody.	Selectively replace shrubs that have become overly woody.	
ясh		x	•		Include 'Biobarrier II' weed control and 3" bark mutch all over planting areas. Do no! use where runoff may enter bodies of water.	Add mulch as necessary to maintain minimum 2" cover over Biobarrier.	Add mulch as necessary to maintain minimum 2" cover over Biobarrier.	

est Control		×	×		Pest Control will follow the Cities Integrated Pest Management Guidelines	Allow plact to develop it's	Never shear/dip or prune shrubs into balls or fight form. Allow plant to develop it's natural character.	
iant Repair				X				
runing	Х							

auting types					Amital Mainten	nce Procedure 3. 3. 4. 4. 4. 4. 4. 4. 4. 4. 4. 4. 4. 4. 4.		
	200006	e Spice	Strine			1626000		200 ms
roundcovers								
anting	x	×			All groundcover selections to be based upon drought tolerance, low maintenance and salt tolerance criteria.		Replace dead plant material with same variety unless the decline was due to plant selection.	Replace groundcovers in areas where they have become too woody.
ertilization		X	X	X				
ulch		x			Include 'Biobarrier II' weed control and 3° bark mulch all over planting areas.			
st Control		×	x	·	Pest control will follow the Cities Integrated Pest Management Guidelines			
anming	×					Add mulch as necessary to maintain minimum 2" cover over Biobarrier.		
eed Control	×	x	×	x	Weed control will follow the Cities Integrated Pest Management Guidelines			
nes	.:							
anting	×	x			All vine selections to be based upon drought tolerance, low maintenance (e.g. use Boston lvy over Creeping Fig) and salt tolerance criteria.	Train vines to trellises or provide proper wire support and prune selectively to direct growth.	Confirm and remove support wiring as necessary to ensure vigorous growth.	
rtilization		X	X	X		-		
ılch		×				Prune runners that grow along ground.		
st Control		×	×	<u>.</u>	Pest control will follow the Cities Integrated Pest Management Guidelines			
ning	×					Protect young vines at base against damage from pedestrians.		

lanting Type a					S. Annua Maintena	TERPOSE DIOLOGICA		
		Spining	Summer		a celebrar chere and	Section 20		a filozofia
ertilization		X						
luich		X						
est Control		X	_ X					
lant Division	X							
runing	January	,			Pr	rune annually 1/3 height in Janua	ay.	
awn - (Low Use	) .							
e-thatching & eration		×		X (for high use)	All sod selections to be based upon drought tolerance, low maintenance and salt tolerance criteria.	Regrade sections that may have subsided.		Assess reason for sod decline and resod as necessary, area of dead or dying grass.
ertilization		. <b>x</b>				Remove invasive grass types, clover, etc. (Chamomile may be desirable).		
owing & Weed ontrol	monthly	bi-weekly	bi-weekly	bi-weekly	Weed control will follow the Cities Integrated Pest Management Guidelines			
e-sodding		x	x			Remove lawn, by hand, from area around trunk of trees to 6 from bark face. Or use a tree guard plus a pre-emergent in tree wells.		
e-seeding		X		X				

anting) ype k				Contraction of the latest contraction of the	A Marital Maintena			
	Vinier	Sping	Summe	ひょうけいしょう かいきりゅう コニック	Selection Selections		3.575	APID TOTS
∍rtilization		×		×		Remove invasive grass types, clover, and other weeds.		
Owing & Weed ontrol	3 weeks	Every 7-10 days	Every 7-10 days	Every 7-10 days	Sub surface drainage system shall be provided for all high use Turf Fields. Pest control will follow the Cities Integrated Pest Management Guidelines			
e-sodding	•	×	. ×			Resodding in the Fall will be acceptable if alternative fields are identified for displaced soccer:	Resodding in the Fall will be acceptable if alternative fields are identified for displaced soccer.	
aturalized Areas	s and Aqua	atic Zones			: .	·		
anting	· <b>x</b>			×	All planting selections to be based upon drought tolerance, low maintenance, native material and salt tolerance criteria.	Weeding and landscape management is critical during the first two years of establishment with the goal of minimizing efforts in subsequent years.	Species selection should be modified based on evaluation of the success rate of plant species according to the unique conditions present in soil.	Long-term management should consider the habitat quality. Plant species should be further modified to improve foraging, nesting, and aesthetic qualities.
						Weed-out non-native plant species.	salt, wildlife, use, water level, maintenance, and	
∋ed Control				x	Weed control will follow fine Cities Integrated Pest Management Guidelines	As a wildlife habitat zone, human intrusion for maintenance purposes should be carefully timed around nesting periods.	trigation. Major reseeding should be provided as required to reduce invasive non- native plant material.	Plants should be replaced or reseeded as required due to die- back

uidelines for Hards	cape Maintenance		
	Design Specifications	Maintenance Procedure	Erequency
ardscape Elements	All hardscape vertical elements and fixtures to be coated with anti-graffiti coating	Remove graffiti	Promptly
oncrete Paths	Materials and finishes to be determined and maintained throughout project boundaries.		
eaning		Mechanical/Manual Sweeping	Monthly
aintenance		Check for uneven or lifting sections. Recaulk expansion joints matching existing color.	Monthly
epair		Saw-cut along existing score lines. Replace with matching concrete. Score and finish to match existing.	Bi-Annually
placement		Replace as necessary - see "repair".	As Required
prous Concrete Paths	Materials and finishes to be determined and maintained throughout project boundaries.		
eaning		Mechanical/manual sweeping, vacuum or back pack blower to reduce the accumulation of debris in the porous concrete.	Monthly
aintenance		Check for uneven or lifting sections. Recaulk expansion joints.	Monthly
pair		Saw-cut along existing score lines. Replace with matching concrete. Score and finish to match existing.	Bi-Annually
placement		Replace as necessary - see "repair".	As Required
nit Pavers	Specify tight joints, filter fabric and maximum base compaction. Materials and finishes to be determined and maintained throughout project boundaries.		
eaning		Mechanical Sweeping. Abate weeds as necessary	Monthly
intenance		Check for uneven or lifting sections.	Monthly
seal		Reseal the unit pavers.	Every 2 Years
pair		Check for uneven or lifting sections. Check for loose stones.  Reset pavers as necessary.	Bi-Annually
placement		Replace as necessary - see "repair".	As Required

	Design Specifications	Maintenance Procedure	Erequency
	Specify tight joints, filter fabric and maximum		
itone Pavers	base compaction. Materials and finishes to be	Check for uneven, lifting sections, broken or missing pavers.	
NOTE PAVEIS	determined and maintained throughout project	Reset and replace as required	
	boundaries.		
leaning		Mechanical Sweeping. Abate weeds as necessary	Monthly
faintenance		Check for uneven or lifting sections.	Monthly
leseal		Reseal the unit pavers.	Every 2 Years
Repair		Check for uneven or lifting sections. Check for loose stones.  Reset pavers as necessary.	Bi-Annually
epiacement		Replace as necessary - see "repair".	As Required
	Decomposed granite selection to be Diablo Red		
acomposed Comits	color. Specify 4-6" depth minimum with binder,		
ecomposed Granite	filter fabric and maximum base compaction.	·	
aths	Signage should discourage bike use in the rainy		
<u></u>	season		
aintenance		Groom surface by raking smooth any uneven areas	twice annually
epair		Check for uneven section and fill depressions	annualy
eplacement		Excavate effected areas. Re-mix with binder and add matching material as necessary. Recompact in place	As required
ood Docks and Piers			
aintenance		Inspect all hardware and tighten if necessary. Re-apply wood treatment on docks and piers.	Yearly
epair		Replace hardware with same type. Replace damaged wooden	On an As Reported
=paii		parts with same materials and construction.	Basis
epiacement		Replace docks and piers as required.	As Required
one Seat Walls			
aintenance		Power wash stone facing and wall caps. Inspect for and remove graffiti (as needed). Check for loose stones, re-mortar and repoint where necessary.	Bi-Annualy
∍pair		Clean graffiti proof coating per manufacturers specification. Do not paint over graffiti unless it is a painted surface. Replace irreparable art tiles, stones and caps with the same type of material. Match grout color.	As Reported Basis
placement		Replace as necessary - see "repair".	As required

	Design Specifications	Maintenance Procedure	Erequency
pecial Metal Railing			
faintenance		Inspect all hardware and tighten if necessary. Inspect metal parts for chipped paint and rust spots. Re-paint as req'd. Clean railings with water or mild nonphosphorous soap as required to remove food, gum, graffiti, bird feces, and dirt.	Monthly
depair depair		Replace hardware with same type. Re-weld, re-galvanize and re-paint or powdercoat broken custom metal fabrications in shop specializing in metal work.	On an As reported Basis
leplacement		Replace as necessary - see "repair".	As Required
lood Railing			
leaning		Clean railings with water or mild nonphosphorous soap as required to remove food, gum, graffiti, bird feces, and dirt.	Monthly
laintenance		Inspect all wood railing for structural stability and deterioration.	Monthly
eseal		Re-apply wood treatment on arbors and benches.	Annualy
epair		Replace connections or wood with materials to match existing.  Replace damaged wooden parts with same type of materials as existing.	On an As Reported Basis
eplacement		Replace as necessary - see "repair".	As Required
ite Furnishings	Benches, bollards, bike racks, trash receptacles and signage		
aintenance		Clean tables, benches, etc. with water or mild, nonphosphorous soap as required to remove food, gum, graffiti, bird feces, and dirt. Inspect for chipped or cracked paint and rust spots. Inspect all hardware and tighten if necessary. Inspect metal parts for chipped paint and rust spots.	Monthly
epair		Re-paint where necessary with matching color. Re-galvanize and re-paint as req'd. Replace hardware with same type. Reweld, re-galvanize and repaint or powdercoat broken custom metal fabrications in shop specializing in metal work. Replace damaged wooden parts with same type of materials.	On an As Reported Basis
eplacement		Replace irreparable furnishings with the same make and models.	As Required

	Design Specifications	Maintenance Procedure	Frequency
rinking Fountains			
leaning		Clean and polish drinking fountain bowls and fixtures.	Weekly
aintenance		Check for water pressure and adjust according to manufacturer's instructions.	Monthly
epair		Repair per manufacturer's instructions.	As Reported Basis
eplacement ·		Replace with the same make and model (if available).	As Required
ay Surfaces and			
ructures			
aintenance		Rake/sweep/clean play surface by hand or with a mechanical tractor to keep friable and free of objects. Verify depth of surface. If applicable maintain required depth per industry ratio of height play equipment versus depth of fall impact material.  Check structure for dangerous conditions such as worn equipment, sharp edges, rust, and loose bolts.	Monthly
epair		Remove graffiti, trash, feces, and other materials potentially harmful to people and children from play structures and area surfacing. Replace material to match play surface as required to maintain depth standards. Repair structure as required to correct dangerous conditions such as worn equipment, sharp edges, rust, and loose bolts.	As Reported Basis
placement		Replace as required.	As Required
ncing			<u> </u>
intenance		Inspect for rust, dents, and potential security breaches.	Monthly
pair		Repaint with matching rust inhibiting paint. Grind rust spots clean and prime before painting.	Bi-Annualy
placement		Replace sections or whole fence as required to match existing or per design direction of City Engineer.	As Required
stroom Facilities			
eaning		Clean, mop, disinfect, remove trash and replenish all supplies.	Daily
intenance		Check all plumbing fixtures and pressure.	Bi-Weekly
pair		Repair fixtures, plumbing and vandalism. Remove graffiti as required.	On an As Reported Basis

## Draft Guidelines for Hardscape Maintenance for Oak to 9th

	Design Specifications	Maintenance Procedure	Erequency
Pedestrial and pathway lighting			
Cleaning		Cleaning of the fixture lens, refractor and photo control and checking wiring and fuses	according to the Manufacturer's recommended maintenance schedule
			Relamping according to the manufacturer's recommended
Vaintenance		Time clock, photocell and contactor control may be recommended to reduce the light levels during non use hours	maintenance schedule. Poles and fixtures
·			inspected monthly and painted as needed due to salt air environment
Replacement			As reported then within one working day

## Draft Maintenance Guidelines for Irrigation, Trash Collection and Litter Removal for Oak to 9th

Irrigation

irrigation	<u> </u>		er i green kan die		• • • • • • •			
National Type 200					Annual Mainte	ance a coedine za casa		
	Willier	Smillion	Summer		Salestone to remake a mediane			
rrigation Equipment								
Controller			Annually		Rain Bird or Calsense master controller.	Repair as required.	Repair as required.	Repair or replacement as required.
/alves		Annually			Rain Bird Valves.			
Shrub spray nozzles	Bi-Montinly	weekly	weekly	Bi-weekly	Rain Bird Manufacturer.			
awn Spray Nozzles and Rocters		weekly	weekly		Hunter Manufacturer			
Aoisture or Rain Jensors	yearly				Rein Bird Manufacturer.			
facels On the second								
rash Collection a								
evel of use will deter	mine the leve	of service						
	Winter	Spring	Summer	Fall	Selection Criteria and Specifications	At 2 Years	At 5 Years	At 10+ Years
ficnic Areas					in a second seco			
rash Collection	2 Times per week	3 Times per week	3 Times per week	3 Times per week	Side opening 36-gallon trash receptacle with lid cover.	Inspect all hardware and tighten if necessary. Inspect metal parts for chipped paint and rust spots. Regalvanize and re-paint as required.	Inspect all hardware and tighten if necessary. Inspect metal parts for chipped paint and rust spots. Regalvanize and re-paint as required.	
itter and illegal umping removal	Daily	Daily	Daily	Dally		•		
ark/Open Space		-						
resh Collection	1 Time per week	1-2 Times per week	1-2 Times per week	1-2 Times per week	Side opening Trash receptacle	Inspect all hardware and tighten if necessary. Inspect metal parts for chipped paint and rust spots. Regalvanize and re-paint as required.	Inspect all hardware and lighten if necessary. Inspect metal parts for chipped paint and rust spots. Regalvanize and re-paint as required.	
tter and illegal umping removal	Daily	Daily	Daily	Daily				·
long the Trail								
ash Collection	1 Time per week	1-2 Times per week	1-2 Times per week	1-2 Times per week	Side opening Trash receptacle	if necessary. Inspect metal parts for chipped paint and rust spots. Regaliranize and re-paint	Inspect all hardware and tighten if necessary. Inspect metal parts for chipped paint and rust spots. Regalvanize and re-paint as required.	.•
ter and illegal imping removal	Daily	Daily	Daily	Daily				

## Draft Maintenance Guidelines for Irrigation, Trash Collection and Litter Removal for Oak to 9th

laterial Type					Annual Mainte	iance Procedure 4 6 6 6		
	Vinies - S	Some	Summer		Selection (Sinters and Specifications	Marcas	A5005	
In sidewalks								
rash Collection	Mon-Sat before 11:00 am	Mon-Sat before 11:00 am	Mon-Sat before 11:00 am	Mon-Sat before 11:00 am	Side opening Trash receptacle	if necessary. Inspect metal parts for chipped paint and rust spots. Regalvanize and re-paint	Inspect all hardware and tighten if necessary. Inspect metal parts for chipped paint and rust spots. Regalvanize and re-paint as required.	

## ESTOPPEL EXHIBIT A: Brooklyn Basin Open Space & Parks Maintenance

	Area	ltem				Units	Unit Type
	Public Area	tiones & toonestion	•	•		4	
	Public Area	License & Inspection Electricity				1 1	-
•	Public Area	Water				1	-
	1 apric Area	water				-	_
	Public Area	Janitorial Maintenance		•		1	-
	Public Area	Janitorial Supplies	-			1.	<u>.</u>
		٠.					
						Des Carl	
	Public Area	Landscape Area				641,724	- sf
	Public Area	Landscape & Irrigation Supply				1	-
	Public Area	Tree Maintenance		•	,	940 trees	each
	Public Area	Palm Tree Maintenance				53 trees	each
	Misc.	Reserve Study	•			1	-
				٠.			
•	Public Area	Minor Repairs		•		1	-
•	Public Area	Pest Control		•		1	
	•						
			-				
•	Public Area	Lighting Maint. & Supply	•		454	528	each
	Public Area	Backflow Device Maintenance	•				
•	Fubilc Alea	Backnow Device Maintenance				32105316	each
	Park Area	Power Wash Pavers (Labor Only)				163,422	sf
	Park Area	9th Ave. Term. Bldg Maintenance				1	-
	SPublic Areas	C V and absorbed to the Company of t				1.7	
	a : Public Area	Shorn Jram Alter Maintepance				11.2	
TOTAL MANAGEMENT	in and the second secon	<u>nimineko iki promineko inako bakan sa manari katalan inaka mana manari manari katalan sa 11- pendi</u>	AND SHOULD SHOW AND	THE PARTY STATE OF THE PARTY OF	Mark Lawrence	- ENDOTE OF STREET OF STREET	
	Management	Management				11	<del></del>
		TOTAL MAINTENANCE	•	-			
				•		•	
	·			-	•		
	Reserves	•	. •				
	•				-	•	
	Area	Item	Units	Unit Ty	pe	• .	_ •

	a Contains				
	General	Backflow Device-ea	20.46	each	
•	Drainage	Storm Drain Piping-If	11,900	lf	•
	o General Jaco.	eschievinioniments experient		each	
HOUSE SHOWS	Drainage	Storm Drain Pump Station-ea	. 4	éach	THE REPORT OF THE PROPERTY OF
	Lighting	Street Lights-ea	184	each	·
	Lighting	Promenade Lights-ea	90	each	. •
	Paving	Concrete Walkways-sf	423,477	sf	•
	Paving	Concrete Curbs-sf	28,052	sf	
	Paving	Ribbon Gutters-sf	5,595	sf	
	Paving	Pavers-sf	163,422	sf	
	Landscape	Irrigation Controllers-ea	42	each	
	Landscape	Tree Replacement-ea		each	
•	Landscape	Palm Tree Replacement-ea	2	each ·	
	Landscape	Landscape-sf	550/5/28	sf	
	Landscape '	Bioretention Area-sf	43,996	, sf	•
	Railing	3' Tubular Steel Railing-If	3,753	If	
•	Walls	3' Retaining Wall-If		lf ·	
	Walls .	8' Retaining Wall-If		If	•
	Amenities	Benches	98	each	
	Amenities	Bike Racks-ea	19	each	•
	<b>Amenities</b>	Trash Receptacles-ea	56	each	10 miles 2000 10 miles
	Amenities	Signage	26	each	
	Amenities	Drinking Fountains-ea	28	each	
	Amenities	Restroom Fixtures-ea	. 5	. each	•
	Parks	9th Ave. Term. Bldg	1	- •	
	General	Pier Piling Repairs	<b>. 1</b> .	-	
	Parks	Clinton Basin Marina Piling	1	<u> </u>	
		TOTAL RESERVES			-

## **Brooklyn Basin CFD Phase 1**

## Maintenance

Area	Item	Units
Public Area	License & Inspection	1
Public Area	Electricity	1
Public Area	Water	1
Public Area	Janitorial Maintenance	1
Public Area	Janitorial Supplies	· <b>1</b>
Public Area	Landscape Area	109,289
Public Area	Landscape & Irrigation Supply	1.
Public Area	Tree Maintenance	295 trees
Public Area	Palm Tree Maintenance	29 trees
Misc.	Reserve Study	1 .
Public Area	Minor Repairs	.1
Public Area	Pest Control	1
Public Area	Lighting Maint. & Supply	145
Public Area	Backflow Device Maintenance	6
Park Area	Estuary Park Maintenance	
Park Area	Channel Park Maintenance	·
Park Area	North Channel Park Maintenance	
Park Area	South Park Maintenance	•
Park Area	Gateway Park Maintenance	-
Park Area	Shoreline Park Maintenance	· 1
Park Area	9th Ave. Term. Bldg Maintenance	. 1
Management	Management	1

## TOTAL MAINTENANCE

Area	ltem .	Units
General	Backflow Device	6
Drainage	Storm Drain Piping	5,000
Drainage	Storm Drain Pump Station	· 1
Lighting	Street Lights	64
Paving	Concrete Walkways	83,200
Paving	Concrete Curbs	12,800
Paving	Ribbon Gutters	3,600
Landscape	Irrigation Controllers	16
Landscape	Tree Replacement	9
Landscape	Palm Tree Replacement	1:
Landscape	Landscape	87,509
Landscape	Bioretention Area	21,780
Parks	Estuary Park	. 0 .

Parks	Channel Park	0
Parks	North Channel Park	0
Parks :	South Park	0
Parks	Gateway Park	0
Parks	Shoreline Park	. 1
Parks	9th Ave. Term. Bldg	1
Parks	Clinton Basin Marina Piling	. 0

# Brooklyn Basin CFD Phases: 1, 1A (Cumulative) Maintenance

Area	Item	Units
• .		
Public Area	License & Inspection	<b>1</b>
Public Area	Electricity	1
Public Area	Water	1
Public Area	Janitorial Maintenance	<u>.</u> 1
Public Area	Janitorial Supplies	1
Public Area	Landscape Area	109,289
Public Area	Landscape & Irrigation Supply	1.
Public Area	Tree Maintenance	295 trees
Public Area	Palm Tree Maintenance	29 trees
Misc.	Reserve Study	1
Public Area	Minor Repairs	1
Public Area	Pest Control	1
Public Area	Lighting Maint. & Supply	145
Public Area	Backflow Device Maintenance	6
Park Area	Estuary Park Maintenance	<b>1</b>
Park Area	Channel Park Maintenance	•
Park Area	North Channel Park Maintenance	-
Park Area	South Park Maintenance	
Park Area	Gateway Park Maintenance	
Park Area	Shoreline Park Maintenance	1
Park Area	9th Ave. Term. Bldg Maintenance	1
Management	Management	1

## TOTAL MAINTENANCE

Area	İtem	Units
General	Backflow Device	.6
Drainage	Storm Drain Piping	5,000
Drainage	Storm Drain Pump Station	1
Lighting	Street Lights	64
Paving	Concrete Walkways	83,200
Paving	Concrete Curbs	12,800
Paving	Ribbon Gutters	3,600
Landscape	Irrigation Controllers	16
Landscape	Tree Replacement	9
Landscape	Palm Tree Replacement	1
Landscape	Landscape	87,509
Landscape	Bioretention Area	21,780·
Parks	Estuary Park	1

Parks	Channel Park	0 .
Parks <sub>.</sub>	North Channel Park	Ο .
Parks	South Park	0
Parks	Gateway Park	0
Parks	Shoreline Park	1
Parks	9th Ave. Term. Bldg	1
Parks	Clinton Basin Marina Piling	0

# Brooklyn Basin CFDPhases: 1, 1A, 2 (Cumulative) Maintenance

License & Inspection Electricity Water Ianitorial Maintenance Ianitorial Supplies Landscape Area Landscape & Irrigation Supply Free Maintenance	1 1 1 1 128,915 1 454 trees
Electricity Water  anitorial Maintenance  anitorial Supplies  andscape Area  andscape & Irrigation Supply  Free Maintenance	1 1 1 128,915
Nater anitorial Maintenance anitorial Supplies andscape Area andscape & Irrigation Supply Free Maintenance	1 1 128,915 1
anitorial Supplies .andscape Area .andscape & Irrigation Supply Free Maintenance	128,915 1
anitorial Supplies .andscape Area .andscape & Irrigation Supply Free Maintenance	128,915 1
andscape Area andscape & Irrigation Supply Free Maintenance	1
Free Maintenance	1 454 troos
Free Maintenance	AEA troop
•	454 (1885
Palm Tree Maintenance	45 trees
Reserve Study	1
Vinor Repairs	1
Pest Control	- 1
ighting Maint. & Supply	227
Backflow Device Maintenance	6
Estuary Park Maintenance	1
Channel Park Maintenance	-
North Channel Park Maintenance	•
South Park Maintenance	• .
Gateway Park Maintenance	1
Shoreline Park Maintenance	1
9th Ave. Term. Bldg Maintenance	1
Management	. 1
	Palm Tree Maintenance Reserve Study Minor Repairs Pest Control Lighting Maint. & Supply Backflow Device Maintenance Estuary Park Maintenance Channel Park Maintenance North Channel Park Maintenance South Park Maintenance Gateway Park Maintenance Ghoreline Park Maintenance Oth Ave. Term. Bldg Maintenance

## TOTAL MAINTENANCE

Area	Item	Units
General	Backflow Device	6
Drainage	Storm Drain Piping	9,033
Drainage	Storm Drain Pump Station	2
Lighting	Street Lights	102
Paving	Concrete Walkways	102,200
Paving	Concrete Curbs	20,440
Paving	Ribbon Gutters	4,200
Landscape	Irrigation Controllers	18
Landscape	Tree Replacement	14
Landscape	Palm Tree Replacement	2
Landscape	Landscape ·	96,245
Landscape	Bioretention Area	32,670

. Parks	Estuary Park	. 1
Parks	Channel Park	0
Parks	North Channel Park	0
Parks	South Park	0
Parks	Gateway Park	1
Parks 1	Shoreline Park	1
Parks	9th Ave. Term. Bldg	. 1
Parks	Clinton Basin Marina Piling	1

# Brooklyn Basin CFD Phases: 1, 1A, 2, 3 (Cumulative) Maintenance

Area	Item	·	Units
			•
Public Area	License & Inspection	•	1 '
Public Area	Electricity		1
Public Area	Water		1
Public Area	Janitorial Maintenance	•	. 1
Public Area	Janitorial Supplies	•	1
Public Area	Landscape Area	•	137,427
Public Area	Landscape & Irrigation Supply	• ,	1
Public Area	Tree Maintenance		506 trees
Public Area	Palm Tree Maintenance	•	50 trees
Misc.	Reserve Study	,	1
Public Area	Minor Repairs	•	1
Public Area	Pest Control		. 1
Public Area	Lighting Maint. & Supply		275
Public Area	Backflow Device Maintenance		. 6 ·
Park Area	Estuary Park Maintenance		. 1
Park Area	Channel Park Maintenance		-
Park Area	North Channel Park Maintenance		٠.
Park Area	South Park Maintenance	•	1
Park Area	Gateway Park Maintenance	•	1
Park Area	Shoreline Park Maintenance	•	. 1
Park Area	9th Ave. Term. Bldg Maintenance		1
Management	Management		<b>'1</b>

	•	
Reserves		
Area	ltem	Units
	•	•
General	Backflow Device	6
Drainage	Storm Drain Piping	11,033
Drainage	Storm Drain Pump Station	3
Lighting	Street Lights	136
Paving	Concrete Walkways	119,200
Paving	Concrete Curbs	23,840
Paving	Ribbon Gutters	5,400
Landscape	Irrigation Controllers	19
Landscape	Tree Replacement	15
Landscape	Palm Tree Replacement	2
Landscape ,	Landscape	98,223
Landscape	<b>Bioretention Area</b>	39,204
Parks.	Estuary Park	1

Parks	Channel Park	0
Parks	North Channel Park	0
Parks	South Park	1
Parks	. Gateway Park	1 .
Parks	Shoreline Park	1
Parks	9th Ave. Term. Bldg	1
Parks	Clinton Basin Marina Piling	1

## Brooklyn Basin CFD Phases: 1, 1A, 2, 3, 4 (Cumulative)

## Maintenance

Area	Item	Units
Durk lin Arra	Attacked O beauty attack	4
Public Area	License & Inspection	1
Public Area	Electricity	1
Public Area	Water	1
Public Area	Janitorial Maintenance	. 1
Public Area	Janitorial Supplies	1
Public Area	Landscape Area	143,404
Public Area	Landscape & Irrigation Supply	1
Public Area	Tree Maintenance	530 trees
Public Area	Palm Tree Maintenance	53 trees
Misc.	Reserve Study	1
Public Area	Minor Repairs	. 1
Public Area	Pest Control	1
Public Area	Lighting Maint. & Supply	161
Public Area	Backflow Device Maintenance	6
Park Area	Estuary Park Maintenance	1
Park Area	Channel Park Maintenance	1
Park Area	North Channel Park Maintenance	. 1
Park Area	South Park Maintenance	1
Park Area	Gateway Park Maintenance	1
Park Area	Shoreline Park Maintenance	1,
Park Area	9th Ave. Term. Bldg Maintenance	1
Management	Management	11

## TOTAL MAINTENANCE

Area	Item	Units
,	n 1 <i>5</i> n	, ,
General	Backflow Device-ea	6
Drainage	Storm Drain Piping-If	11,900
Drainage	Storm Drain Pump Station-ea	4
Lighting	Street Lights-ea	161
Paving	Concrete Walkways-sf	131,500
Paving	Concrete Curbs-sf	26,300
Paving	Ribbon Gutters-sf	5,595
Landscape	Irrigation Controllers-ea	. 20
Landscape	Tree Replacement-ea	16
Landscape	Palm Tree Replacement-ea	2

Landscape	Landscape-sf	99,408
Landscape	Bioretention Area-sf	43,996`.
Parks	Estuary Park	1.
Parks	Channel Park	· 1
Parks .	North Channel Park	1
Parks	South Park	1
Parks.	Gateway Park	1
Parks	Shoreline Park	1
Parks	9th Ave. Term. Bldg	1
Parks	Clinton Basin Marina Piling	1

Estuary Park

This budget is for Estuary Park, and includes intelligeness and Reserve elements. This is a stend alone budget for this park, which will be annound into the CFD in Phase 2A. Please note that the phased budgets reliect these amounts beginning with Phase 1A. Note that the Aquatic Center and parking for see not included in the budget as they are not a part of the CFD.

Ates	Item ·			Unite
Estuary Park	Electricity			1
Estuary Park	Water		-	1
Estuary Park	Janitozial Maintenance			1
Estuary Park	Janitoria) Supplies			1
Estuary Park	Landscape Area		•	98,887
Eduary Park	Landscape & Irrigation Supply			1
Ectuary Pack	Tree Maintenance			158 trees
Estuary Park	Minor Repairs			1
Estuary Park	Pest Control			•
Estuary Park	Ushting Maint, & Supply			97
Estuary Park	Backliow Davice Maintenance		•	2
Estyany Park	Vandalism Repair			
Entuary Park	Storm Prain Fäter Maint.	•		6

Area	item	Unite
General	Paint-sf	7,744
Ganeral	Backflow Daylca-ea	2
General	Enby Manument es	7
Ughting	Street Lights-ea	· 23
Ughting	Promenade Ughts-es	10
Paving	Concrete Walkways-sf	95,931
Paving	Concrete Curbs-sf	1,752
Railing	B' Tubular Steel Ralling-if	484
Walls	Retaining Well-If	484
Amenities	Sinches	12
Amenities	Bike Recks-ea	.4
Amenities	Trash Receptocles-es	8
Amenities	Signage	1
Amen(ties	Orinking Fountains-es	. 5
Amenities	Restroom Fixtures-as	1
Undscape '	Irrigation Controllers es	4 .
Landscape	Yrae Seplecement-ea	\$ .
Landscapa	Lendscope-sf	98,867
	TOTAL RESERVES	

nannel Park

b buggs is for Chanal Park, and Includes Maintenance and Reserve elements. This is a stand alone budget for this park, wi nnswed into the GPD in Phrees. Pites note that the abased budgets milest these smouths beatonine will Phase 4.

Aces	<u> </u>	malte
Channel Park	Electricity .	
Channel Park	Water	4
Channel Park	Janitorial Maintenance	-
Channal Park	Sanitorial Supplies	4
Channel Park	Indscape Ara	196,78
Chennel Park	Landscape & trigation Supply	-
Channel Park	Tree Maintenance	46 trees
Channel Park	Minor Repairs	-
Channel Park	Channel Park . Pest Control	4
Channal Park	Ushting Maint, & Supply	8
Channel Park	Backflow Davice Mathtanance	~
Channel Perk	Vandellam Repair	-
	The second secon	

Reserves

Are	ltem	ta)(cs	Unit Cost	3
General	Beckliow Davice - ea	~	\$50.00	•
tighting	Promensels (Upits - ea	2	100.00	
Bujued	Concrete Weltways - st	92,664	0.02	
Amanitles	Benches-Ea	21	800.00	2
Amenitias	Site Anchrea	•	1,000.00	9
Amenities	Truch Receptacies-es		200.00	ខ្ព
Amenities	Single	-	\$,000.00	ន្ព
Amenities	Orinking Fountains - es	•	1,500.00	2
Amenities.	Restroom Patures - eu	-	15,000.00	q
Lendsrape	Inigation Controllers - es	4	4,000.00	#
Landscape	Tree Repiscement - es		800.00	
Landicipa	Candscape - st	68.867	10:0	•
	*AVA! aferbice			

.....

North Channel Park
This budget is for North Channel Park, and includes Maintenance and Reserve elements. This is a stand alone budget for this park,
which will be enacked into the CFOIn Phase 4. Please note that the phased budgets reflect these amounts beginning with Phase e.

Maintenance Area	hem		Units
N. Channel Park	Electricity		1
N. Channel Park	Water		1 '
N. Channel Park	Janitorial Maintenance		1
M. Channal Park	Janitorial Supplies		1
N. Channel Park	Londscape Area		16,960
N. Channel Park	Landscape & Intigation Supply		1
	Tree Meintenance		Strees
N. Channel Park	Minor Repairs		1
N. Channel Park			1
N. Channel Park	Ughting Meint. & Supply		ä
N. Channel Park			i
	TOTAL SENISTENSINGS	 	

Reserves		
Area	<u>tem</u>	Unite
Amenities	Bencheses	2
Amenitius	Trash Receptades-za	1
Amenities	Signage	1.
Amenities	Orinking Fountains es	2
Landscape	Irrigation Controllers-ea	.1
Lendscapa	Tree Replacement-co	.1
Landscapa	Landscape-sf	16,960
	TOTAL DESERVES	

South Park
This budget is for south Park, and includes Maintenance and Reserve elements. This is a standatione budget for this park, which will be annexed into the CFD in Phase 8. Please note that the phase 8 budgets reflect there amounts beginning with Phase 8.

Area	llem		Units
South Park	Electricity		3
South Park	Water		2
South Park	Janitorist Maintenance		1
South Park	Janitorisi Supplies		1
South Park	Landscape Area		59,555
South Park	Landscape & Irrigation Supply		1
South Park	Tree Maintenance	•	30 trees
South Park	Minor Repairs		1
South Park	Past Control		1
South Park	Lighting Maint, & Supply		38
South Park	Backflow Device Maintenance		1
South Park	Vandalism Repair		ä
	TOTAL MAINTENANCE		

Reservas		
AMP	Item	Units
General	Backflow Device-as	1
Ughting.	Promenade Lights-ee	14
Paving	Concrete Walkways-sf	28,065
Amenilies	Benchis-au	10
Amenities -	Bike Racks-ea	2
Amenities	Trash Receptucles-ea	5
Amenities	Signage	1
Amenities	Drinking Fountains-ea	2
Amenilles	Restroom Fixtures-ex	1
Landscape	Errigation Controllers ea	. 2
Landscape	Tree Replacement-es	1
Landscape	Enndscape-sf	\$9,555
	TOTAL PESERVES	

stone budget for this park, gianing with Phase 2.

intenance	tem	Units
eseld Arma	Electricity	۳
away Piaza	Water	
taway Piaza	lanitorial Maintenance	
lowey Plaza	Janitorial Supplies .	<b>-</b>
EWSY Plaza	Landscape Area	
away Piaza	Landscape & Irrigation Supply	••
evel frame	Tree Meintenance	47 trees
away Plaza	Allror Repairs	
away Pisza	Pest Control	
eway Plaza	Ughting Maint. & Supply	\$
eway Plaza	Backflow Davice Maintenance	
eway Piana	Powerwash Pavers Labor Only*	98,384
AWAY Plate	Vandelism Repair	
	TOTAL MAINTENANCE	
•		
arves .		
-	tem Units	
	Bachflow Device-ea	•
	Entry Manumantes	
18160	4 . A state of the	-

he Recla-se ash Recupledes-se

sade Lights-aa ia Walkways-a

Shoreline Park

s bağga is forskooline Park, and includes Anistanerze sad Rezerve elemenis. The is a stand alone buggas for thi park, which will ve approximately 13K of the park zees be scenace fotto thy CPO in Phase 2, wabit the remishder bailing annexed than the CPO in

ness approximately so we use pass age to a sociate o mit and the first and in the family approximation of the Phase 2, Please and ethat the phase dudgets reflect these emounts beginning with Phase 2.

| Comparison | Comparison | Comparison | Comparison | Comparison | Comparison | Comparison | Comparison | Comparison | Comparison | Comparison | Comparison | Comparison | Comparison | Comparison | Comparison | Comparison | Comparison | Comparison | Comparison | Comparison | Comparison | Comparison | Comparison | Comparison | Comparison | Comparison | Comparison | Comparison | Comparison | Comparison | Comparison | Comparison | Comparison | Comparison | Comparison | Comparison | Comparison | Comparison | Comparison | Comparison | Comparison | Comparison | Comparison | Comparison | Comparison | Comparison | Comparison | Comparison | Comparison | Comparison | Comparison | Comparison | Comparison | Comparison | Comparison | Comparison | Comparison | Comparison | Comparison | Comparison | Comparison | Comparison | Comparison | Comparison | Comparison | Comparison | Comparison | Comparison | Comparison | Comparison | Comparison | Comparison | Comparison | Comparison | Comparison | Comparison | Comparison | Comparison | Comparison | Comparison | Comparison | Comparison | Comparison | Comparison | Comparison | Comparison | Comparison | Comparison | Comparison | Comparison | Comparison | Comparison | Comparison | Comparison | Comparison | Comparison | Comparison | Comparison | Comparison | Comparison | Comparison | Comparison | Comparison | Comparison | Comparison | Comparison | Comparison | Comparison | Comparison | Comparison | Comparison | Comparison | Comparison | Comparison | Comparison | Comparison | Comparison | Comparison | Comparison | Comparison | Comparison | Comparison | Comparison | Comparison | Comparison | Comparison | Comparison | Comparison | Comparison | Comparison | Comparison | Comparison | Comparison | Comparison | Comparison | Comparison | Comparison | Comparison | Comparison | Comparison | Comparison | Comparison | Comparison | Comparison | Comparison | Comparison | Comparison | Comparison | Comparison | Comparison | Comparison | Comparison | Comparison | Comparison | Comparison | Comparison | Com

Area	ltem.	Units
General.	Patersf	14,978
General	Backlow Davice as	-
General	Entry Monument-es	
Granni	Pier Pilita Napalia	-
Uthites	Promenton Cahitana	=
Pavitie	Concerts Walkwayted	65,436
Paving	Paramet	65.038
Ralling	3 Tubufer Steel Rallager .	3,269
Wall	3 Retricing Walkif	1.803
Walls	a' Reteining Wall-H	25
Amenijes	Bandhrs-28	3
Amenilles	Båe Recks-42	•
Ananilles	Trash Receptacias-ea	ž
Amenities	Strate	-
Amenities	Drinking Fountains-es	
Landscaps	Inigation Controllers ga	2
Amanities	Restroom Physics - 88	-
. eudscepe	Tree Repitcement - es	~
Indiction	Landscape - of	102.156

Qth	Avenue	Termi	inal	Ruildia	15

General

This budget is for 9th Avenue Terminal Building, and includes Minor Repairs and Reserve elements. This is a stand alone budget for this park, which will be ennexed into the CFO in Phase 1. Please note that the phased budgets reflect these amounts beginning with Phase 1. . The building will be owned by the City, but fully lessed and operated by a separate entity. Should there be a shortfall on the portion of the building that is operated for community use or as a non-profit center, funds can be used for maintenance and reserves for that portion.

Item		Units
Minor Repairs		1
TOTAL MAINTENANCE	•	
		٠,
<u>Item</u>	Units	
Reserves	1	
TOTAL RESERVES	<del></del>	
	Minor Repelts TOTAL MAINTENANCE  Herm  Roserves	Minor Repairs YOTAL MAINYENANCE  Hem Units Reserves 1