| Introduced by Councilmember | |
|-----------------------------|--|
|-----------------------------|--|

Approved as to Form and egality

OAKLAND CITY COUNCIL RESOLUTION NO. 86788 C.M.S.

RESOLUTION TO ESTABLISH RESIDENTIAL PERMIT PARKING (RPP) AREA "Q" AND EXPAND AREAS "C", "D" AND "N" IN ACCORDANCE WITH THE PROCEDURES OF THE OAKLAND MUNICIPAL CODE CHAPTER 10.44 AT THE FOLLOWING STREET SEGMENTS:

- A. LAGUNITAS AVENUE BETWEEN EUCLID AVENUE AND END, NORTH SIDE
- B. LAGUNITAS AVENUE BETWEEN BURK STREET AND EUCLID END, SOUTH SIDE
- C. LAGUNITAS AVENUE BETWEEN BURK STREET AND EUCLID AVENUE, SOUTH SIDE
- D. BURK STREET BETWEEN EUCLID AVENUE AND LAGUNITAS AVENUE, SOUTH SIDE
- E. EUCLID AVENUE BETWEEN BURK STREET AND LAGUNITAS AVENUE, EAST SIDE
- F. EUCLID AVENUE BETWEEN LAGUNITAS AVENUE AND VAN BUREN, EAST SIDE
- G. SHAFTER AVENUE BETWEEN CAVOUR AND CLIFTON STREET
- H. CLAREMONT AVENUE BETWEEN COLBY AND 60TH STREET. NORTH SIDE
- I. NORTH STREET BETWEEN DANA AND COLBY STREET
- J. 40TH STREET BETWEEN LUSK AND WEST STREET
- K. SHAFTER AVENUE BETWEEN 41ST AND 42ND STREET
- L. 42ND STREET BETWEEN OPAL STREET AND MANILA AVENUE
- M. MANILA AVENUE BETWEEN 41ST AND 42ND STREET
- N. OPAL STREET BETWEEN 41ST AND 42ND STREET
- O. 41ST STREET BETWEEN SHAFTER AVENUE AND OPAL STREET, NORTH SIDE
- P. EMERALD STREET BETWEEN 41ST AND GARNET STREET, EAST SIDE
- Q. EMERALD STREET BETWEEN GARNET STREET AND 42ND STREET, EAST SIDE
- R. EMERALD STREET BETWEEN 41ST AND 42ND STREET. WEST SIDE
- S. 41ST STREET BETWEEN BROADWAY AND MANILA AVENUE, SOUTH SIDE
- T. 41ST STREET BETWEEN WEST STREET AND LUSK STREET
- U. OPAL STREET BETWEEN 40TH AND 41ST STREET, EAST SIDE
- V. 41ST STREET BETWEEN OPAL AND MANILA AVENUE
- W. MANILA AVENUE BETWEEN 40TH AND 41ST STREET, WEST SIDE

WHEREAS, the residents along each of the street segments have petitioned to City staff to establish Residential Permit Parking (RPP) along their street blocks in the areas shown in *Exhibit 1, Exhibit 2, Exhibit 3, Exhibit 4, and Exhibit 5*; and

WHEREAS, conditions along these streets satisfy all requirements to implement RPP as described in the Oakland Municipal Code (OMC) Chapter 10.44; and

WHEREAS, pursuant to California Vehicle Section 22507, the use of permits will not adversely affect parking conditions for residents in the area; and

WHEREAS, the cost to implement RPP with installation of signage is \$41,870.00; and

WHEREAS, funds to implement RPP are available out of Oakland Public Works Maintenance operations, Fund 2211, Organization 30523, Construction Supplies Account 52519 and Salary Account 51111, Project 1000638; now, therefore, be it

RESOLVED, That RPP Areas "C" and "D" zones be approved to include the streets shown in *Exhibit 1*, that RPP Area "N" zone be approved to include the streets shown in *Exhibit 2*, *Exhibit 3*, *and Exhibit 4*, that RPP Area "Q" zone be established and that it include the streets shown in *Exhibit 5*; and be it

FURTHER RESOLVED, That pursuant to California Vehicle Code Section 22507, the Council hereby finds and determines that the use of the permits will not adversely impact parking conditions for residents in the area; and be it

FURTHER RESOLVED, That RPP may be expanded incrementally within Areas "C", "D", and "N" and established within Area "Q" subject to the satisfaction of OMC Chapter 10.44 petition and permit requirements; and be it

FURTHER RESOLVED, That the City shall charge fees for RPP permits as designated in the current City of Oakland Master Fee Schedule; and be it

FURTHER RESOLVED, That the street parking shall be restricted to no more than two hours, from 8 a.m. to 6 p.m., Monday through Friday, except holidays and vehicles displaying RPP permits in RPP Areas "C", "D", "N" and "Q"; and be it

FURTHER RESOLVED, That fines for violation of the above parking restrictions are designated in Oakland Municipal Code 10.48.010; and be it

FURTHER RESOLVED, That the proposed RPP is categorically exempt from CEQA review under Section 15301(c), Existing Facilities, without returning to Council.

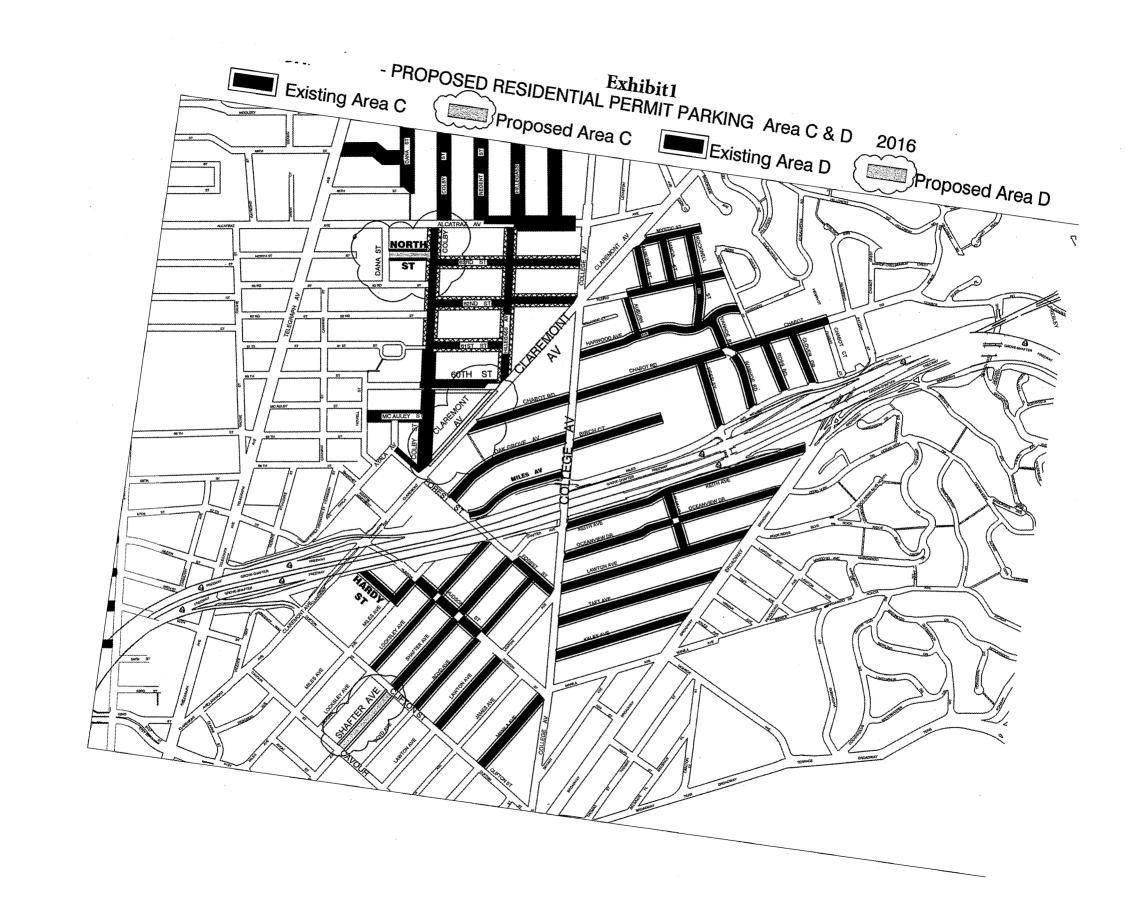
| IN COUNCIL, OAKLAND, CALIFORNIA, | JUN 2 0 2017 |
|---|--|
| PASSED BY THE FOLLOWING VOTE: | |
| AYES - CAMPBELL WASHINGTO KAPLAN and PRESIDENT REID - 7 | ON, GALLO, GIBSON MCELHANEY, GUILLEN, KALB, |
| NOES - Ø | |
| ABSENT - | |
| ABSTENTION - O Example 1 - Brooks | ATTEST: atonda munous |
| exased - 1-Brooks | LaTonda Simmons City Clerk and Clerk of the Council of the City of Oakland, California |

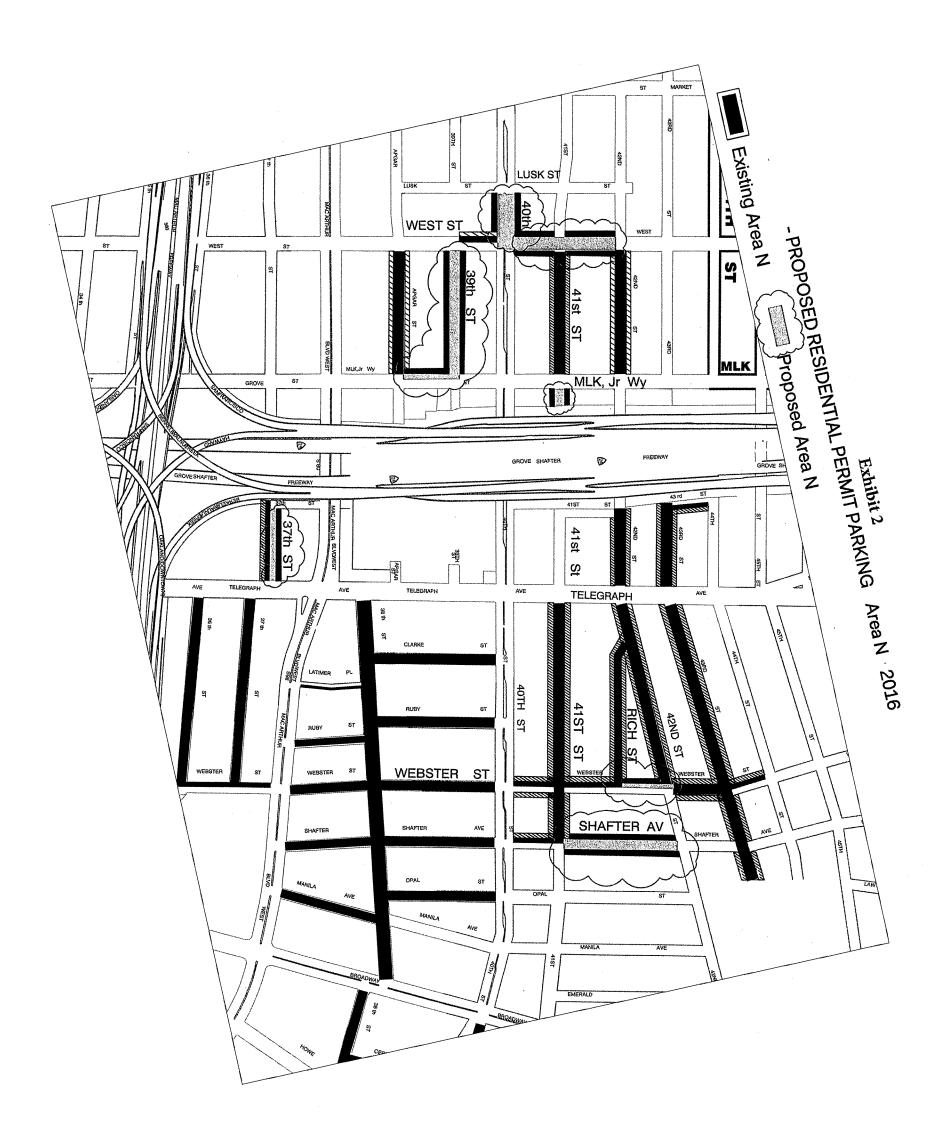
Exhibits (5)

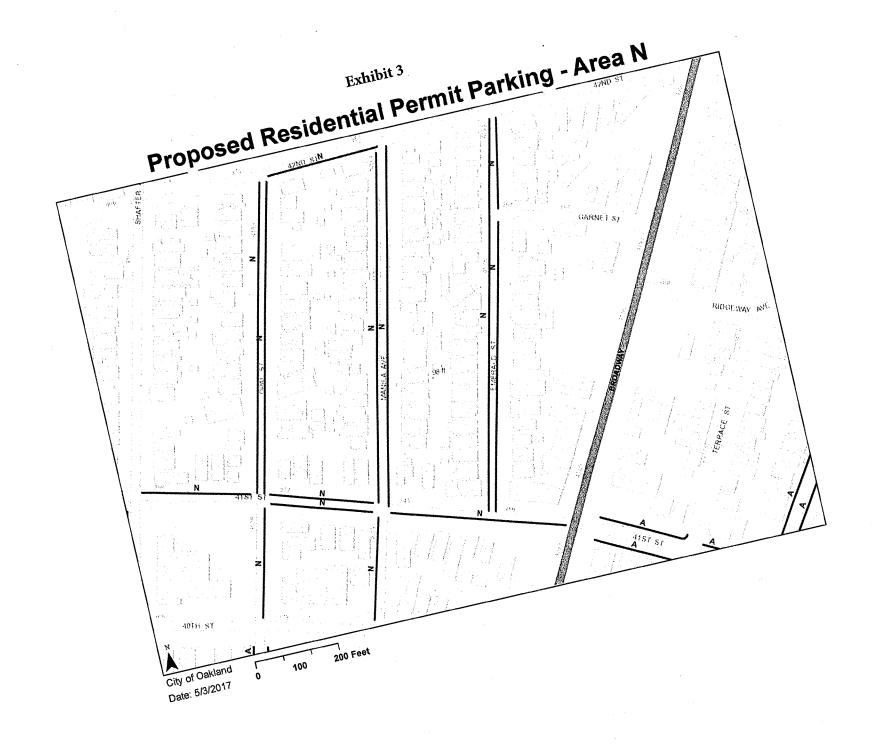
Exhibit 1: Area C & D, Shafter Ave near Clifton St and Claremont Ave near Colby St Exhibit 2: Area N, blocks around 41st St near West St to Shafter Ave

Exhibit 3: Area N, blocks around 41st St and Manila Ave Exhibit 4: Area N, block near 41st & West St

Exhibit 5: Area Q







□ 100 Feet

City of Oakland Date: 4/4/2017

Exhibit 5
Proposed Residential Permit Parking - Area Q

