Approved as to form and legality
Oakland City Attorney's Office
Amended by City Council May 16, 2017

#### OAKLAND CITY COUNCIL

RESOLUTION: 86740 CAM.S.

RESOLUTION **OF** INTENTION TO **FORM (1)** THE KOREATOWN/NORTHGATE COMMUNITY BENEFIT DISTRICT 2017 ("KOREATOWN/NORTHGATE CBD 2017"); (2) GRANTING PRELIMINARY APPROVAL OF THE KOREATOWN/NORTHGATE CBD 2017 MANAGEMENT PLAN 2016; (3) DIRECTING FILING OF THE **PROPOSED** KOREATOWN/NORTHGATE **CBD** 2017 **ASSESSMENT** DISTRICT **BOUNDARY DESCRIPTION:** DIRECTING DISTRIBUTION OF A BALLOT TO ALL AFFECTED PROPERTY OWNERS WHEREBY THEY CAN VOTE "IN FAVOR OF" "AGAINST" THE **PROPOSED** OR KOREATOWN/ NORTHGATE CBD 2017 AND ASSESSMENT TO DETERMINE **MAJORITY** WHETHER A **PROTEST EXISTS**; AND **SCHEDULING A PUBLIC HEARING FOR JULY 18, 2017** 

WHEREAS, the City Council of the City of Oakland enacted the City of Oakland Business Improvement Management District Ordinance (Chapter 4.48, Ordinance 12190 of 1999, hereinafter "BIMD Ordinance") establishing the procedures for the formation of business improvement management districts; and

WHEREAS, the City Council approved a Neighborhood Business Improvement District ("NBID") Program pursuant to Oakland City Council Resolution No. 75323, dated November 9, 1999, to provide technical and financial assistance to stakeholder groups of business and property owners in the City to assist in the formation of such districts; and

WHEREAS, the property owners in the Koreatown/Northgate district (generally: Telegraph Avenue from 20<sup>th</sup> Street to 35<sup>th</sup> Street) previously petitioned for the creation of the Koreatown/Northgate Community Benefit District 2007 (hereinafter "Koreatown/Northgate CBD 2007"), and said Koreatown/Northgate CBD 2007 and corresponding assessments were approved by the Oakland City Council through Resolution No. 80788 C.M.S., dated July 17, 2007; and

**WHEREAS,** the Koreatown/Northgate CBD 2007 will reach the end of its maximum 10 year existence by the end of 2017, as authorized by Oakland Municipal Code Chapter 4.48; and

WHEREAS, the property owners in the Koreatown/Northgate district have duly petitioned to form the Koreatown/Northgate Community Benefit District 2017

("Koreatown/ Northgate CBD 2017") under the BIMD Ordinance (OMC section 4.48.050.A.), and have proposed the Koreatown/ Northgate CBD 2017 Management Plan as Amended May 16, 2017 ("Koreatown/Northgate CBD 2017 Plan as Amended May 16, 2017") attached hereto and incorporated by reference as *Exhibit A*, for the operation of the Koreatown/Northgate CBD 2017; and

**WHEREAS**, the Koreatown/Northgate CBD 2017 Plan contains a detailed engineer's report as Amended May 16, 2017 prepared by a registered professional engineer recognized by the State of California (see *Appendix C* of *Exhibit A* to this Resolution of Intention) ("Engineer's Report"); and

WHEREAS, the Koreatown/Northgate CBD 2017 Plan as Amended May 16, 2017 was prepared in accordance with the provisions of Article XIII of the California Constitution, and has been filed with the City Clerk for proceedings in formation of this district; and

WHEREAS, the Koreatown/Northgate CBD 2017 Plan as Amended May 16, 2017, incorporated by this reference, when compared to the Koreatown/ Northgate CBD 2007 Plan), provides for enhanced cleaning, marketing, and promotional activities and improvements of particular benefit to the properties located within the proposed Koreatown/Northgate CBD 2017 (as more specifically identified therein); and

WHEREAS, the Koreatown/Northgate CBD 2017 Plan as Amended May 16, 2017 was prepared in accord with the provisions of the BIMD Ordinance overseeing the formation of the Koreatown/ Northgate CBD 2017 as referenced above, and has been filed with the City Clerk for proceedings in formation of this Koreatown/Northgate CBD 2017; now, therefore be it

**RESOLVED**, that the City Council of the City of Oakland finds that the Koreatown/Northgate CBD 2017 Plan as Amended May 16, 2017 satisfies all the requirements of the BIMD Ordinance, the laws of the State of California and the California Constitution with regard to the formation of business improvement management districts, and does hereby resolve, find, determine and give notice as follows:

- 1. The Preliminary Report of the City Clerk was filed on April 27, 2017 which describes the matters required by the BIMD Ordinance.
- 2. A business improvement management district is proposed to be established pursuant to the BIMD Ordinance with the boundaries as specified in the Koreatown/Northgate CBD 2017 Plan as Amended May 16, 2017.
- 3. A copy of the preliminary report of the City Clerk is on file in the office of the City Clerk relating to the formation of the Koreatown/Northgate CBD 2017.
- 4. The Koreatown/Northgate CBD 2017 Plan as Amended May 16, 2017 is preliminarily approved and the assessments for the first year shall be as provided for in the Koreatown/ Northgate CBD 2017 Plan as Amended May 16, 2017 if the Koreatown/Northgate CBD 2017 is established.

- 5. The District shall be a business improvement management district, and the name of the District shall be the "Koreatown/Northgate Community Benefit District 2017".
- 6. The reasons for the assessments and the types of the improvements and activities proposed to be funded and acquired by the levy of assessments on property in the Koreatown/Northgate CBD 2017 and the time period for which the proposed improvements are to be made are those specified in Sections 4, 5 and 6 of the Koreatown/Northgate CBD 2017 Plan as Amended May 16, 2017.
- 7. Except where funds are otherwise available, an assessment will be levied annually to pay for all improvements and activities within the Koreatown/Northgate CBD 2017.
- 8. No fiscal impact is anticipated to the City. The Koreatown/Northgate CBD 2017 if approved will be a self-funded and self-administered entity. Until disbursed, Koreatown/Northgate CBD 2017 assessments will be held in a special trust fund established on behalf of the district in Miscellaneous Trusts Fund (7999)/Treasury Operations Org (08721)/Pass Thru Assessments Account (24224)/DP 080 Administrative Project (1000007)/Koreatown BID (KBID).
- 9. The boundaries of the Koreatown/Northgate CBD 2017 are described and delineated in Section 2 of the Koreatown/Northgate CBD 2017 Plan as Amended May 16, 2017, including a map outlining each affected lot.
- 10. The proposed Koreatown/Northgate CBD 2017 contains three Benefit Zones, which are delineated in the benefit zone map of *Appendix A* of the Koreatown/Northgate CBD 2017 Plan as Amended May 16, 2017.
- 11. The proposed method and basis of levying the assessments to be levied against each property in the Koreatown/Northgate CBD 2017 is based on the location, building square footage, linear frontage and property type of each parcel located within the Koreatown/Northgate CBD 2017, and the assessments proposed for each property are contained in *Appendix B* to the Koreatown/Northgate CBD 2017 Plan as Amended May 16, 2017 and in Section 8 of the Engineer's Report as Amended May 16, 2017 attached as *Appendix C* to the Koreatown/Northgate CBD 2017 Plan as Amended May 16, 2017.
- 12. The assessments for the entire Koreatown/Northgate CBD 2017 equal \$565,387.87 for the first year of the Koreatown/Northgate CBD 2017 and the amount chargeable to each parcel are as shown in *Appendix B* and *Appendix C* Engineer's Report to the Koreatown/Northgate CBD 2017 Plan as Amended May 16, 2017.
- 13. The Koreatown/Northgate CBD 2017 shall be in existence for a period of ten (10) years (from July 1, 2017 through June 30, 2027 as provided for in the Koreatown/Northgate CBD 2017 Plan as Amended May 16, 2017) during which a maximum 5% increase per year in the amount of the assessment on each property shall be allowable as provided for in the Koreatown/Northgate CBD 2017 Plan as Amended May 16, 2017.

- 14. The assessment shall be attached to the property and collected with the annual county property taxes, and in certain cases through a special municipal billing, and shall continue annually as provided for in the Koreatown/Northgate CBD 2017 Plan as Amended May 16, 2017 for each year that the Koreatown/Northgate CBD 2017 is in existence unless modified by the City Council on the recommendation of the Koreatown/Northgate CBD 2017 Advisory Board.
- 15. The City Clerk is directed to mail a copy of the Resolution of Intention to form the Koreatown/Northgate CBD 2017 along with the ballots (see *Exhibit B* hereto) for the written protest procedure to all affected property owners in the Koreatown/Northgate CBD 2017 in compliance with the BIMD Ordinance and Article XIII of the California Constitution and to each local Chamber of Commerce and business organization known to be located within the Koreatown/ Northgate CBD 2017, give all other notices and take all other actions required by law, and give notice of the dates of the Public Hearing and Final Action on the Petition for Formation of the Koreatown/Northgate CBD 2017 to all affected property owners in the proposed Koreatown/Northgate CBD 2017 not less than forty-five (45) days before the scheduled public hearing, and also publish the Resolution of Intention in a newspaper of general circulation in the City of Oakland once, at least seven (7) days before the public hearing. The ballots mailed to the affected property owners shall contain the procedures for the completion and return of the ballots.
- 16. A Public Hearing is set for July 18, 2017 (at 6:30 P.M. in the City Council Chambers in City Hall, located at 1 Frank H. Ogawa Plaza, Oakland California), and as may be continued by the City Council, to hear public testimony and protests, to complete the counting of the returned ballots as to the formation of the District, and to take final action as to the formation of the District.
- 17. At the Public Hearing, the testimony of interested persons for or against the establishment of the Koreatown/Northgate CBD 2017, the proposed assessment, the boundaries of the Koreatown/Northgate CBD 2017, or the furnishing of the specified types of improvements or activities will be heard.

#### 18. BALLOT PROCEDURES:

- a. Filing of BALLOTS Persons/entities who receive ballots shall mail them in or file them personally with the City Clerk's Office before the close of the July 18, 2017 Public Hearing. Ballots include an option to either vote YES in Favor of establishment or NO against establishment of the Koreatown/Northgate CBD 2017. The procedures applicable to the completion and return of the ballots are as specified in the ballot, a copy of which is attached hereto as *Exhibit B* and incorporated herein by this reference.
- b. MAJORITY PROTEST <u>If there is a majority protest, the assessment will not be imposed</u>. A majority protests exists if, upon the conclusion of the Public Hearing, ballots submitted in opposition to the Koreatown/

Northgate CBD 2017 and corresponding assessment exceed the ballots submitted in favor of the Koreatown/Northgate CBD 2017 and corresponding assessment.

- i. A protest may be made in writing by any interested person through the ballot procedure. Any protest pertaining to the regularity or sufficiency of the proceedings shall be in writing and shall clearly set forth the irregularity or defect to which the objection is made.
- ii. Every written protest shall be filed with the City Clerk at or before the time fixed for the Public Hearing. A written protest may be withdrawn in writing at any time before the conclusion of the Public Hearing.
- iii. Each written protest shall contain a description of the property in which the person subscribing the protest is interested sufficient to identify the property and, if a person subscribing is not shown on the official records of the City as the owner of the property, the protest shall contain or be accompanied by written evidence that the person subscribing is the owner of the property.
- iv. A written protest which does not comply with the requirements stated above shall not be counted in determining a majority protest.
- c. TABULATION OF BALLOTS After the close of the Public Hearing, tabulation of the ballots will be completed under the direction of the City Clerk and the results of the tabulation will be reported to the City Council. In tabulating the ballots, the ballots shall be weighted according to the proportional financial obligation upon the affected property.

IN COUNCIL, OAKLAND, CALIFORNIA, MAY 1 6 2011

#### PASSED BY THE FOLLOWING VOTE:

AYES- BROOKS, CAMPBELL WASHINGTON, GALLO, GIBSON MCELHANEY, GUILLEN, KALB, KAPLAN, and PRESIDENT REID - X

NOES- //

ABSENT-

ABSTENTION-

ATTEST///ATONDA SIMMONS

City Clerk and Clerk of the Council of the City of Oakland, California

(to the Resolution of Intention to Form the KCBD 2017 as Amended on May 16, 2017)

# KOREATOWN/NORTHGATE **COMMUNITY BENEFIT DISTRICT 2017**

Management District Plan

April 2017, as Amended on May 16, 2017



## **TABLE OF CONTENTS**

1.	EXECUTIVE SUMMARY	1-1
1.1 1.2 1.3 1.4	Goal of the Koreatown/Northgate CBD 2017Boundaries	1-1 1-1
2.	DISTRICT AT A GLANCE	2-1
2.1. 2.2. 2.3. 2.4.	ServicesAnnual Total Budget and Assessments	2-2 2-2
3.	BACKGROUND	3-1
3.1. 3.2. 3.3. 3.4.	Establishing a BIMDBIMD Name Designation	3-1 3-2
4.	DESCRIPTION OF SERVICES	4-1
4.1. 4.2. 4.3.	Marketing and Identity Enhancement (MIE) Program	4-2
5.	ANNUAL AMOUNT TO BE COLLECTED & EXPENDED	5-1
6.	METHOD OF ASSESSMENT	6-1
6.1. 6.2. 6.3. 6.4. 6.5. 6.6. 6.7. 6.8. 6.9.	Basis of Assessment General Benefit Assignment Special Benefit Point Assignment Assessment Calculation Number of Years Assessments Will Be Levied Time and Manner of Collecting Assessments Appeals Process	6-1 6-1 6-1 6-6 6-7 6-7
7.	DISTRICT MANAGEMENT	7-1
7.1. 7.2. 7.3.	Advisory Board	7-1

	Rules and Regulations	
8. A	PPENDICES	8-1
APPE	ENDIX A – BOUNDARY MAP	8-1
APPE	ENDIX B – ASSESSOR'S PARCEL LISTING	8-2
APPE	ENDIX C – ENGINEER'S REPORT	8-3

#### 1. EXECUTIVE SUMMARY

#### 1.1. The Koreatown/Northgate Community Benefit District

Summary: City of Oakland (the "City") property owners along Telegraph Avenue from 20th Street to Interstate 580, and the City of Oakland City Council (the City Council") approved the formation of the Koreatown/Northgate Community Benefit District of 2007 – a business improvement management district (BIMD), pursuant to Chapter 4.48 of the City's Municipal Code – in 2007 for a ten-year period (the "2007 CBD"). Since formation, Koreatown Oakland, the nonprofit Koreatown/Northgate CBD Management Corporation (the "Management") has been working with



the community to provide special services that benefit property by providing a Sidewalk Operations Program and a Marketing and Identity Enhancement Program. In 2017, property owners in the 2007 CBD, and other owners located in the proposed expanded boundaries, will be asked to establish the funding for services provided through the BMID for an additional 10-year period.

#### 1.2. Goal of the Koreatown/Northgate CBD 2017

The goal of the Koreatown/Northgate Community Benefit District 2017 (the "2017 CBD") is to provide a long-term, stable and equitable means of funding the Sidewalk Operations Program and the Marketing and Identity Enhancement Program, as described in Section 4, herein.

#### 1.3. Boundaries

The proposed new 2017 CBD boundaries include property in three Benefit Zones, described below:

#### Benefit Zone 1 (Telegraph Avenue)

Property fronting Telegraph Avenue from 20<sup>th</sup> Street to Interstate 580, plus the parking structure west of Telegraph Avenue between Sycamore Street and 27<sup>th</sup> Street. This largely reflects the area of the 2007 CBD.

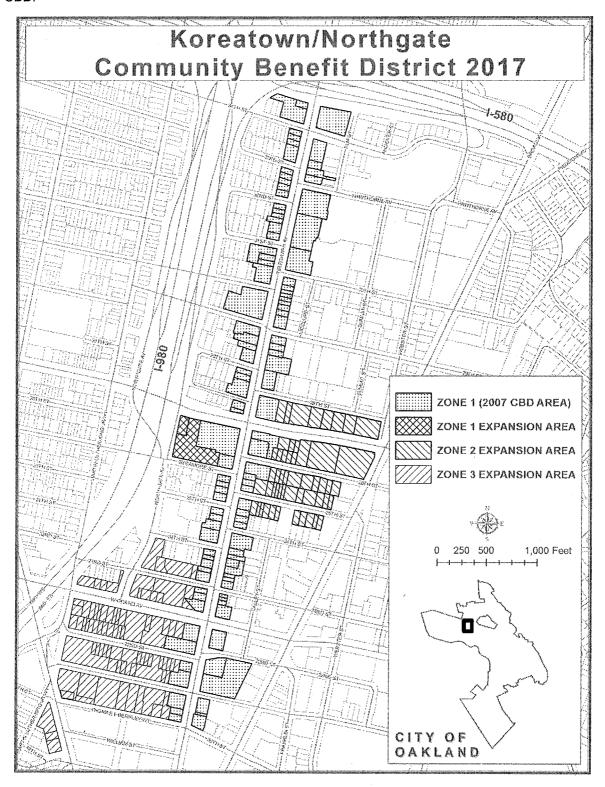
#### Benefit Zone 2 (Art Zone)

Property along 25<sup>th</sup> Street from Telegraph Avenue to Broadway (but not including those parcels fronting Broadway), 26<sup>th</sup> Street from Telegraph Avenue to Broadway, and the north side of 27<sup>th</sup> Street from Telegraph Avenue to Broadway. This does not include any property fronting Telegraph included in Benefit Zone 1.

#### Benefit Zone 3 (Downtown West)

Property along the north side of 20<sup>th</sup> Street from Telegraph Avenue to San Pablo Avenue, 21<sup>st</sup> Street from Telegraph Avenue to San Pablo Avenue, 22<sup>nd</sup> Street from Telegraph Avenue to Martin Luther King, Jr. Way, West Grand Avenue from Telegraph Avenue to Martin Luther King, Jr. Way, 23<sup>rd</sup> Street from Telegraph Avenue to Northgate Avenue, and the west side of San Pablo Avenue from 19<sup>th</sup> Street to 20<sup>th</sup> Street. This does not include any property fronting Telegraph included in Benefit Zone 1.

The following page shows the proposed boundaries of the 2017 CBD, and how it relates to the 2007 CBD.



## 1.4. Management District Plan Overview

The Management District Plan is the result of the work of property owners dedicated to improving the Koreatown/Northgate area within the City of Oakland. The Management District Plan includes an updated and expanded boundary, annual budget, assessment methodology, and district management guidelines.

#### 2. DISTRICT AT A GLANCE

In 2007, property owners established a BIMD for a ten-year operational term. Based on the success of the prior district, property owners have shown support to establish a new BIMD with updated and expanded boundaries and adjustments to the assessment methodology.

# 2.1. Koreatown/Northgate Community Benefit District 2017 Boundaries

The proposed boundaries include property in three Benefit Zones, described below:

#### Benefit Zone 1 (Telegraph Avenue)

Property fronting Telegraph Avenue from 20<sup>th</sup> Street to Interstate 580, plus the parking structure west of Telegraph Avenue between Sycamore Street and 27<sup>th</sup> Street. The properties included in this Benefit Zone are the same as for the 2007 CBD, except for the addition of said parking structure. There are 173 properties, 17,171 linear front feet, and 1,479,599 1,412,384 building square feet within Benefit Zone 1.



#### Benefit Zone 2 (Art Zone Expansion Area)

Property along 25<sup>th</sup> Street from Telegraph Avenue to Broadway (but not including those parcels fronting Broadway), 26<sup>th</sup> Street from Telegraph Avenue to Broadway, and the north side of 27<sup>th</sup> Street from Telegraph Avenue to Broadway. This does not include any property fronting Telegraph included within Benefit Zone 1. This Benefit Zone adds 72 properties, 4,830 linear front feet, and 399,625 building square feet to the 2017 CBD as compared to the 2007 CBD.

#### Benefit Zone 3 (Downtown West Expansion Area)

Property along the north side of 20<sup>th</sup> Street from Telegraph Avenue to San Pablo Avenue, 21<sup>st</sup> Street from Telegraph Avenue to San Pablo Avenue, 22<sup>nd</sup> Street from Telegraph Avenue to Martin Luther King, Jr. Way, West Grand Avenue from Telegraph Avenue to Martin Luther King, Jr. Way, 23<sup>rd</sup> Street from Telegraph Avenue to Northgate Avenue, and the west side of San Pablo Avenue from 19<sup>th</sup> Street to 20<sup>th</sup> Street. This does not include any property fronting Telegraph included within Benefit Zone 1. This Benefit Zone adds 204 properties, 8,511 linear front feet, and 962,707 building square feet to the 2017 CBD as compared to the 2007 CBD.

Refer to Appendix A for a proposed boundary map that more fully provides a description of the BIMD's boundaries.

#### 2.2. Services

The improvements, maintenance, and activities provided in this Management District Plan include the provision of the Sidewalk Operations Program and the Marketing and Identity Enhancement Program, as well as various management activities to support those efforts, as further described in Section 4, herein.

#### 2.3. Annual Total Budget and Assessments

The total proposed annual operating budget for Fiscal Year 2017/18 is \$650,000.00 \$585,000.00. Assessment revenue of \$628,208.75 \$565,387.87 provides 96.49% 96.65% of the annual operating budget. The remaining portion of the annual operating budget will be generated from sources other than assessments, such as any CBD-earned revenues, fundraising, grants, donations, and in-kind donations. No funds of the City will be used to supplement the annual budget of the 2017 CBD.



Any surplus monies from the 2007 CBD, as of December 31, 2017, to be carried over to the 2017 CBD can only be used to benefit those properties within the 2007 CBD. If this is not practical, such surplus monies will be refunded to property owners in the 2007 CBD in proportion to how they were assessed in the 2007 CBD.

The assessment calculation for each property utilizes a combination of land use, street front footage, and building square footage. Section 6 of this Management District Plan provides a more detailed procedure of the annual assessment calculation.

#### 2.4. Term

If established, assessments would be collected for ten years (July 1, 2017, through June 30, 2027). Expenditure of those collected assessments can continue for up to six months after the end of the assessment collection period (December 31, 2027), at which point the 2017 CBD would terminate, if not renewed.

#### 3. BACKGROUND

Property owners establish special assessment districts to provide a constant funding source for various improvements, maintenance, and activities that benefit properties within a defined geographical area. The improvements, maintenance, and activities can include providing enhanced cleaning and maintenance services, improving security, providing for marketing activities to promote and revitalize an area, and other programs found to benefit an area. The ongoing revenue stream for the improvements, maintenance, and activities comes from the annual assessments funded by properties within the special assessment district. The process by which special assessment districts are formed is outlined below.

# 3.1. What is a Business Improvement Management District (BIMD)?

A BIMD is a special assessment district that provides for the levy and collection of assessments on properties within a geographically defined area. Assessment revenue collected from the benefitting properties pays the costs associated with the improvements, maintenance, and activities provided to the BIMD area. In Oakland, the legislation that allows for the establishment of a BIMD is by Title 4, Chapter 4.48 of the City's Municipal Code (the "Code").

A BIMD established under the Code may be administered, by the City Administrator's designation, by an owners' non-profit management corporation. The owners' non-profit management corporation administers or implements the activities and improvements specified in the management district plan. The City Council appointed CBD advisory board shall make a recommendation to the City Council on the expenditure of revenues derived from the levy of assessments, on the classification of properties applicable, and on the method and basis of levying the assessments. The advisory board shall also cause to be prepared a report of each fiscal year for which assessments are to be levied and collected. The annual report shall contain, but is not limited to, any proposed changes in the CBD boundaries or any benefit zones within the district; the improvement and activities to be provided for that fiscal year; an estimate of the cost of providing the improvements and the activities for that fiscal year, the method and basis of levying the assessment; the amount of any surplus or deficit revenues to be carried over from a previous fiscal year, and the amount of any contributions to be made from sources other than assessments levied pursuant to this part. In Oakland, the City Council must authorize the formation and establishment of the BIMD and the City will enter into a written agreement with the owners' non-profit management corporation and provide for the levy and collection of the annual assessments.

Many BIMDs are also commonly called Community Benefit Districts, or CBDs.

#### 3.2. Establishing a BIMD

The Code provides the legal framework for establishing this BIMD. As part of the formation proceedings, proponents prepare a Management District Plan in accordance with Section 4.48.06 of the Code. The Management District Plan must contain, but is not limited to, the following required elements:

- A map of the district in sufficient detail to locate each parcel of property within the district;
- The name of the proposed district:
- A description of the boundaries of the district, including the boundaries of any benefit zones, proposed for the establishment or extension of the district in a manner sufficient to identify the lands included. Under no circumstances shall the boundaries of a proposed district overlap with the boundaries of another existing district created pursuant to this part. Nothing in this part prohibits the boundaries of a district created pursuant to this part to

- overlap with other assessment districts established pursuant to other provisions of law including, but not limited to, the Parking and Business Improvement Area Law of 1989;
- The improvements and activities proposed for each year of operation of the district and the maximum cost thereof;
- The total annual amount proposed to be expended for improvements, maintenance and operations;
- The proposed source or sources of financing including the proposed method and basis of levying the assessment in sufficient detail to allow each property owner to calculate the amount of the assessment to be levied against his or her property;
- The time and manner of collecting the assessments;
- Any proposed rules and regulations to be applicable to the district.

#### 3.3. BIMD Name Designation

The name designation of this proposed BIMD is the Koreatown/Northgate Community Benefit District 2017 (the "2017 CBD").

#### 3.4. Timeline for Implementation and Completion of the District

The 2017 CBD assessment will be effective beginning July 1, 2017, and ending June 30, 2027. District operations will begin in January 2018 and end in December 2027.

#### 4. DESCRIPTION OF SERVICES

The 2017 CBD will provide for the ongoing provision of the Sidewalk Operations Program, Marketing and Identity Enhancement Program, and management activities all located within the boundaries of the 2017 CBD.

#### 4.1. Sidewalk Operations Program

The 2017 CBD plans to implement a comprehensive program that aims to ensure the maximum possible cleanliness of sidewalks, curbs, fixtures, and buildings throughout the 2017 CBD boundaries. Through the utilization of managed services, the Sidewalk Operations Program will strive for a clean and litterfree area that significantly reduces graffiti or other signs of decay. The goal is for property owners, merchants, and residents alike to maintain a sense of pride throughout the KONO area. Cleanliness is crucial to the growth of an aesthetically pleasing and vibrant community.


The 2017 CBD's Sidewalk Operations Program includes regular sidewalk and gutter sweeping, scheduled steam cleanings, refuse removal, graffiti removal, and streetscape improvements. The following sidewalk operations will be carried out:

#### Benefit Zone 1 (Enhanced Level of Service)

- Regular sidewalk and gutter sweeping six times per week
- Sidewalk steam cleaning two times per year
- Reporting and removal of illegal dumping as needed; assessed daily
- Reporting and removal of graffiti within 24-48 hours
- Weed removal from tree wells, frontage of buildings, gutters, and sidewalks monthly
- Beautification and streetscape improvements
- Private security patrol officer as needed
- Installation and use of closed circuit television (CCTV)
- Reporting incidents of crime to the City

#### Benefit Zones 2 and 3 (Base Level of Service)

- Regular sidewalk and gutter sweeping three times per week
- Sidewalk steam cleaning one time per year
- Reporting and removal of illegal dumping as needed; assessed daily
- Reporting and removal of graffiti within 24-48 hours
- Weed removal from tree wells, frontage of buildings, gutters, and sidewalks monthly
- Beautification and streetscape improvements
- Private security patrol officer as needed
- Installation and use of CCTV
- Reporting incidents of crime to the City



#### 4.2. Marketing and Identity Enhancement (MIE) Program



In order to promote the unique character of the KONO neighborhood, the 2017 CBD will implement a Marketing and Identity Enhancement Program.

The Marketing and Identity Enhancement Program will promote the 2017 CBD's properties and businesses through specially targeted programs and initiatives. In addition, these activities will contribute to the economic and social vitality of the area, and help with the recruitment and retention of businesses and other entities. 2017 CBD stakeholders view marketing activities as especially useful and necessary during a time of economic downturn, and to help the area stabilize itself and grow during prosperous economic times.

The 2017 CBD will also support the creation and production of special events that draw visitors into the 2017 CBD as a means of additional exposure, including the First Friday event, not to exceed amounts indicated in the below MIE budget category. The First Friday event and the 2017 CBD shall also remain as separate legal entities and there shall be no co-mingling of funds between the First Friday event and the 2017 CBD.

The 2017 CBD will program special events and conduct marketing activities in various parts of the 2017 CBD. The 2017 CBD marketing and promotion services will make sure new visitors, employees, patrons, and residents know about area attractions and will help them enjoy their experience in the 2017 CBD. The 2017 CBD plans to include other marketing initiatives, as appropriate, and as budget resources allow.

In addition, the 2017 CBD will promote the 2017 CBD as a clean, safe, and vibrant area for businesses, visitors, and residents, while also supporting business growth.

The Marketing and Identity Enhancement Program will carry out the following tasks:

#### Benefit Zones 1 and 2 (Enhanced Level of Service)

- Special and retail events including Oakland First Friday event, as described above
- Maintenance and updating of the KONO website
- Advertising for businesses within the 2017 CBD
- Communications
- Business attraction/retention

#### Benefit Zone 3 (Base Level of Service)

- Maintenance and updating of the KONO website
- Advertising for businesses within the 2017 CBD
- Communications
- Business attraction/retention

#### 4.3. Management and Operations

In addition to the costs to maintain and service the 2017 CBD improvements mentioned above, the Management will incur costs for staff time and expense related to the programs mentioned above, as well as the administration of the 2017 CBD. Staff time includes oversight and coordination of both Management and contractor provided services, annual tax roll preparation, and addressing property owner questions and concerns. These activities are directly related to the 2017 CBD and improvements within the 2017 CBD, and without them the improvements could not be efficiently completed or properly maintained on an ongoing basis.

The Management's effectiveness in forming and maintaining relationships with the community is a vital component to the success of the 2017 CBD. A strong community relations effort emphasizes the importance of positive relationships within the 2017 CBD and encourages maximum community involvement. The Management will also afford the opportunity to garner other material, grants, and financial support for the improvements, maintenance, and activities of the 2017 CBD.

Regular activities, initiatives, resources that support this task include:

- A dedicated staff who will serve as a focal point and advocate for the 2017 CBD
- Office expenses including accounting, rent, utilities, office supplies, insurance, legal, and other professional services related to 2017 CBD activities

# 5. ANNUAL AMOUNT TO BE COLLECTED & EXPENDED

The estimated cost budget for the first operating year of the 2017 CBD (January 1, 2018 through December 31, 2018) to be levied in Fiscal Year 2017/2018 is as follows:

Description	FY 2017/2018 Budget
Operating Costs:	
Sidewalk Operations Program	\$357,500.00 <u>\$321,750.00</u>
Marketing and Identity Enhancement Program	<del>97,500.00</del> <u>87,750.00</u>
Operating Reserve	<del>32,500.00</del> 29,250.00
Total Operating Costs	\$4 <del>87,500,00</del> \$438,750.00
Incidental Costs:	
2017 CBD Administration Costs <sup>1</sup>	\$162,500.00 <u>\$146,250.00</u>
Total Incidental Costs	\$ <del>162,500.00</del> \$146,250.00
Total Operating and Incidental Costs	\$6 <del>50,000.00</del> \$ <u>585,000.00</u>

Includes assessment engineering, 2017 CBD administration, County Auditor/Controller fees, and 1% City administrative fee.

Any surplus monies from the 2007 CBD, as of December 31, 2017, to be carried over to the 2017 CBD can only be used to benefit those properties within the 2007 CBD. If this is not practical, such surplus monies will be refunded to property owners in the 2007 CBD in proportion to how they were assessed in the 2007 CBD.

The 2018 estimated operating budget will be funded as follows:

Description of Revenue Source	FY 2017/18 Revenue Amount
FY 2017/18 Assessment Revenue	\$ <del>628,208.75</del> \$565,387.87
Contribution for General Benefit (4.47% of Total Operating Costs) 1	<u>21,791.25</u> <u>19,612.13</u>
Total FY 2017/2018 Annual Revenue \$650,000.00 \$585.	

<sup>(1)</sup> Comprised of additional funds generated from sources other than assessments, such as 2017 CBD-earned revenues, fundraising, grants, donations, and in-kind donations. Total Operating Costs include Direct Operation and Maintenance Costs and Reserve Costs.

Each fiscal year beginning Fiscal Year 2018/2019, the maximum allowable assessment rate per special benefit point may increase by up to five percent (5.00%) based on demonstrated need and a recommendation by the 2017 CBD advisory board in its annual report to the City and on City Council approval. The annual assessment cannot exceed the actual costs to operate the 2017 CBD in any given year.

Based upon a maximum possible annual assessment increase of 5.0%, beginning July 1, 2018, the total annual maximum assessment revenue each year for each of the 10-years is described in the following table:

Year	Fiscal Year	Total Maximum Annual Assessment Revenue <sup>1</sup>	
1	2017/2018	\$ <del>628,208.75</del> \$565,387.87	
2	2018/2019	659,619.19 593,657.26	
3	2019/2020	692,600.15 623,340.12	
4	2020/2021	<del>727,230.15</del> 654,507.13	
5	2021/2022	<del>763,591.66</del> 687,232.48	
6	2022/2023	<del>801,771.25</del> 721,594.11	
7	2023/2024	841,859.81_ 757,673.81	
8	2024/2025	883,952.80 795,557.50	
9	2025/2026	928,150.44 <u>835,335.38</u>	
10	2026/2027	974,557.96 877,102.15	
	Total:	\$ <del>7,901,542.16</del> \$ <del>7,111,387.81</del>	

<sup>(1)</sup> Based upon assigned Special Benefit Points in FY 2017/2018. Property characteristics may change from year-to-year, which can affect the calculation of Special Benefit Points in future years. If total 2017 CBD Special Benefit Points increase in future years due to development, land use classification changes, etc., the maximum assessment revenue may increase accordingly.

## 6. METHOD OF ASSESSMENT

#### 6.1. Source(s) of Funding

The levy and collection of annual assessments upon property within the 2017 CBD provides the primary funding source for the improvements, services, and activities previously outlined. The Management will also generate additional funds from sources other than annual assessments on properties within the 2017 CBD. These funds may include 2017 CBD-earned revenues, fundraising, grants, donations, and in-kind donations.

The 2017 CBD will not issue bonds to finance any of the improvements, services, and activities provided by the 2017 CBD.

#### 6.2. Basis of Assessment

The benefits provided to real property within the 2017 CBD relate to the improvements, services, and activities carried out by the Management and more fully described in Section 4, herein.

#### 6.3. General Benefit Assignment

General benefit is a benefit to the public at large resulting from the implementation of 2017 CBD services. The amount of general benefit that is provided from the 2017 CBD improvements, services, and activities cannot be funded by assessments within the 2017 CBD. It has been determined that 4.47% of the total benefits from the 2017 CBD improvements, services, and activities are considered to accrue to the public at large. Accordingly, 95.53% of the benefits from the 2017 CBD improvements, services, and activities are considered to provide special benefits to the properties within the 2017 CBD and thus could be subject to assessment therein. Please see the City of Oakland Koreatown/Northgate Community Benefit District 2017 Engineer's Report (the "Engineer's Report"), included as Appendix C, for a more detailed discussion of the calculation of the general benefit.

#### 6.4. Special Benefit Point Assignment

Each of the parcels within the 2017 CBD receives a special benefit from the improvements. Each parcel that has a special benefit conferred upon it, as a result of the maintenance and operation of improvements, is identified and the proportionate special benefit derived by each identified parcel is determined in relationship to the total benefits from the maintenance and operation of the improvements.

The total costs of maintenance and operation, less the amount of general benefit identified, will be assessed to the parcels within the 2017 CBD based on the benefit points assigned to each parcel. To assess special benefit appropriately, it is necessary to relate parcels of different land uses, location, and proximity to improvements. Please see the Engineer's Report, included as Appendix C, for a more detailed discussion of the special benefit point assignment.

Benefit points are assigned based upon not only the property's location to the 2017 CBD improvements, maintenance, and activities, but also the property's existing land use designation and pedestrian traffic associated with those different land uses. Those property land uses that are more likely to generate and attract activity receive a greater benefit from the 2017 CBD's improvements, maintenance, and activities when compared to those properties that do not generate as much traffic. 2017 CBD improvements, maintenance, and activities will be provided uniformly throughout each respective zone of service within the 2017 CBD boundaries. These clean and safe areas create an

aesthetically pleasing and safe environment for 2017 CBD properties, and those individuals utilizing 2017 CBD property, whether it is to shop, dine, live, utilize services, or visit.

#### Improved Aesthetics and Safety Benefit Points

#### Benefit Zone 1 (Enhanced Level of Service for Sidewalk Operations)

The aesthetic benefit points and safety benefit points in Benefit Zone 1 are assigned as follows:

Property Land Use	Aesthetic Benefit Points	Safety Benefit Points
Non-Residential Property	<u>1.222</u> <u>1.250</u>	1.222 <u>1.250</u>
Residential Property	<del>1.381</del> <u>1.413</u>	<del>1.381</del> <u>1.413</u>
Non-Profit / Public Property	0.183 <u>0.188</u>	0.183 <u>0.188</u>
Undeveloped Property	0.183 <u>0.188</u>	0.183 <u>0.188</u>

#### Benefit Zones 2 and 3 (Base Level of Service for Sidewalk Operations)

The aesthetic benefit points and safety benefit points for Benefit Zones 2 and 3 are assigned as follows:

Property Land Use	Aesthetic Benefit Points	Safety Benefit Points
Non-Residential Property	1.000	1.000
Residential Property	1.130	1.130
Non-Profit / Public Property	0.150	0.150
Undeveloped Property	0.150	0.150

#### **Economic Benefit Points**

Benefit Zone 1 (Enhanced Level of Service for Sidewalk Operations, Enhanced Level of Service for Marketing and Identity Enhancement Operations)

The economic benefit points for Benefit Zone 1 are assigned as follows:

Property Land Use	Economic Benefit Points
Non-Residential Property	<del>2.462</del> 2.500
Residential Property	<del>1.231</del> 1.250
Non-Profit / Public Property	<del>0.616</del> 0.625
Undeveloped Property	0.308 0.313

Benefit Zone 2 (Base Level of Service for Sidewalk Operations, Enhanced Level of Service for Marketing and Identity Enhancement Operations)

The economic benefit points for Benefit Zone 2 are assigned as follows:

Property Land Use	Economic Benefit Points
Non-Residential Property	<del>2.154</del> 2.166
Residential Property	<del>1.077</del> 1.083
Non-Profit / Public Property	<del>0.539</del> 0.542
Undeveloped Property	0.269 0.271

Benefit Zone 3 (Base Level of Service for Sidewalk Operations, Base Level of Service for Marketing and Identity Enhancement Operations)

The economic benefit points for Benefit Zone 3 are assigned as follows:

Property Land Use	Economic Benefit Points
Non-Residential Property	2.00
Residential Property	1.00
Non-Profit / Public Property	0.50
Undeveloped Property	0.25

The total benefit point assignment for each of the property land use categories in each Benefit Zone is as follows:

#### Benefit Zone 1

Property Land Use	Aesthetic Benefit Points	Safety Benefit Points	Economic Benefit Points	Total Benefit Points
Non-Residential Property	1.222 1.250	<del>1.222</del> <u>1.250</u>	<del>2.462</del> 2.500	4 <del>.906</del> <u>5.000</u>
Residential Property	1.381 <u>1.413</u>	<del>1.381</del> <u>1.413</u>	<del>1.231</del> <u>1.250</u>	3.993 <u>4.076</u>
Non-Profit/Public Property	0.183_0.188	0.183 0.188	0.616_0.625	<del>0.982</del> <u>1.001</u>
Undeveloped Property	0.183 0.188	0.183 0.188	0.308_0.313	<del>0.674</del> 0.689

#### Benefit Zone 2

Property Land Use	Aesthetic Benefit Points	Safety Benefit Points	Economic Benefit Points	Total Benefit Points
Non-Residential Property	1.000	1.000	<del>2.154</del> <u>2.166</u>	4.154_4.166
Residential Property	1.130	1.130	1.077_1.083	<del>3.337</del> <u>3.343</u>
Non-Profit/Public Property	0.150	0.150	0.539 0.542	0.839 0.842
Undeveloped Property	0.150	0.150	0.269 <u>0.271</u>	0.569 <u>0.571</u>

#### Benefit Zone 3

Property Land Use	Aesthetic Benefit Points	Safety Benefit Points	Economic Benefit Points	Total Benefit Points
Non-Residential Property	1.000	1.000	2.000	4.000
Residential Property	1.130	1.130	1.000	3.260
Non-Profit/Public Property	0.150	0.150	0.500	0.800
Undeveloped Property	0.150	0.150	0.250	0.550

#### **Parcel Factors**

The method of apportioning benefit to parcels within the 2017 CBD reflects the proportional special benefit assigned to each property from the 2017 CBD improvements, maintenance, and activities based upon the various property characteristics for each parcel as compared to other properties within the 2017 CBD. As part of the special benefit analysis various property characteristics were analyzed including street frontage, building size, land use, etc. Given that the special benefits provided by the 2017 CBD improvements, maintenance, and activities focus on aesthetic benefit, safety benefit and economic activity benefit, it was determined that linear street frontage, building square footage, and land use are the most appropriate parcel factors. Each parcel's linear street

frontage, building square footage, and land use have been used as the primary assessment variables for the calculation and assignment of parcel factors.

#### Land Use

Properties in the 2017 CBD are assigned a land use category, as further outline below, and may be reassigned if the property's land use changes.

Non-Residential Property: Non-Residential Property consists of parcels owned or leased by a profit-making entity (rather than by a government or non-profit entity) and used for commercial purposes such as retail, office, restaurant, commercial garage, or hotel/motel property.

Non-Profit Property: Non-Profit Property consists of parcels owned or used as follows:

- Includes parcels owned by non-profit entities approved under section 501(c) of the Internal Revenue Service code.
- Includes parcels that are occupied (80% or more of building square footage) by one or more non-profit corporations, as tenants.
- Includes parcels that are occupied (80% or more of building square footage) by activities that
  receive a welfare tax exemption or by an affordable housing development regulated by
  covenants or regulatory agreements with a public agency.
- Includes parcels owned by, or leased to, a public utility.

Public Property: Public Property consists of parcels owned or used as follows:

- Includes parcels owned by a state, regional, or city government entity; for example, police stations, schools, and government-owned office buildings.
- Includes parcels that are occupied (80% or more of building square footage) by one or more public entities, as tenants.

Residential Property: Residential Property consists of single-family dwellings, duplexes, triplexes, fourplexes, condominiums, and apartment units used exclusively for residential purposes.

By adjusting the assigned special benefit points assigned for each property land use category by parcel factors, a more complete picture of the proportional special benefits received by each parcel within the 2017 CBD is presented. Therefore, linear, and building factors were calculated and assigned for each parcel in the 2017 CBD according to the formulas below:

#### Linear Factor

Given the linear nature of the cleaning and public safety improvements, maintenance, and activities, each parcel within the 2017 CBD is assigned a linear factor that is equal to the parcel's linear street frontage that receives ongoing 2017 CBD cleaning and public safety improvements, maintenance, and activities.

In order to create a factor to account for the many variations in frontages throughout the 2017 CBD, the minimum frontage for City properties was considered. Pursuant to the City's Planning Code, each lot shall have a frontage of at least 25 linear feet for most of the zoning uses within the 2017 CBD. Utilizing the prescribed minimum frontage as set forth in the City's Planning Code, a linear factor is calculated for each parcel based upon the assigned linear street footage for the parcel divided by 25:

Parcel's Linear = Parcel's Assigned / 25		=		1	25
--	--	---	--	---	----

There are several parcels throughout the 2017 CBD that share the same area footprint, with each of these parcels being assigned a separate Assessor's Parcel Number by the Alameda County Assessor's office. For those areas that include multiple Assessor's Parcels, each Assessor's Parcel's assigned linear street frontage shall be calculated by allocating the total linear street frontage for the area equally (or on another rational basis) to each Assessor's Parcel located on the footprint of that area.

#### **Building Factor**

Buildings throughout the 2017 CBD range from a single-story structure to a large building with multiple stories. In order to create a factor to account for the many variations in the buildings, the minimum lot size for the area was considered. In the KONO area, the majority of the buildings within the 2017 CBD cover most or the entire footprint of the lot. Pursuant to the City's Planning Code, each lot shall have an area of at least 4,000 square feet for most zoning uses. Utilizing the prescribed minimum lot square footage as set forth in the City's Planning Code, a building factor is calculated for each parcel based upon the assigned building square footage for the parcel divided by 4,000:

Building Factor =	Parcel's Assigned Building Square Footage	/	4,000
-------------------	--	---	-------

#### **Total Special Benefit Points Calculation**

The formula below shows the total special benefit points calculation for each parcel within the 2017 CBD:

1 = 1	(Linear Factor + Building Factor)	x	Total Benefit Points Assignment
-------	--------------------------------------	---	------------------------------------

#### **Total 2017 CBD Special Benefit Points**

The total special benefit points for the 2017 CBD at this time are 6,406.18 6,412.580.

#### 6.5. Assessment Calculation

The method of assessment is discussed in detail in Engineer's Report and is summarized below:

Total Costs to be Assessed / Total 2017 CBD Special Benefit Points =
Assessment Rate per Special Benefit Point

\$628,208.75<u>\$565,387.87</u> / 6,406.18<u>6,412.580</u> = \$98.06293<u>\$88.16856</u>

Parcel's Assessment = \$86,69908 \$88.16856 x Parcel's Total Special Benefit Points

#### 6.6. Number of Years Assessments Will Be Levied

The proposed term for the 2017 CBD is set at 10 years. The assessment will be effective July 1, 2017, through June 30, 2027 (Fiscal Year 2017/18 up through and including Fiscal Year 2026/27). Expenditure of collected assessments may continue for up to six months after June 30, 2027, if the district is not renewed. In order to authorize the levy and collection of assessments after Fiscal Year 2026/27, the City and Management will need to go through the renewal process pursuant to the Code.

#### 6.7. Time and Manner of Collecting Assessments

Each property owner pays a share of the cost of the 2017 CBD improvements, maintenance, and activities based on an assessment formula. The payment is collected twice yearly, through the property tax bill. The 2017 CBD assessment, including any delinquent assessment and related interest and penalties, will be received by the Tax Collector of the County of Alameda. The Tax Collector shall transfer the assessment payments to the City for distribution to the 2017 CBD for the funding of the improvements, services, and activities described in this Management District Plan. Any assessment on a property that does not receive a property tax bill from the County of Alameda will be billed-directly by the City.

#### 6.8. Appeals Process

The City Manager may assist with the resolution of any discrepancies in individual assessment amounts or calculations. The City Manager reserves the right to:

- Conduct reviews of existing primary data; verify assessment data as compiled by any
  consultant, subcontractor or other party hired by the Management; and perform field or onsite inspections to verify the accuracy of existing or secondary data, or to investigate the
  claim of any property owner in the 2017 CBD.
- Recalculate the assessment amount due and direct the Alameda County Auditor-Controller to respond appropriately.
- Upon the request of the City, the 2017 CBD Management shall promptly complete requests for an investigation of discrepancies and make all reasonable efforts to obtain additional documentation related to the assessment upon any or all of the properties for which a correction or adjustment is requested.

#### 6.9. Assessor's Parcel Listing

Appendix B of this Management District Plan provides a listing of all of the Assessor's Parcels, including the Assessor's Parcel Number, Site Address, Land Use Classification, Building Square Footage, Street Front Footage, Special Benefit Points, and Fiscal Year 2017/18 Assessment subject to the 2017 CBD annual assessment.

#### 7. DISTRICT MANAGEMENT

#### 7.1. Koreatown/Northgate CBD Management Corporation

Koreatown Oakland, acting as the Koreatown/Northgate 2017 CBD Management Corporation (the "Management"), is a non-profit organization whose membership consists of the parcel owners that are assessed under the 2017 CBD, and is the "designated non-profit organization" as outlined in Section 4.48.160 and will administer the 2017 CBD through an agreement with the City.

The Management is charged with the day-to-day operations of the 2017 CBD.

#### 7.2. Advisory Board

Prior to adopting a resolution establishing the 2017 CBD, the City Council shall appoint an advisory board, as outlined in Section 4.48.190 of the Code. The advisory board will be distinct from the Management and shall make a recommendation to the City Council on the expenditure of revenues derived from the levy of assessments, on the classification of properties applicable, and on the method and basis of levying the assessments.

The Management will recommend members to serve on the advisory board. Advisory board membership will be designed to equitably represent all stakeholders and areas of the 2017 CBD, with specific provisions that at least one member of the advisory board shall be a business licensee within the 2017 CBD who is not also a property owner within the 2017 CBD. Stakeholders shall develop an equitable board of directors structure, which represents residential parcel owners, as well as commercial property owners of various sizes.

Each year, the CBD advisory board shall prepare a report for each Fiscal Year, except the first year, for which assessments are levied and collected to pay the costs of the improvements, services, and activities described in the report. Each annual report must be filed with the City Clerk per Section 4.48.200 of the Code; each report shall contain or provide, but not be limited to the following:

- Any proposed changes in the boundaries of the 2017 CBD or in any benefit zones within the district.
- The improvements and activities to be provided for that fiscal year;
- An estimate of the cost of providing the improvements and the activities for that fiscal year;
- The method and basis of levying the assessment in sufficient detail to allow each real property owner to estimate the amount of the assessment to be levied against his or her property for that fiscal year;
- The amount of any surplus or deficit revenues to be carried over from a previous fiscal year;
- The amount of any contributions to be made from sources other than assessments levied pursuant to the Code.

The City Council may approve the annual report as filed, or the City Council may modify any particulars contained in the report, and then approve it as modified. Given the potential resulting impact to an assessment levy, any changes to the improvements, services, and/or activities require City Council approval. Any modification to the annual report shall be made pursuant to Section 4.48.140 of the Code, except that any proposed increase in the amount of the levy above levels previously noticed and approved must be approved as provided in Sections 4.48.070 through 4.48.140 of the Code. However, the City Council cannot approve a change in the basis and method of levying assessments that would impair an authorized or executed contract to be paid from the revenues derived from the levy of assessments.

#### 7.3. Public Access

The advisory board and the 2017 CBD management corporation are both required to comply with specified state open meeting and public records laws, the Ralph M. Brown Act (the "Brown Act"), commencing with Section 54950 of the Government Code, and the California Public Records Act, commencing with Section 6250 of the Government Code. Ralph M. Brown Act compliance is required when 2017 CBD business is heard, discussed, or deliberated, and the California Public Records Act compliance is required for all documents relating to 2017 CBD business.

#### 7.4. Rules and Regulations

Pursuant to the Code, the Management may establish rules and regulations that uniquely apply to the 2017 CBD. A few initial rules and regulations should be employed in the administration of the 2017 CBD:

- Following the formation of the 2017 CBD, the CBD advisory board should consider developing a policy for competitive bidding as it pertains to contracted services for the 2017 CBD. The policy will aim to maximize service quality, efficiency, and cost effectiveness.
- Any stakeholder who serves on the advisory board shall recuse themselves from any vote in
  which a potential conflict of interest is apparent. Such potential conflicts include, but are not
  limited to: prioritizing capital improvement projects which result in special benefit to specific
  property owners, prioritization of services to benefit a particular owner or group of owners,
  hiring or selecting the relatives of advisory board members.
- As previously noted, meetings of the advisory board shall be open to all stakeholders paying into the 2017 CBD and are subject to the Brown Act. Regular financial reports shall be submitted to advisory board members and made available upon request by the membership. Sub-committee meetings of the Management shall be open and encourage participation among various stakeholders, business owners, and community members. The advisory board shall retain the right to enter into executive session for reasons including, but not limited to: legal matters, personnel issues, etc.
- The Management will create a number of policies which will help the advisory board to
  effectively manage the 2017 CBD. Such policies may include, but not be limited to: a
  decision-making policy, use of banner policy, special event underwriters policy, use of logo
  policy, and an economic hardship policy.

#### 7.5. Dissolution

The 2017 CBD, when there is no indebtedness, outstanding and unpaid, incurred to accomplish any of the purposes of the 2017 CBD, may be disestablished by resolution by the City Council in either of the following circumstance:

- (1) If the City Council finds there has been misappropriation of funds, malfeasance, or a violation of law in connection with the management of the 2017 CBD, it shall notice a hearing on disestablishment.
- (2) During the operation of the 2017 CBD, there shall be a 30-day period each year in which assessed property owners may request disestablishment of the 2017 CBD. The first such period shall begin one year after the date of establishment of the 2017 CBD and shall continue for a 30-day period. The next such 30-day period shall begin two years after the date of the establishment of the 2017 CBD. Each successive year of operation of the 2017 CBD shall have such a 30-day period. Upon the written petition of the owners of real property in the area who pay more than 30 percent of the assessments levied, the City Council shall notice a hearing on disestablishment. The City Council shall notice a hearing on disestablishment.

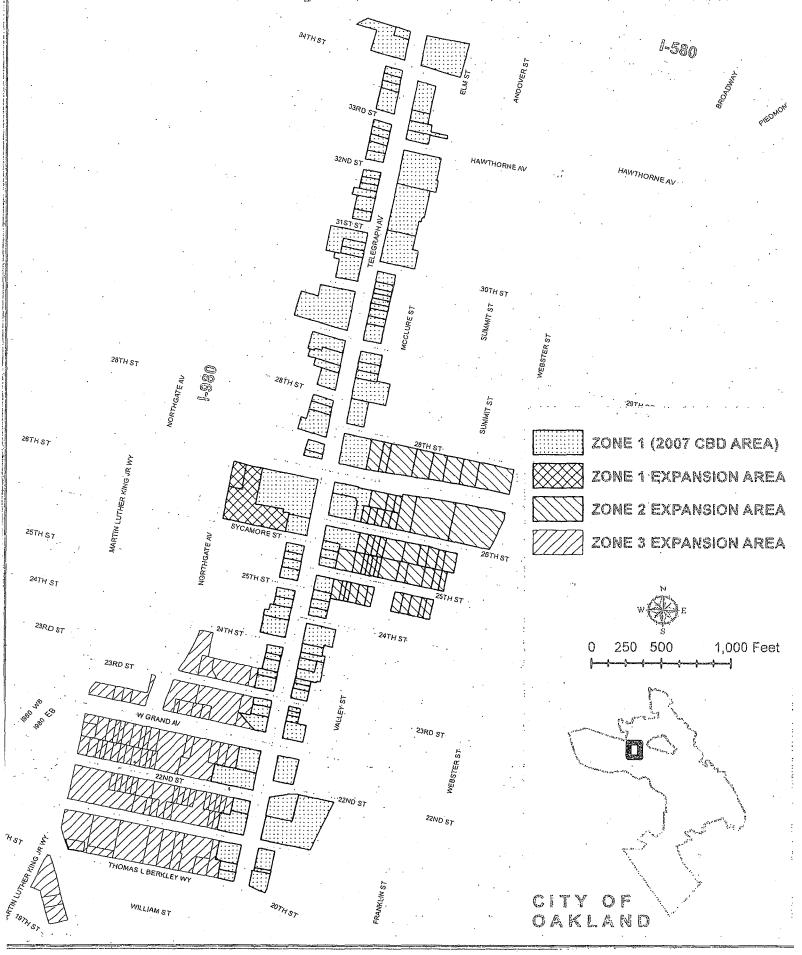
The City Council shall adopt a resolution of intention to disestablish the 2017 CBD prior to the public hearing. The resolution shall state the reason for the disestablishment, shall state the time and place of the public hearing, and shall contain a proposal to dispose of any assets acquired with the revenues of the assessments levied within the 2017 CBD. The public hearing shall be held not less than 30-days or more than 60-days after the adoption of the resolution of intention.

Upon the disestablishment of the 2017 CBD, any remaining revenues derived from the levy of assessments, or any revenues derived from the sale of assets acquired with the revenues, shall be refunded to the owners of the property then located and operating within the 2017 CBD in which assessments were levied by applying the same method and basis that was used to calculate the assessments levied in the fiscal year in which the district was disestablished. If the disestablishment occurs before and assessment is levied for the fiscal year, the method and basis that was used to calculate the assessment levied in the immediate prior fiscal year shall be used to calculate the amount of refund.

## 8. APPENDICES

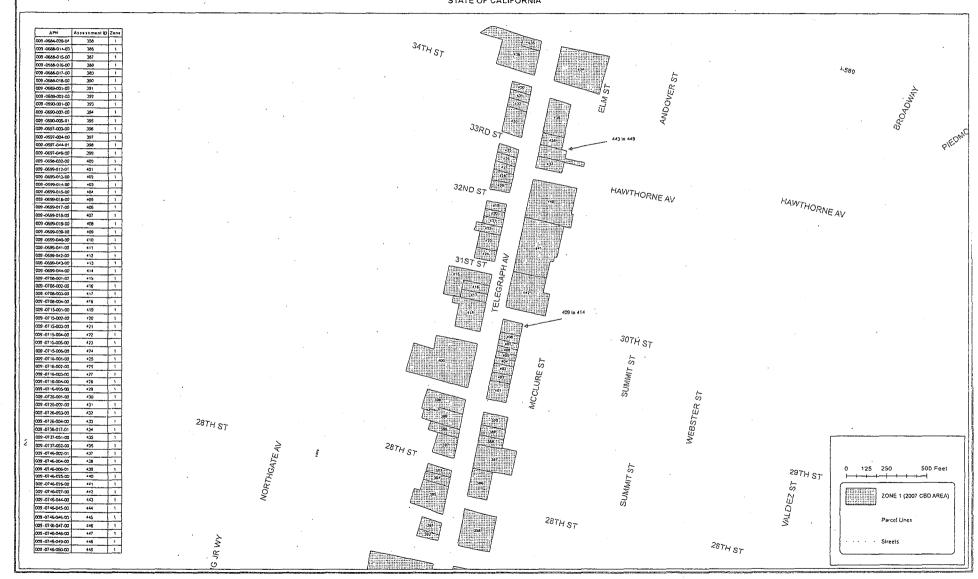
## APPENDIX A – BOUNDARY MAP

# Koreatown/Northgate Community Benefit District 2017



## BOUNDARIES OF KOREATOWN/NORTHGATE COMMUNITY BENEFIT DISTRICT 2017

CITY OF OAKLAND COUNTY OF ALAMEDA STATE OF CALIFORNIA



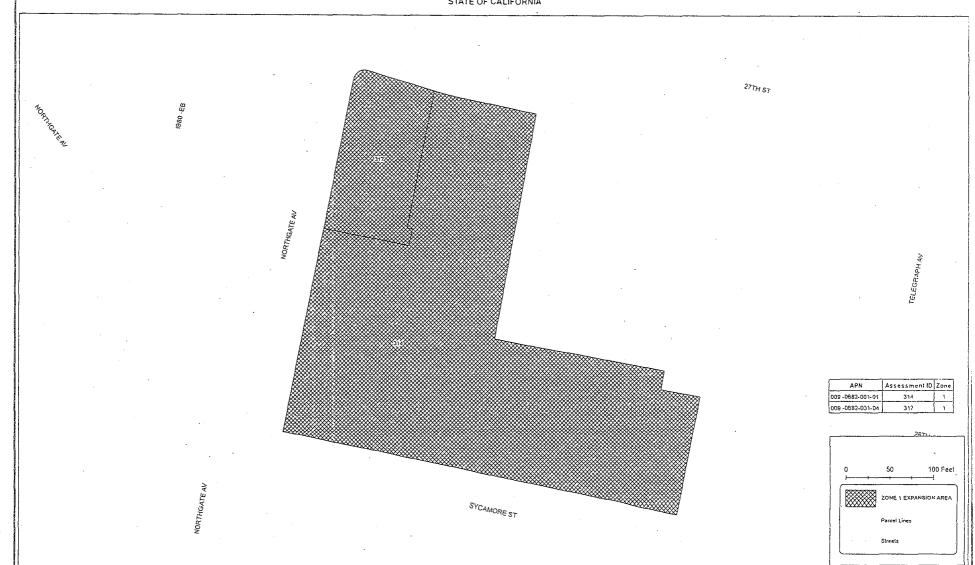
## BOUNDARIES OF KOREATOWN/NORTHGATE COMMUNITY BENEFIT DISTRICT 2017

CITY OF OAKLAND COUNTY OF ALAMEDA STATE OF CALIFORNIA

APN	Assessment ID Zone	APN Assessment ID Zone	.1		-OTH ST			
008 -0645-001-02	20 1	008 -0689-001-00 171 1	f				28TH ST	
008 -0645-004-00	21 1	008 -0689-002-00 172 1	1				-,	
008 -0645-005-00	22 1	008 -0689-003-00 173 1	1					
08 -0647-001-00	30 1	008 -0589-004-00 174 1		315			2,7	
08 -0647-002-00	31 1	008 -0689-005-00 175 1	1				N.	
	<del></del>		f	553			ža	
08 -0648-011-03	68 1	008 -0689-006-00 176 1	4				VALDEZST	
08-0648-016-03		008 -0690-001-00 177 1	1				Z	
008 -0549-001-01	70 1	008 -0690-002-00 178 }	J , ~	SYCAMOR-				
008 -0649-001-02	71 1	008 -0690-003-00 179 1	1	SYCAMORE ST STREET STRE				
08-0549-010-00	72 1	008 -0690-004-00 180 1		ù Fara	•			
008 -0658-001-00	73 t	008 -0690-005-00 181 1	1			26TH ST		
008 -0658-006-02	74 1	008 -0690-006-00 182 1	$\mathcal{E}$	ORTHGATE		2014 ST		
008 -0658-007-00	75 1	008 -0690-007-00 183 1	I É					
00-800-800-800	76 1	008 -0590-008-00 184 1	۳ څ	S 25TH ST				
008-0658-009-01	77 1	008 -0690-009-00 185 1	١	2			•	
008 -0659-002-01	78 1	008 -0690-010-00 186 1	L '		. 2			
008 -0659-003-02	79 1	008-0690-011-00 187 1	1	146	25TH ST			
	<del></del>		í.					
008-0660-002-00	109 1	008 -0690-012-00 188 1	4	ON 257H ST				
008 -0660-003-05	110 1	008 -0690-013-00 189 1	4					
008 -0660-055-00	122 1	008 -0691-001-00 190 1	1	247H ST 186 6235				
008-0560-056-00		008 -0691-002-00 191 1	_	136	24TH ST			
008 -0660-057-00	124. 1	008-0691-003-00 192 1	J					
008-0660-058-00	125	008-0691-004-00 193 1	Fig. 1				EZ ST. ORIN DR	
008 -0660-059-00	126 1	008 -0691-005-00 194 1	f	28 4 142			7 2	
008-0664-001-00	127 1	008 -0691-006-00 195 1	T -				RIN RIN	
008 -0664-002-00	128 1	008 -0691-007-00 196 1	1	122 to 126			VALDEZ (	
008-0564-004-01	129	008-0691-008-00 197 1	t ·	122 to 126			<u>a</u> .	
008 -0664-005-00	130 1	008-0691-009-00 198 1	1				Al	
008 -0664-006-00			1	b				•
	131 1	008-0691-010-00 199 1	1	S			25	£.
008-0665-001-01	136 1	008 -0591-011-00 200 1	4 147.				>	25
008 -0565-012-00	137 1	008 -0691-012-00 201 1	W GRAND AV	WALLEY ST			WAVERLY 6	HARRISONST
008 -0665-013-00	138 1	008 -0691-013-00 202 1	1	S Company of the second	20m~		.VE	$S_{\mathcal{S}}$
008 -0565-014-00	·	008 -0692-001-00 203 1	1		23RD ST		N.	<u>Ž</u>
008-0565-015-01	140 1	008 -0692-002-00 204 [	1				-a	A.
008 -0665-016-03	. 141 1	008-0692-003-00 205 1	1		<b>├</b> ~			<i>X</i>
008 -0665-017-00	142 1	008 -0692-004-00 206 1	1		S			
008 -0665-018-00	143 1	008 -0692-005-00 207 1	f.		#			
008 -0574-019-00	144 1	008 -0692-006-00 208 1	222-		75			
008 -0674-020-00	145 1	008 -0697-007-00 209 1	22ND ST	( )	ģ			
008-0674-021-00	146 1	008 -0692-008-00 210 1	ſ		WEBSTER ST		GD.	
008 -0674-022-01	147 1	008-0692-009-00 211 1	1	321	_		GRAND AV	
008 -0675-001-00	159 1	008-0692-010-00 212 1	1	22ND ST			-	
008 -0675-002-00	150 1	008-0692-011-00 213 1	f.				Į.	
008 -0675-003-00	161		Ĺ		22ND ST			
	<del></del>	<del></del>	1		- 01			ora
008 -0676-001-00	162 1	008 -0692-013-00 215 1	i				0 .	125 250 500 Fe
008 -0676-002-01	163 1	009-0682-001-02 315 1	4					<del></del>
008 -0676-002-02	164 1	009 -0582-002-00 316 1	i .		•		\ f <b>a</b>	
008 -0676-003-00	165 1	009 -0683-018-00 330 1	1				· 1   [[[[]]]	ZONE 1 (2007 CBD ARE
008 -0688-001-00	166 1	009-0683-019-00 331 1	I .				Commo	لتنتنت
008 -0688-002-00	167 1	009 -0683-020-00 332 1	AS L BERKLEY WY					Descriptions
008 -0688-003-00	168 1	009 -0583-021-01 333 1	I DERKLEY WY				( (	Parcel Lines
008 -0688-004-00	169		1		57		1.1	
008 -0688-005-00		009 -0684-011-00 353 I 009 -0684-012-01 354 I	f.		INKLIN S		11 -	· · · Sireeis
			1		€		1 1	

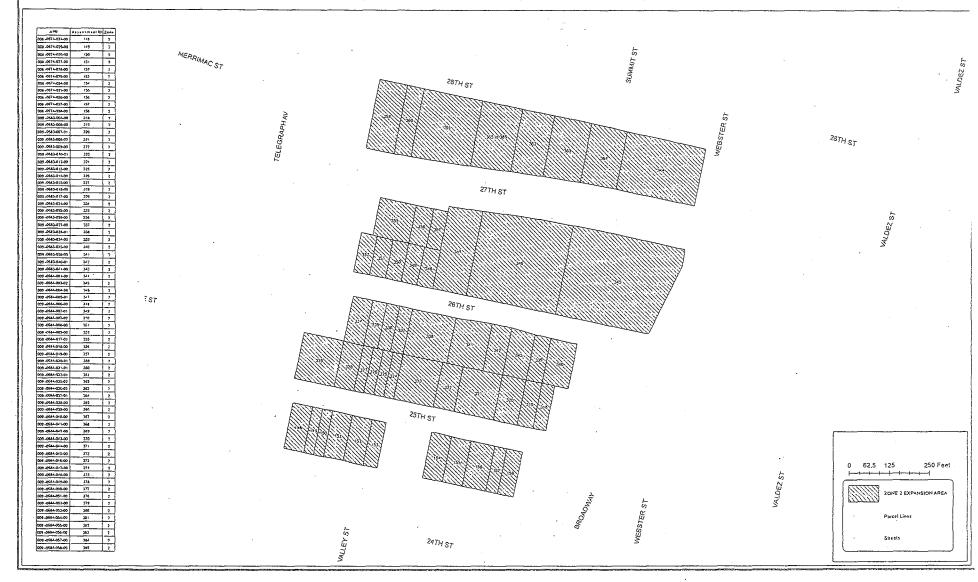
# BOUNDARIES OF KOREATOWN/NORTHGATE COMMUNITY BENEFIT DISTRICT 2017

CITY OF OAKLAND COUNTY OF ALAMEDA STATE OF CALIFORNIA



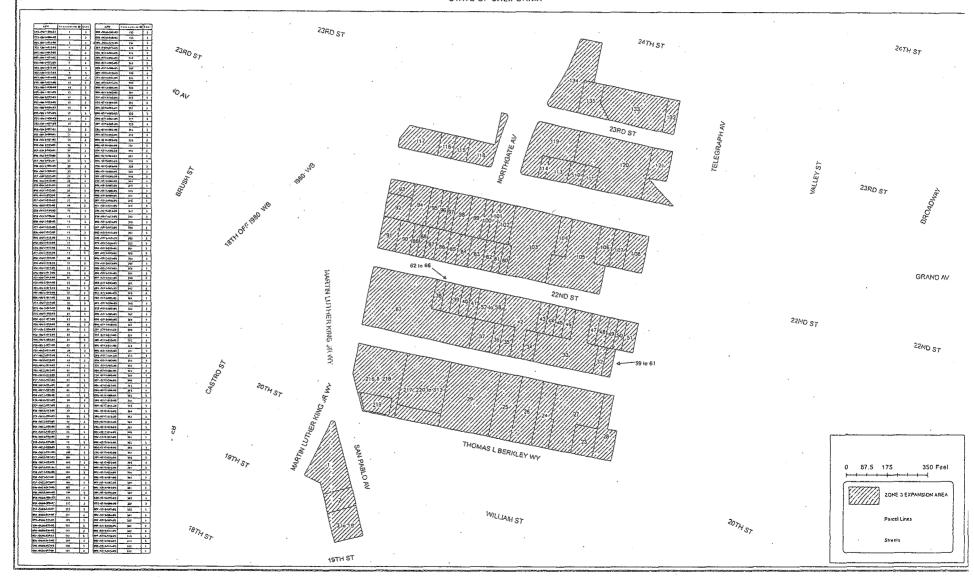
# BOUNDARIES OF KOREATOWN/NORTHGATE COMMUNITY BENEFIT DISTRICT 2017

CITY OF OAKLAND COUNTY OF ALAMEDA STATE OF CALIFORNIA



# BOUNDARIES OF KOREATOWN/NORTHGATE COMMUNITY BENEFIT DISTRICT 2017

CITY OF OAKLAND COUNTY OF ALAMEDA STATE OF CALIFORNIA



# APPENDIX B - ASSESSOR'S PARCEL LISTING

APN	Area	Site	Classification	Front Footage	Building Area	(B) Linear Factor	(C) Building Factor	(D) Total Benefit Points	(A) Total Special Benefit Points	Assessment
003 -0041-001-01		1955 SAN PABLO AVE	Non-Profit/Public Property	445	60,238	17.797	15.060	0.800	26.285	\$2,317.51
003 -0041-004-00		1917 SAN PABLO AVE	Non-Residential	60	10,093	2.400	2.523	4.000	19.693	1,736.30
003 -0041-011-00 003 -0041-012-00		S 1901 SAN PABLO AVE S 1905 SAN PABLO AVE	Non-Residential Non-Residential	6 6	1,207 962	0.250 0.250	0.302 0.241	4.000 4.000	2.207 1.962	194.59 172.99
003 -0041-013-00		1907 SAN PABLO AVE	Non-Residential	6	998	0.250	0.250	4.000	1.998	176.16
003 -0041-014-00	Zone 3	1911 SAN PABLO AVE	Non-Residential	6	1,006	0.250	0.252	4.000	2.006	176.87
003 -0041-015-00		3 1913 SAN PABLO AVE	Non-Residential	6	1,068	0.250	0.267	4.000	2.068	182.33
003 -0041-016-00 003 -0041-017-00		I 1915 SAN PABLO AVE I 1909 SAN PABLO AVE #A	Non-Residential Residential	6 6	1,068 686	0.250 0.250	0.267 0.172	4.000 3.260	2.068 1.374	182.33 121.15
003 -0041-017-00		1909 SAN PABLO AVE #B	Residential	6	829	0.250	0.207	3.260	1.491	131.43
003 -0041-019-00	Zone 3	1909 SAN PABLO AVE #C	Residential	6	544	0.250	0.136	3.260	1.258	110.95
003 -0041-020-00 003 -0041-021-00		1909 SAN PABLO AVE #D	Residential	6	506	0.250	0.127	3.260	1.227	108.22
003 -0041-021-00		I 1909 SAN PABLO AVE #E I 1909 SAN PABLO AVE #F	Residential Residential	6 6	465 633	0.250 0.250	0.116 0.158	3.260 3.260	1.194 1.331	105.27 117.34
003 -0041-023-00		1909 SAN PABLO AVE #G	Residential	6	647	0.250	0.162	3.260	1.342	118.35
003 -0041-024-00		1909 SAN PABLO AVE #H	Residential	6	490	0.250	0.123	3.260	1.214	107.07
003 -0041-025-00 003 -0041-026-00		I 1909 SAN PABLO AVE #I I 1909 SAN PABLO AVE #J	Residential Residential	6 6	515 499	0.250 0.250	0.129 0.125	3.260 3.260	1.235 1.222	108.86 107.71
003 -0041-027-00		1909 SAN PABLO AVE	Common Area		-	-	-	-	1.222	-
008 -0645-001-02		2025 TELEGRAPH AVE	Non-Residential	246	7,158	9.820	1.790	5.000	58,048	5,117.98
008 -0645-004-00	Zone 1		Non-Residential	50	2 000	2.000	- 0.005	5,000	10.000	881.68
008 -0645-005-00 008 -0645-007-01		2003 TELEGRAPH AVE 528 THOMAS L BERKLEY WAY	Non-Residential Residential	153 79	3,860 21,469	6.107 3.174	0.965 5.367	5.000 3.260	35.359 27.843	3,117.55 2,454.91
008 -0645-009-01		548 THOMAS L BERKLEY WAY	Non-Profit/Public Property	108	13,388	4.315	3.347	0.800	6.130	540.46
008 -0645-027-02		21ST ST	Non-Profit/Public Property	150		6.000		0.800	4.800	423.22
008 -0645-028-05 008 -0645-033-01		556 THOMAS L BERKLEY WAY 5525 21ST ST	Non-Residential Non-Residential	148 240	25,777 15,400	5.937 9.619	6.444 3.850	4.000 4.000	49.525	4,366.55 4,750.22
008 -0645-035-00		520 THOMAS L BERKLEY WAY	Non-Residential	105	13,083	4.198	3.271	4.000	53.877 29.876	2,634.16
008 -0645-036-01		THOMAS L BERKLEY WA	Non-Profit/Public Property	346	7,574	13.848	1.894	0.800	12.593	1,110.30
008 -0647-001-00		2125 TELEGRAPH AVE	Non-Profit/Public Property	176	-	7.040	-	1.001	7,047	621.36
008 -0647-002-00 008 -0647-004-00		2101 TELEGRAPH AVE 526 21ST ST	Non-Profit/Public Property Residential	284 30	61,824 2,810	11.365 1.200	15.456 0.703	1.001 3.260	26.848 6.202	2,367.15 546.83
008 -0647-009-02		540 21ST ST	Non-Profit/Public Property	268	82,900	10.720	20.725	0.800	25.156	2,217.97
008 -0647-011-00		562 21ST ST	Undeveloped	40	-	1.600	-	0.550	0.880	77.59
008 -0647-013-00 008 -0647-014-00		570 21ST ST 600 21ST ST	Residential	40 30	2,883	1.600	0.721	3.260	7.566	667.05
008 -0647-015-00		610 21ST ST	Residential Undeveloped	70	2,487	1.200 2.800	0.622	3.260 0.550	5.939 1.540	523.62 135.78
008 -0647-022-00		627 22ND ST	Residential	30	3,941	1.183	0.985	3.260	7.069	623.28
008 -0647-024-00		613 22ND ST	Residential	32	1,295	1.262	0.324	3.260	5.170	455.79
008 -0647-025-00 008 -0647-026-00		611 22ND ST 603 22ND ST	Residential Residential	· 30	2,465 2,320	1.200 1.200	0.616 0.580	3.260 3.260	5.921 5.803	522.04 511.63
008 -0647-028-04		585 22ND ST	Undeveloped	120	2,320	4.800	0.560	0.550	2.640	511.62 232.76
008 -0647-030-00	Zone 3	567 22ND ST	Residential	30	1,942	1.200	0.486	3.260	5.495	484.46
008 -0647-031-00		561 22ND ST	Residential	30	2,376	1.200	0.594	3.260	5.848	515.65
008 -0647-032-00 008 -0647-033-00		557 22ND ST 551 22ND ST	Undeveloped Residential	30 31	2,241	1.200 1.240	0.560	0.550 3.260	0.660 5.869	58.19 517.44
008 -0647-036-00		537 22ND ST	Residential	29	2,406	1.160	0.602	3.260	5.742	506.31
008 -0647-037-00		533 22ND ST	Residential	32	2,474	1.280	0.619	3.260	6.189	545.68
008 -0647-038-00 008 -0647-039-00		529 22ND ST 525 22ND ST	Residential Residential	30 30	2,458 2,718	1.200 1.200	0.615 0.680	3.260	5.915	521.54
008 -0647-040-00		517 22ND ST	Residential	40	5,476	1.600	1.369	3.260 3.260	6.127 9.679	540.22 853.38
008 -0647-041-00		589 22ND ST	Residential	15	1,246	0.600	0.312	3.260	2.971	261.99
008 -0647-042-00 008 -0647-043-00		591 22ND ST 593 22ND ST	Residential	15	1,342	0.600	0.336	3.260	3.050	268.89
008 -0647-044-00		595 22ND ST	Residential Residential	15 15	1,291 1,386	0.600 0.600	0.323 0.347	3.260 3.260	3.008 3.086	265.23 272.05
008 -0647-045-00	Zone 3	597 22ND ST	Residential	15	1,246	0.600	0.312	3.260	2.971	261.99
008 -0647-046-00		599 22ND ST	Residential	15	1,342	0.600	0.336	3.260	3.050	268.89
008 -0647-047-00 008 -0647-048-00		22ND ST 522 21ST ST	Common Area Residential	15	1,360	0.600	0.340	3.260	3.064	270.18
008 -0647-049-00		522 21ST ST	Residential	15	1,364	0.600	0.341	3.260	3.068	270.47
008 -0647-050-00		522 21ST ST	Common Area	-	-		-	-	-	
008 -0647-052-00 008 -0647-053-00		619 22ND ST 619 22ND ST	Residential Residential	7 7	867 701	0.293	0.217	3.260	1.663	146.60
008 -0647-054-00		619 22ND ST	Residential	7	818	0.293 0,293	0.175 0.205	3.260 3.260	1.527 1.623	134.68 143.08
008 -0647-055-00		619 22ND ST	Residential	7	741	0.293	0.185	3.260	1.560	137.55
008 -0647-056-00 008 -0647-057-00		619 22ND ST 635 22ND ST	Common Area	-	-	-		-		-
008 -0648-011-03		495 22ND ST	Non-Profit/Public Property Non-Residential	596 273	117,770 2,115	23.822 10.904	29,443 0,529	0.800 5.000	42.612 57.164	3,757.03 5,040.09
008 -0648-016-03		2100 TELEGRAPH AVE	Non-Profit/Public Property	630	72,065	25.200	18.016	1.001	43.259	3,814.12
008 -0649-001-01		2040 TELEGRAPH AVE	Non-Residential	210	3,403	8.381	0.851	5.000	46.157	4,069.60
008 -0649-001-02 008 -0649-010-00		2022 TELEGRAPH AVE 2016 TELEGRAPH AVE	Non-Residential Non-Profit/Public Property	19 201	1,635	0.760 8.022	0.409	5.000	5.844	515.25
008 -0658-001-00		491 23RD ST	Residential	90	9,440	3.600	2.360	1.001 4.076	8.030 24.294	707.98 2,141.99
008 -0658-006-02		2250 TELEGRAPH AVE	Undeveloped	213	-	8.531	•	0.689	5.878	518.23
008 -0658-007-00		2270 TELEGRAPH AVE	Non-Residential	37	2,405	1.480	0.601	5.000	10.407	917.55
008 -0658-008-00 008 -0658-009-01		2272 TELEGRAPH AVE 2200 TELEGRAPH AVE	Non-Residential Non-Residential	25 375	3,400 616	1.000 15.020	0.850 0.154	5.000 5.000	9.250 75.869	815.58 6,689.24
008 -0659-002-01	Zone 1	2225 TELEGRAPH AVE	Non-Residential	253	1,731	10.103	0.433	5.000	52.678	4,644.57
008 -0659-003-02		2201 TELEGRAPH AVE	Non-Profit/Public Property	351	50,752	14.032	12.688	1.001	26.747	2,358.24
008 -0659-011-00 008 -0659-012-00		588 22ND ST 592 22ND ST	Residential Residential	27 25	2,533 2,540	1.080 1.000	0.633 0.635	3.260 3.260	5.585 5.330	492.44 469.95
008 -0659-013-00	Zone 3	596 22ND ST	Non-Profit/Public Property	35	-,040	1.400	-	0.800	1.120	98.75
008 -0659-014-00	Zone 3	600 22ND ST	Residential	50	6,132	2,000	1.533	3.260	11.518	1,015.49
008 -0659-015-00 008 -0659-016-00		614 22ND ST 618 22ND ST	Residential Residential	40 35	2,026	1.600	0.507	3.260	6.867	605.47
008 -0659-017-00		622 22ND ST	Residential Residential	35 40	2,787 2,014	1.400 1.600	0.697 0.504	3.260 3.260	6.835 6.857	602.67 604.61
008 -0659-018-00	Zone 3	626 22ND ST	Undeveloped	35	-	1,400	-	0.550	0.770	67.89
008 -0659-019-00 008 -0659-020-00		630 22ND ST 634 22ND ST	Residential	25	1,055	1.000	0.264	3.260	4.120	363.24
008 -0659-021-00		640 22ND ST	Residential Residential	25 49	1,177 3,165	1.000 1.967	0.294 0.791	3.260 3.260	4.219 8.993	372.01 792.86
008 -0659-022-00	Zone 3	22ND ST	Undeveloped	60	-1.00	2.408	-	0.550	1.324	116.75
008 -0659-023-00	Zone 3	2126 M L KING JR WAY	Undeveloped	-	-	-	-	0.550	•	-

APN	Area	Site	Classification	Front Footage	Building Area	(B) Linear Factor	(C) Building Factor	(D) Total Benefit Points	(A) Total Special Benefit Points	Assessment
008 -0659-024-00		645 W GRAND AVE	Non-Residential	85	8,000	3.397	2.000	4.000	21.589	1,903.45
008 -0659-025-00		3 641 W GRAND AVE	Non-Residential	60	15,000	2.400	3.750	4.000	24.600	2,168.95
008 -0659-026-00		3 635 W GRAND AVE	Non-Residential	40	2,945	1.600	0.736	4.000	9.345	823.94
008 -0659-027-00 008 -0659-028-00		3 631 W GRAND AVE 3 625 W GRAND AVE	Residential Residential	25 25	1,003 2,958	1.000 1.000	0.251 0.740	3.260 3.260	4.077 5.671	359.50 499.98
008 -0659-029-00		3 619 W GRAND AVE	Residential	50	2,936	2.000	0.740	3.260	8,163	719.72
008 -0659-030-00		611 W GRAND AVE	Residential	50	8,244	2.000	2.061	3.260	13.239	1,167.25
008 -0659-031-00		3 597 W GRAND AVE	Undeveloped	25		1.000	-	0.550	0.550	48.49
008 -0659-032-00		5 593 W GRAND AVE	Undeveloped	25	-	1.000	-	0.550	0.550	48.49
008 -0659-033-00		3 589 W GRAND AVE	Residential	50	4,111	2.000	1.028	3.260	9.870	870.26
008 -0659-037-01		5 557 W GRAND AVE	Non-Residential	299	39,903	11.960	9.976	4.000	87.743	7,736.17
008 -0659-038-00		3 549 W GRAND AVE 3 545 W GRAND AVE	Residential	40	9,505	1.600	2.376	3.260	12.963	1,142.89
008 -0659-041-01 008 -0659-042-00		5 545 W GRAND AVE 5 533 W GRAND AVE	Non-Profit/Public Property Residential	288 50	96,702 2,821	11.520 2.000	24.176 0.705	0.800 3.260	28,556 8,819	2,517.78 777.57
008 -0659-043-00		5 525 W GRAND AVE	Residential	50	2,536	2.000	0.634	3.260	8.587	757.09
008 -0659-044-00		3 521 W GRAND AVE	Residential	67	11,076	2.660	2.769	3,260	17.699	1,560.45
008 -0660-002-00		2269 TELEGRAPH AVE	Non-Profit/Public Property	56	17,052	2.228	4.263	1.001	6.498	572.91
008 -0660-003-05		2251 TELEGRAPH AVE	Undeveloped	148		5.922	. <u>.</u>	0.689	4.080	359.76
008 -0660-008-02		S 550 W GRAND AVE	Non-Residential	50	2,002	2.000	0.501	4.000	10.002	881.86
008 -0660-009-02 008 -0660-012-03		3 556 W GRAND AVE 3 568 W GRAND AVE	Non-Residential Non-Residential	50 75	1,960 5,475	2.000 3.000	0.490 1.369	4.000 4.000	9.960 17.475	878.16 1,540.75
008 -0660-014-04		5 572 W GRAND AVE	Non-Residential	25	1,925	1.000	0.481	4.000	5.925	522.40
008 -0660-021-03		626 W GRAND AVE	Non-Residential	50	2,541	2.000	0.635	4.000	10.541	929.38
008 -0660-023-03		632 W GRAND AVE	Non-Residential	50	3,080	2.000	0.770	4.000	11.080	976.91
008 -0660-024-03		640 W GRAND AVE	Non-Residential	137	2,262	5.467	0.566	4.000	24.129	2,127.44
008 -0660-038-03		600 W GRAND AVE	Non-Residential	289	3,969	11.555	0.992	4.000	50.188	4,425.02
008 -0660-043-02		3 557 23RD ST	Non-Residential	386	5,432	15.426	1.358	4.000	67.136	5,919.28
008 -0660-052-03 008 -0660-052-04		B W GRAND AVE B 517 23RD ST	Non-Profit/Public Property Non-Residential	417 184	3,056	16.680 7.356	0.764	0.800 4.000	13.344 32.480	1,176.52 2,863.71
008 -0660-055-00		2273 TELEGRAPH AVE	Non-Profit/Public Property	35	5,023	1.409	1.256	1.001	2.667	235.18
008 -0660-056-00		2273 TELEGRAPH AVE	Residential	35	1,544	1.409	0.386	4.076	7.316	645.08
008 -0660-057-00		2273 TELEGRAPH AVE	Residential	35	657	1.409	0.164	4.076	6.413	565.39
008 -0660-058-00		2273 TELEGRAPH AVE	Residential	35	853	1.409	0.213	4.076	6.612	583.00
008 -0660-059-00		2273 TELEGRAPH AVE	Common Area	•	•		-			<del>.</del>
008 -0664-001-00		TELEGRAPH AVE	Undeveloped	136		5.440	-	0.689	3.748	330.48
008 -0664-002-00 008 -0664-004-01		2331 TELEGRAPH AVE 2321 TELEGRAPH AVE	Non-Residential Undeveloped	33 65	3,132	1.300 2.615	0.783	5.000 0.689	10.415	918.31
008 -0664-005-00		2315 TELEGRAPH AVE	Residential	37	4,997	1.471	1.249	4.076	1.802 11.088	158.84 977.61
008 -0664-006-00		2305 TELEGRAPH AVE	Non-Residential	185	7,605	7.391	1.901	5.000	46.459	4,096.21
008 -0664-007-00		514 23RD ST	Residential	40	2,886	1.600	0.722	3.260	7.568	667.27
008 -0664-010-03		540 23RD ST	Non-Profit/Public Property	186	32,630	7.440	8.158	0.800	12.478	1,100.20
008 -0664-048-00		NORTHGATE AVE	Non-Profit/Public Property	438	-	17.516	•	0.800	14.012	1,235.46
008 -0664-049-00		552 23RD ST	Non-Profit/Public Property	108	44.007	4.320	2 200	0.800	3.456	304.68
008 -0665-001-01 008 -0665-012-00		2370 TELEGRAPH AVE 2308 TELEGRAPH AVE	Non-Residential Non-Residential	292 148	11,607 11,683	11.664 5.932	2.902 2.921	5.000 5.000	72.829 44.265	6,421.24
008 -0665-013-00		2318 TELEGRAPH AVE	Non-Residential	30	1,800	1.200	0.450	5.000	8.250	3,902.82 727.43
008 -0665-014-00		TELEGRAPH AVE	Non-Residential	28	625	1.120	0.156	5.000	6.382	562.67
008 -0665-015-01		2328 TELEGRAPH AVE	Non-Residential	58	12,530	2.320	3.133	5.000	27,263	2,403.76
008 -0665-016-03	Zone 1	2330 TELEGRAPH AVE	Non-Residential	62	4,011	2.480	1.003	5.000	17.415	1,535.43
008 -0665-017-00	Zone 1		Residential	33	4,944	1.320	1.236	4.076	10.419	918.60
008 -0665-018-00		2354 TELEGRAPH AVE	Non-Residential	50	2,808	2.000	0.702	5.000	13.511	1,191.22
008 -0674-019-00 008 -0674-020-00		2408 TELEGRAPH AVE 2416 TELEGRAPH AVE	Non-Residential Non-Residential	150 50	8,686 7,694	5,990 2,010	2.172	5.000 5.000	40.805	3,597.76
008 -0674-021-00		2426 TELEGRAPH AVE	Non-Residential	50	3,169	2.000	1.924 0.792	5.000	19.668 13.962	1,734.12 1,231.01
008 -0674-022-01		2434 TELEGRAPH AVE	Non-Residential	191	10,901	7.654	2.725	5.000	51.896	4,575.56
008 -0674-024-00		489 25TH ST	Non-Residential	50	6,000	2.000	1.500	4.166	14.581	1,285.58
008 -0674-025-00		483 25TH ST	Non-Residential	25	2,075	1.000	0.519	4.166	6.327	557.86
008 -0674-026-00		481 25TH ST	Non-Residential	25	2,975	1.000	0.744	4.166	7.264	640.50
008 -0674-027-00		477 25TH ST	Non-Residential	50	5,950	2.000	1.488	4.166	14.529	1,280.99
008 -0674-028-00 008 -0674-029-00		471 25TH ST	Non-Residential	50 35	9,750	2.000	2.438	4.166	18.487	1,629.94
008 -0674-034-00		469 25TH ST 447 25TH ST	Non-Residential Residential	50	4,046 7,366	1.400 2.000	1.012 1.842	4.166 3.343	10.046 12.842	885.76 1,132.27
008 -0674-035-00		443 25TH ST	Non-Residential	50	5,950	2.000	1.488	4.166	14.529	1,281.00
008 -0674-036-00	Zone 2	437 25TH ST	Non-Residential	60	7,021	2.400	1.755	4.166	17.311	1,526.28
008 -0674-037-00		433 25TH ST	Undeveloped	30	-	1.200	-	0.571	0.685	60.41
008 -0674-038-00		427 25TH ST	Undeveloped	40	-	1.600	-	0.571	0.914	80.55
008 -0675-001-00		2447 TELEGRAPH AVE 2435 TELEGRAPH AVE	Non-Residential	150	13,746	6.000	3.437	5.000	47.183	4,160.09
008 -0675-002-00 008 -0675-003-00		2429 TELEGRAPH AVE	Non-Residential	50	4,500	2.000	1.125	5.000	15.625	1,377.67
008 -0676-001-00		509 SYCAMORE ST	Non-Residential Non-Residential	70 150	5,456 13,500	2.800 6.000	1.364 3.375	5.000 5.000	20.821 46.876	1,835.72 4,132,95
008 -0676-002-01		2525 TELEGRAPH AVE	Non-Residential	40	3,600	1.600	0.900	5.000	12.500	1,102.11
008 -0676-002-02		2519 TELEGRAPH AVE	Non-Residential	. 50	3,620	2.000	0.905	5.000	14.525	1,280.66
008 -0676-003-00		2505 TELEGRAPH AVE	Non-Profit/Public Property	162	9,580	6.472	2.395	1.001	8.876	782.54
008 -0688-001-00		2421 TELEGRAPH AVE	Non-Residential	5	1,131	0.198	0.283	5.000	2.406	212.14
008 -0688-002-00		2421 TELEGRAPH AVE	Non-Residential	5	1,015	0.198	0.254	5.000	2.261	199.36
008 -0688-003-00 008 -0688-004-00		2421 TELEGRAPH AVE 2421 TELEGRAPH AVE	Non-Residential	5	948	0.198	0.237	5.000	2.177	191.97
008 -0688-005-00		TELEGRAPH AVE	Non-Residential Common Area	5	1,397	0.198	0.349	5.000	2.739	241.46
008 -0689-001-00		2407 TELEGRAPH AVE #201	Residential	5	903	0.198	0.226	4.076	1.729	152.45
008 -0689-002-00		2407 TELEGRAPH AVE #202	Residential	5	672	0.198	0.168	4.076	1.494	131.70
008 -0689-003-00		.2407 TELEGRAPH AVE #203	Residential	5	899	0.198	0.225	4.076	1.725	152.09
008 -0689-004-00		2407 TELEGRAPH AVE #204	Residential	5	943	0,198	0.236	4.076	1.770	156.05
008 -0689-005-00		2407 TELEGRAPH AVE #205	Residential	5	846	0.198	0.212	4.076	1.671	147.33
008 -0689-006-00 008 -0690-001-00		2407 TELEGRAPH AVE #206 2407 TELEGRAPH AVE #301	Residential Residential	5 5	599 897	0.198 0.198	0.150 0.224	4.076 4.076	1.419 1.723	125.14 151.91
008 -0690-001-00		2407 TELEGRAPH AVE #301 2407 TELEGRAPH AVE #302	Residential	5	649	0.198	0.224	4.076	1.470	129.63
008 -0690-003-00		2407 TELEGRAPH AVE #303	Residential	5	931	0.198	0.102	4.076	1.758	154.97
008 -0690-004-00	Zone 1	2407 TELEGRAPH AVE #304	Residential	5	944	0.198	0.236	4.076	1.771	156.14
008 -0690-005-00		2407 TELEGRAPH AVE #305	Residential	5	846	0.198	0.212	4.076	1.671	147.33
008 -0690-006-00		2407 TELEGRAPH AVE #306	Residential	5	843	0.198	0.211	4.076	1.668	147.06
008 -0690-007-00 008 -0690-008-00		2407 TELEGRAPH AVE #307 2407 TELEGRAPH AVE #308	Residential Residential	5 5	897 838	0.198	0.224	4.076	1.723	151.91 146.61
000-0090-000	20116 1	AND TELEGRAPH AVE #300	residentiai	5	838	0.198	0.210	4.076	1.663	146.61


APN	Area		Classification	Front Footage	Building Area	(B) Linear Factor	(C) Bullding Factor	(D) Total Benefit Points	(A) Total Special Benefit Points	Assessment
008 -0690-009-00		1 2407 TELEGRAPH AVE #309	Residential	5	715	0.198	0.179	4.076	1.538	135.56
008 -0690-010-00 008 -0690-011-00		1 2407 TELEGRAPH AVE #310 1 2407 TELEGRAPH AVE #311	Residential Residential	5 5	628 534	0.198 0.198	0.157 0.134	4.076 4.076	1.449 1.353	127.75 119.30
008 -0690-012-00		1 2407 TELEGRAPH AVE #312	Residential	5	646	0.198	0.162	4.076	1.467	129.36
008 -0690-013-00	Zone	1 2407 TELEGRAPH AVE #313	Residential	5	627	0.198	0.157	4.076	1.448	127.66
008 -0691-001-00		1 2407 TELEGRAPH AVE #401	Residential	5	897	0.198	0.224	4.076	1.723	151.91
008 -0691-002-00 008 -0691-003-00		1 2407 TELEGRAPH AVE #402 1 2407 TELEGRAPH AVE #403	Residential Residential	5 5	649 931	0.198 0.198	0.162 0.233	4.076 4.076	1.470 1.758	129.63 154.97
008 -0691-003-00		1 2407 TELEGRAPH AVE #404	Residential	5	944	0.198	0.236	4.076	1.771	156.14
008 -0691-005-00		1 2407 TELEGRAPH AVE #405	Residential	5	846	0.198	0.212	4.076	1.671	147.33
008 -0691-006-00		1 2407 TELEGRAPH AVE #406	Residential	5	843	0.198	0.211	4.076	1.668	147.06
008 -0691-007-00 008 -0691-008-00		1 2407 TELEGRAPH AVE #407 1 2407 TELEGRAPH AVE #408	Residential Residential	5 5	897 838	0.198 0.198	0.224 0.210	4.076 4.076	1.723 1.663	151.91 146.61
008 -0691-009-00		1 2407 TELEGRAPH AVE #409	Residential	5	715	0.198	0.179	4.076	1.538	135.56
008 -0691-010-00	Zone		Residential	5	628	0.198	0.157	4.076	1.449	127.75
008 -0691-011-00		1 2407 TELEGRAPH AVE #411	Residential	5	534	0.198	0.134	4.076	1.353	119.30
008 -0691-012-00 008 -0691-013-00		1 2407 TELEGRAPH AVE #412 1 2407 TELEGRAPH AVE #413	Residential Residential	5 5	646 627	0.198 0.198	0.162 0.157	4.076 4.076	1.467 1.448	129.36 127.66
008 -0692-001-00		1 2407 TELEGRAPH AVE #501	Residential	5	852	0.198	0.137	4.076	1.677	147.87
008 -0692-002-00		1 2407 TELEGRAPH AVE #502	Residential	5	604	0.198	0.151	4.076	1.424	125.59
008 -0692-003-00		1 2407 TELEGRAPH AVE #503	Residential	5	931	0.198	0.233	4.076	1.758	154.97
008 -0692-004-00 008 -0692-005-00	Zone 1	1 2407 TELEGRAPH AVE #504 1 2407 TELEGRAPH AVE #505	Residential Residential	5 5	899 825	0.198 0.198	0.225 0.206	4.076 4.076	1.725 1.650	152.09 145.44
008 -0692-006-00		1 2407 TELEGRAPH AVE #506	Residential	5	821	0.198	0.205	4.076	1.646	145.09
008 -0692-007-00		1 2407 TELEGRAPH AVE #507	Residential	5	851	0.198	0.213	4.076	1.676	147.78
008 -0692-008-00		1 2407 TELEGRAPH AVE #508	Residential	5	838	0.198	0.210	4.076	1.663	146.61
008 -0692-009-00 008 -0692-010-00		1 2407 TELEGRAPH AVE #509	Residential	5	715	0.198	0.179	4.076	1.538	135.56
008 -0692-011-00		1 2407 TELEGRAPH AVE #510 1 2407 TELEGRAPH AVE #511	Residential Residential	5 5	628 534	0.198 0.198	0.157 0.134	4.076 4.076	1.449 1.353	127.75 119.30
008 -0692-012-00		1 2407 TELEGRAPH AVE #512	Residential	5	646	0.198	0.162	4.076	1.467	129.36
008 -0692-013-00		1 2407 TELEGRAPH AVE #513	Residential	5	627	0.198	0.157	4.076	1,448	127.66
008 -0713-003-00		3 2018 SAN PABLO AVE 3 635 21ST ST	Non-Profit/Public Property	-	•	-	-	0.800	-	-
008 -0713-004-00 008 -0714-005-00		3 2018 SAN PABLO AVE	Non-Profit/Public Property Non-Profit/Public Property	- 519	108,900	20.752	27.225	0.800 0.800	38.381	3,384.02
008 -0714-006-00		3 2018 SAN PABLO AVE	Non-Residential	1	5,100	0.040	1.275	4.000	5.259	463.64
008 -0714-010-00		3 630 THOMAS L BERKLEY WAY	Non-Residential	3	27,426	0.132	6.857	4.000	27.954	2,464.69
008 -0714-011-00		3 635 21ST ST	Non-Profit/Public Property	-	•	٠	•	0.800	-	-
008 -0714-012-00 008 -0742-001-00		3 630 THOMAS L BERKLEY WAY 3 630 THOMAS L BERKLEY WAY	Common Area Non-Residential	- 3	2,381	0.132	0.595	4.000	2.909	256.51
008 -0742-002-00		3 630 THOMAS L BERKLEY WAY	Non-Residential	3	614	0.132	0.154	4.000	1.142	100.71
008 -0742-003-00		3 630 THOMAS L BERKLEY WAY	Non-Residential	3	2,400	0.132	0.600	4.000	2.928	258.18
008 -0743-001-00		3 630 THOMAS L BERKLEY WAY	Residential	3	803	0.132	0.201	3.260	1.085	95.66
008 -0743-002-00 008 -0743-003-00		3 630 THOMAS L BERKLEY WAY 3 630 THOMAS L BERKLEY WAY	Residential Residential	3 3	698 724	0.132 0.132	0.175 0.181	3.260 3.260	0.999 1.021	88.12 89.99
008 -0743-004-00		3 630 THOMAS L BERKLEY WAY	Residential	3	797	0.132	0.199	3.260	1.080	95.23
008 -0743-005-00		3 630 THOMAS L BERKLEY WAY	Residential	3	1,151	0.132	0.288	3.260	1.369	120.67
008 -0744-001-00		3 630 THOMAS L BERKLEY WAY	Residential	3	803	0.132	0.201	3.260	1.085	95.66
008 -0744-002-00 008 -0744-003-00		3 630 THOMAS L BERKLEY WAY 3 630 THOMAS L BERKLEY WAY	Residential Residential	3 3	698 724	0.132 0.132	0.175 0.181	3.260 3.260	0.999 1.021	88.12 89.99
008 -0744-004-00		630 THOMAS L BERKLEY WAY	Residential	3	797	0.132	0.101	3.260	1.080	95.23
008 -0744-005-00		630 THOMAS L BERKLEY WAY	Residential	3	1,027	0.132	0.257	3.260	1.268	111.76
008 -0745-001-00		B 630 THOMAS L BERKLEY WAY	Residential	3	873	0.132	0.218	3.260	1.142	100.69
008 -0745-002-00 008 -0745-003-00		3 630 THOMAS L BERKLEY WAY 3 630 THOMAS L BERKLEY WAY	Residential Residential	3 3	630 657	0.132 0.132	0.158 0.164	3,260 3,260	0.944 0.966	83.23 85.17
008 -0745-004-00		630 THOMAS L BERKLEY WAY	Residential	3	728	0.132	0.182	3.260	1.024	90.27
008 -0745-005-00		630 THOMAS L BERKLEY WAY	Residential	3	944	0.132	0.236	3.260	1.200	105.79
008 -0745-006-00 008 -0745-007-00		3 630 THOMAS L BERKLEY WAY	Residential	3	1,346	0.132	0.337	3.260	1.528	134.68
008 -0745-007-00		3 630 THOMAS L BERKLEY WAY 3 630 THOMAS L BERKLEY WAY	Residential Residential	3 3	1,341 1,341	0.132 0.132	0.335 0.335	3.260 3.260	1.523 1.523	134.32 134.32
008 -0745-009-00		630 THOMAS L BERKLEY WAY	Residential	3	1,341	0.132	0.335	3.260	1.523	134.32
008 -0745-010-00		630 THOMAS L BERKLEY WAY	Residential	3	1,341	0.132	0.335	3.260	1.523	134.32
008 -0745-011-00		3 630 THOMAS L BERKLEY WAY	Residential	3	1,341	0.132	0.335	3.260	1.523	134.32
008 -0745-012-00 008 -0745-013-00		3 630 THOMAS L BERKLEY WAY 3 630 THOMAS L BERKLEY WAY	Residential Residential	3 3	1,341 1,341	0.132 0.132	0.335 0.335	3.260 3.260	1.523 1.523	134.32 134.32
008 -0745-014-00		630 THOMAS L BERKLEY WAY	Residential	3	1,346	0.132	0.337	3.260	1.528	134.68
008 -0745-015-00		3 630 THOMAS L BERKLEY WAY	Residential	3	1,229	0.132	0.307	3.260	1.432	126.27
008 -0745-016-00		3 630 THOMAS L BERKLEY WAY 3 630 THOMAS L BERKLEY WAY	Residential	3	742	0.132	0.186	3.260	1.035	91.28
008 -0745-017-00 008 -0745-018-00		3 630 THOMAS L BERKLEY WAY	Residential Residential	3 3	713 1,168	0.132 0.132	0.178 0.292	3.260 3.260	1.012 1.382	89.19 121.89
008 -0745-019-00		630 THOMAS L BERKLEY WAY	Residential	3	862	0.132	0.252	3.260	1.133	99.90
008 -0745-020-00	Zone 3	630 THOMAS L BERKLEY WAY	Residential	3	862	0.132	0.216	3.260	1.133	99.90
008 -0745-021-00		630 THOMAS L BERKLEY WAY	Residential	3	862	0.132	0.216	3.260	1,133	99.90
008 -0745-022-00 008 -0745-023-00		3 630 THOMAS L BERKLEY WAY 3 630 THOMAS L BERKLEY WAY	Residential Residential	3 3	862 862	0.132	0.216	3.260	1.133	99.90
008 -0745-024-00		630 THOMAS L BERKLEY WAY	Residential	3	862	0.132 0.132	0,216 0.216	3.260 3.260	1.133 1.133	99.90 99.90
008 -0746-001-00		630 THOMAS L BERKLEY WAY	Residential	3	873	0.132	0.218	3.260	1.142	100.69
008 -0746-002-00		630 THOMAS L BERKLEY WAY	Residential	3	630	0.132	0.158	3.260	0.944	83.23
008 -0746-003-00 008 -0746-004-00		630 THOMAS L BERKLEY WAY 630 THOMAS L BERKLEY WAY	Residential Residential	3	657 728	0.132	0.164	3.260	0.966	85.17
008 -0746-004-00		630 THOMAS L BERKLEY WAY	Residential Residential	3 3	728 944	0.132 0.132	0.182 0.236	3.260 3.260	1.024 1.200	90.27 105.79
008 -0746-006-00	Zone 3	630 THOMAS L BERKLEY WAY	Residential	3	1,229	0.132	0.307	3.260	1.432	126.27
008 -0746-007-00	Zone 3	630 THOMAS L BERKLEY WAY	Residential	3	742	0.132	0.186	3.260	1.035	91.28
008 -0746-008-00		630 THOMAS L BERKLEY WAY	Residential	3	713	0.132	0.178	3.260	1.012	89.19
008 -0746-009-00 008 -0746-010-00		630 THOMAS L BERKLEY WAY 630 THOMAS L BERKLEY WAY	Residential Residential	3 3	1,168 862	0.132 0.132	0.292	3,260 3,260	1.382	121.89
008 -0746-011-00		630 THOMAS L BERKLEY WAY	Residential	3	862	0.132	0.216 0.216	3.260	1.133 1.133	99.90 99.90
008 -0746-012-00	Zone 3	630 THOMAS L BERKLEY WAY	Residential	3	862	0.132	0.216	3.260	1.133	99.90
008 -0746-013-00		630 THOMAS L BERKLEY WAY	Residential	3	862	0.132	0.216	3.260	1.133	99.90
008 -0746-014-00 008 -0746-015-00		630 THOMAS L BERKLEY WAY 630 THOMAS L BERKLEY WAY	Residential Residential	3 3	862 862	0.132	0.216	3,260	1.133	99.90
008 -0747-001-00		630 THOMAS L BERKLEY WAY	Residential	3	862 873	0.132 0.132	0.216 0.218	3.260 3.260	1.133 1.142	99.90 100.69
008 -0747-002-00		630 THOMAS L BERKLEY WAY	Residential	3	630	0.132	0.158	3.260	0.944	83.23

Color	APN	Area Site	Classification	Front Footage	Building Area	(B) Linear Factor	(C) Building Factor	(D) Total Benefit Points	(A) Total Special Benefit Points	Assessment
1.00   1.00	008 -0747-003-00	Zone 3 630 THOMAS L BERKLEY WAY	Residential	3	657	0.132	0.164		0.966	
160 - 177-16-16-16   278-16-16   278-										
1600 0747-0740-0750   227-08-28   17-08A65   18-08-08-14-08-08-08-08-08-08-08-08-08-08-08-08-08-										
GROS 3777-109-100   2788-109-101   2788-101										
100   147-19-10-10   271-19-	008 -0747-008-00			3				3.260		
10.00   1.00										
08.0 077-071-020										
10.00   10.0										
200 077-071-050										
00.0000000000000000000000000000000000										
09.00 077-07-070   200-9 0 DTHOMAS LERRELY WAY   Residential   3   713   0.132   0.176   2.020   1.012   10.09   10.00   10.										
000 0774-0716-00   20me 3 DOT 1-MAMS. LEBRALEY WAY   Residential   3   1,180   0.152   0.202   3.200   1.332   12.180   0.005   0.0074-0716-00   0.0074-0716-										
003-074-074-096-00   2mm   5 00 11-0046   LEPINCEY WAY   Residential   3   952   0.132   0.216   3.260   1.133   99.00   0.003   0.074-074-0050   2mm   5 00 11-0046   LEPINCEY WAY   Residential   3   952   0.132   0.216   3.260   1.133   99.00   0.003   0.074-074-0050   2mm   5 00 11-0046   LEPINCEY WAY   Residential   3   952   0.132   0.216   3.260   1.133   99.00   0.003   0.074-074-0050   2mm   5 00 11-0046   LEPINCEY WAY   Residential   3   952   0.132   0.216   3.260   1.133   99.00   0.003   0.074-074-0050   2mm   5 00 11-0046   LEPINCEY WAY   Residential   3   952   0.132   0.216   3.260   1.133   99.00   0.003   0.074-074-0050   2mm   5 00 11-0046   LEPINCEY WAY   Residential   3   973   0.132   0.126   3.260   0.146   8.517   0.003   0.074-074-0050   2mm   5 00 11-0046   LEPINCEY WAY   Residential   3   0.075   0.004   0.074-074-074   0.004   0.0										
00.00 477-672-010   Zone 3 00 THOMAS LEBRALEY WAY   Residential   3										
000-877-022-02   Zame 2 00 THOMAS LEBRICKY WAY   Residential   3   922   0.152   0.216   3.200   1.133   99.90   0.00   97.0										
000-0747-072-000   Zono 3 630THOMAS   BERKLEY WAY   Residential   3   852   0.132   0.216   3.260   1.133   99.90										
080 -074-742-04-00   Zono 3 630 THOMAS   BERKLEY WAY   Residential   3   572   0.132   0.219   3.250   1.102   10.009   1.00										
000-074-000-000   Zone 3 G0THOMAS   BERRICEY WAY   Residential   3   550   0.132   0.169   3.260   0.0546   68.177   0.005-074-000-000   2.006   3.007   0.005-074-000-000   0.005-074-000-000   0.005-074-000-000-000-000-000-000-000-000-000								3.260		
008-0748-003-00   Zone 3 6071+OMAS_L BERKLEY WAY   Residential   3   657   0.152   0.164   3.260   0.086   69.17										
080-0748-00-050   2.mm   3.60 THOMAS LEBERKEY WAY   Residential   3   728   0.132   0.182   3.260   1.024   10.57   10.50   10.57   10.50   10.57   10.50   10.57   10.50   10.57   10.50   10.57   10.50   10.57   10.50   10.57   10.50   10.57   10.50   10.57   10.50										
008-0748-005-00   200-08-380 THOMAS LEBERILEY WAY   Residential   3   1,229   0.132   0.307   3,260   1.432   129.27   0.008-0748-005-00   200-08-380 THOMAS LEBERILEY WAY   Residential   3   1,438   0.132   0.172   3,260   1.012   0.216   0.008-0748-015-00   200-08-380 THOMAS LEBERILEY WAY   Residential   3   1,632   0.132   0.216   3,260   1.133   99.00   0.08-0748-015-00   200-08-380 THOMAS LEBERILEY WAY   Residential   3   0.022   0.216   3,260   1.133   99.00   0.08-0748-015-00   200-08-380 THOMAS LEBERILEY WAY   Residential   3   0.022   0.216   3,260   1.133   99.00   0.08-0748-015-00   200-08-380 THOMAS LEBERILEY WAY   Residential   3   0.022   0.132   0.216   3.200   1.133   99.00   0.08-0748-015-00   200-08-380 THOMAS LEBERILEY WAY   Residential   3   0.022   0.132   0.216   3.200   1.133   99.00   0.08-0748-015-00   200-08-380 THOMAS LEBERILEY WAY   Residential   3   0.022   0.132   0.216   3.200   1.133   99.00   0.08-0748-015-00   200-08-380 THOMAS LEBERILEY WAY   Residential   3   0.022   0.132   0.216   3.200   1.133   99.00   0.09-08-0748-015-00   200-08-08-00-08-00   200-08-08-00-08-08-00-08-08-00-08-08-00-08-08										
2008-0748-007-00   2009-3 8507   1-00MAS LEBERKLEY WAY   Residential   3   742   0.132   0.158   3.260   1.035   91.28   0.008-2748-005-00   2009-3 8507   1-00MAS LEBERKLEY WAY   Residential   3   1.088   0.152   0.262   3.280   1.382   11.28   0.009-0748-01-10   2009-3 8507   1-00MAS LEBERKLEY WAY   Residential   3   8.082   0.152   0.262   3.280   1.382   11.28   0.009-0748-01-10   2.009-3 8507   1-00MAS LEBERKLEY WAY   Residential   3   8.082   0.152   0.216   3.280   1.133   9.980   0.08-0748-01-10   2.009-3 8507   1-00MAS LEBERKLEY WAY   Residential   3   8.082   0.152   0.216   3.280   1.133   9.980   0.08-0748-01-10   2.009-3 8507   1-00MAS LEBERKLEY WAY   Residential   3   8.082   0.152   0.216   3.280   1.133   9.980   0.08-0748-01-10   2.009-3 8507   1-00MAS LEBERKLEY WAY   Residential   3   8.082   0.152   0.216   3.280   1.133   9.980   0.08-0748-01-10   2.009-3 8507   1-00MAS LEBERKLEY WAY   Residential   3   8.082   0.152   0.216   3.280   1.133   9.980   0.08-0748-01-10   2.009-3 8507   1-00MAS LEBERKLEY WAY   Residential   4.090   0.090-000-10   2.009-2   2.009-						0.132			1.200	105.79
098-0748-008-00   Zono 3 630T-HOMAS LEBERKEY WAY   Residential   3   713   0.132   0.176   3.260   1.012   0.98   1.003   0.0748-008-00   0.076   0.										
Gos - Grafe										
006-0746-011-00   Zone   360 THOMAS   BERKLEY WAY   Residential   3   862   0.132   0.216   3.280   1.133   99.90   006-0746-011-00   Zone   360 THOMAS   BERKLEY WAY   Residential   3   862   0.132   0.216   3.280   1.133   99.90   006-0746-011-00   Zone   360 THOMAS   BERKLEY WAY   Residential   3   862   0.132   0.216   3.280   1.133   99.90   006-0746-011-00   Zone   360 THOMAS   BERKLEY WAY   Residential   3   862   0.132   0.216   3.280   1.133   99.90   006-0746-011-00   Zone   360 THOMAS   BERKLEY WAY   Residential   3   862   0.132   0.216   3.280   1.133   99.90   006-0746-011-00   Zone   260 THOMAS   BERKLEY WAY   Residential   3   862   0.132   0.216   3.280   1.133   99.90   006-0746-011-00   Zone   260 THOMAS   BERKLEY WAY   Residential   3   862   0.132   0.216   3.280   1.133   99.90   006-0746-011-00   Zone   260 THOMAS   Zone										
000-094-091-00   Zone   200 THOMAS   BERKLEY WAY   Residential   3   862   0.132   0.216   3.280   1.133   99.00   0.08-092-092-00   Zone   200 THOMAS   BERKLEY WAY   Residential   3   862   0.132   0.216   3.280   1.133   99.00   0.08-092-092-00   Zone   200 THOMAS   BERKLEY WAY   Residential   3   862   0.132   0.216   3.280   1.133   99.00   0.08-092-092-00   Zone   200 THOMAS   BERKLEY WAY   Residential   3   862   0.132   0.216   3.280   1.133   99.00   0.08-092-092-00   Zone   200 THOMAS   BERKLEY WAY   Residential   3   862   0.132   0.216   3.280   1.133   99.00   0.09-092-00   200			Residential	3						
008-0746-013-00   200-08 3837 THOMAS LEBERKLEY WAY   Residential   3   862										
008-0748-014-00   Zone 3 830 THOMAS LEBERKLEY WAY   Residential   3 862   0.132   0.216   3.260   1.133   99.90										
000-0982-001-01   200-1983-01-19   200-1983-01-19   200-1982-01-19   200-1983-01-19   200										
009-088-001-02   Zone 1 2813 TELEGRAPH AVE   Non-Residential   220   9,453   80.00   24.08   5.000   56.42   4,975.29   20.00   508-082-031-04   Zone 1 553 27TH ST   Non-Residential   220   9,453   8.00   1.00   1.05   4.168   9.40   9.20   1.00   1.00   1.00   4.168   9.40   1.00   1.00   1.00   4.168   9.40   1.00   1.00   1.00   4.168   9.40   1.00   1.00   1.00   4.168   9.40   1.00   1.00   1.00   4.168   9.40   1.00   1.00   1.00   4.168   9.40   1.00   4.168   9.40   1.00   4.168   9.40   1.00   1.00   4.168   9.40   1.00   4.168   9.40   1.00   4.168   9.40   1.00   4.168   9.40   4.168   9.40   4.168   9.40   4.168   9.40   4.168   9.40   4.168   9.40   4.168   9.40   4.168   9.40   4.168   9.40   4.168   9.40   4.168   9.40   4.168   9.40   4.168   9.40   4.168   9.40   4.168   9.40   4.168   9.40   4.168										
cob = 0882-002-00         Zob = 1 2915 TELEGRAPH AVE         Non-Residential         220         9,943         8,800         2,486         5,000         85,737         3,418,52           009 = 0883-004-00         Zone 2 420 25TH ST         Non-Residential         33         3,325         1,500         0,056         4,186         9,400         828,75           009 = 0883-004-00         Zone 2 420 25TH ST         Non-Residential         40         4,000         1,000         1,150         4,186         11,457         1,011,12           009 = 0883-090-02         Zone 2 40 25TH ST         Non-Residential         100         4,000         1,000         4,186         1,141,14         1,101,12           009 = 0883-010-01         Zone 2 40 25TH ST         Non-Residential         100         4,000         1,000         4,186         20,830         1,838,58           009 = 0883-010-01         Zone 2 40 25TH ST         Non-Residential         20         4,600         1,000         4,166         9,332         82,730           009 = 0883-010-00         Zone 2 472 25TH ST         Non-Residential         25         4,600         1,000         4,166         9,332         82,730           009 = 0883-010-00         Zone 2 482 25TH ST         Non-Residential         25										
D09-088-091-04   Zone 1 553 27TH ST										
003-0683-004-00										
099-088-007-01   Zone 2 STITI ST	009 -0683-004-00									
099-088-000-02   2002   240 25TH ST										
009-0883-019-00   Zone 2 460 25TH ST										
009-0883-010-01 Zone 2 465 25TH ST Non-Residential 100 9,908 4,000 1247 4,166 29.983 2,379.085 009-0883-013-00 Zone 2 470 25TH ST Non-Residential 25 4,960 1.000 1.204 4.166 9.332 822.78					4,000		1.000			
009-0883-013-00   2008   2472   25TH ST	009 -0683-010-01				9,908		2.477			
009-0883-014-00   2008   2474   25TH ST   Undeveloped   25					4,960		1.240			
009-0683-015-00 Zone 2 478 25TH ST Non-Residential 25 4,686 1,000 1,172 4,166 14,77 1276,41 009-0683-017-00 Zone 2 488 25TH ST Non-Residential 100 23,732 4,000 5,933 4,166 14,77 1276,41 009-0683-017-00 Zone 2 488 25TH ST Non-Residential 100 23,732 4,000 5,933 4,166 14,131 3,648,51 009-0683-019-00 Zone 1 2518 TELEGRAPH AVE Non-Residential 48 4,606 1,900 1,152 5,000 15,258 1,345,27 009-0683-020-00 Zone 1 2537 TELEGRAPH AVE Non-Residential 48 4,606 1,900 1,151 5,000 15,258 1,345,27 009-0683-020-00 Zone 1 2538 TELEGRAPH AVE Non-Residential 48 4,606 1,900 1,151 5,000 15,258 1,345,27 009-0683-020-00 Zone 1 2538 TELEGRAPH AVE Non-Residential 48 4,606 1,900 1,151 5,000 15,258 1,345,27 009-0683-020-00 Zone 2 473 26TH ST Non-Residential 289 17,764 11,550 4,441 5,000 79,953 7,049,30 009-0683-025-00 Zone 2 473 26TH ST Non-Residential 35 3,250 1,400 0,613 4,166 9,217 812,66 009-0683-025-00 Zone 2 472 26TH ST Residential 33 2,511 1,300 0,628 3,343 6,444 568,19 009-0683-025-00 Zone 2 472 26TH ST Residential 32 2,511 1,300 0,628 3,343 6,444 568,19 009-0683-025-00 Zone 2 472 26TH ST Non-Residential 40 4,746 1,600 1,167 4,166 11,609 1,023.55 0,009-0683-025-00 Zone 2 375 26TH ST Non-Residential 40 4,746 1,600 1,167 4,166 11,609 1,023.55 0,009-0683-025-00 Zone 2 375 26TH ST Non-Residential 40 4,746 1,600 1,167 4,166 11,609 1,023.55 0,009-0683-025-00 Zone 2 375 26TH ST Non-Residential 50 1,260 7,110 2,411 1,778 4,166 11,538 62 0,009-0683-025-00 Zone 2 375 26TH ST Non-Residential 50 2,200 2,000 0,005 3,005 2,000 2,					-		-			
009-0683-016-00   2 cane 2 482 25HT ST   Non-Residential   50   5,900   2,000   1,475   4,166   14,477   1,276.41   1,009-0683-018-00   2 cane 1 498 25HT ST   Residential   148   1,600   5,820   0,400   4,076   25,353   2,235.32   2,235.32   2,235.32   2,209-0683-020-00   2 cane 1 498 25HT ST   Residential   48   4,080   1,900   1,152   5,000   15,245   3,345.27   2,009-0683-021-01   2 cane 1 2532 TELEGRAPH AVE   Non-Residential   48   4,722   1,900   1,181   5,000   15,403   1,358.04   1,009-0683-021-01   2 cane 1 2532 TELEGRAPH AVE   Non-Residential   48   4,722   1,900   1,181   5,000   15,403   1,358.04   1,009-0683-025-00   2 cane 2 437 25HT ST   Undeveloped   50   - 0,571   1,142   100.69   0,098-0593-025-00   2 cane 2 431 25HT ST   Non-Residential   33   2,511   1,300   0,628   3,343   6,445   568.20   0,009-0683-025-00   2 cane 2 431 25HT ST   Residential   33   2,511   1,300   0,628   3,343   6,445   568.20   0,009-0683-025-00   2 cane 2 421 25HT ST   Residential   33   2,511   1,300   0,628   3,343   6,445   568.20   0,009-0683-025-00   2 cane 2 421 25HT ST   Residential   32   2,511   1,300   0,628   3,343   6,445   568.20   0,009-0683-025-00   2 cane 2 421 25HT ST   Non-Residential   110   9,800   4,400   2,450   4,166   12,635   2,516.07   2,009-0683-025-00   2 cane 2 421 25HT ST   Non-Residential   40   4,766   1,600   1,167   4,166   11,609   1,023.50   2,009-0683-025-00   2 cane 2 367 25HT ST   Non-Residential   50   2,820   2,000   0,705   4,166   19,350   1,708.07   2,009-0683-025-00   2 cane 2 367 25HT ST   Non-Residential   50   2,820   2,000   0,705   4,166   11,269   933.60   0,9683-025-00   2 cane 2 367 25HT ST   Non-Residential   50   2,820   2,000   0,705   4,166   11,269   933.60   0,9683-025-00   2 cane 2 367 25HT ST   Non-Residential   40   4,000   1,000   4,166   11,269   933.60   0,9684-001-00   2 cane 2 367 25HT ST   Non-Residential   40   4,000   1,000   4,166   10,632   9,303   2,009-0684-001-00   2 cane 2 367 25HT ST   Non-Residential   40   4,000   1,000   4,166   10,632   9					4.686		1 172			
099-0883-018-00	009 -0683-016-00	Zone 2 482 25TH ST								
009-0883-019-00 Zone 1 2516 TELEGRAPH AVE Non-Residential 48 4,606 1.900 1.1512 5.000 15.258 13.45.27 009-0883-02-000 Zone 1 2523 TELEGRAPH AVE Non-Residential 289 17.764 11.550 4.441 5.000 79.953 7.048.30 009-0883-02-00 Zone 2 437 26TH ST Non-Residential 289 17.764 11.550 4.441 5.000 79.953 7.048.30 009-0883-02-00 Zone 2 437 26TH ST Non-Residential 35 3.250 14.000 0.813 4.666 9.217 812.68 009-0883-02-00 Zone 2 437 26TH ST Non-Residential 35 3.250 14.000 0.813 4.666 9.217 812.68 009-0883-02-00 Zone 2 427 26TH ST Residential 32 2.511 13.000 0.628 3.343 6.445 568.10 0.009-0883-02-00 Zone 2 421 26TH ST Residential 32 2.511 13.00 0.628 3.343 6.445 568.20 0.099-0883-02-00 Zone 2 421 26TH ST Non-Residential 32 2.511 13.000 0.628 3.343 6.445 568.20 0.099-0883-02-01 Zone 2 421 26TH ST Non-Residential 40 4.4766 15.000 0.628 3.343 6.445 568.20 0.099-0883-02-01 Zone 2 421 26TH ST Non-Residential 40 4.4766 15.000 0.628 3.343 6.445 568.20 0.099-0883-02-01 Zone 2 421 26TH ST Non-Residential 40 4.4766 15.000 1.187 4.186 11.600 1.002 0.099-0883-02-01 Zone 2 401 26TH ST Non-Residential 40 4.4766 15.000 1.187 4.186 11.600 1.002 0.099-0883-04-000 2009-0883-04-01 Zone 2 375 26TH ST Non-Residential 50 10.620 3.605 2.655 4.166 19.350 1.702.557 0.099-0883-04-01 Zone 2 379 26TH ST Non-Residential 50 10.620 3.605 2.655 4.166 19.350 1.702.557 0.099-0883-04-01 Zone 2 379 26TH ST Non-Residential 50 2.620 2.000 0.705 4.166 19.350 1.703.009-0883-04-01 Zone 2 379 26TH ST Non-Residential 30 7.710 2.411 1.775 4.186 17.451 1.785 0.099-0883-04-01 Zone 2 379 26TH ST Non-Residential 30 7.710 2.411 1.775 4.166 10.5327 9.268.50 0.099-0884-003-02 Zone 2 249 2411 ST Non-Residential 30 7.710 2.411 1.775 4.166 10.5327 9.268.50 0.099-0884-003-02 Zone 2 249 2411 ST Non-Residential 40 4.000 1.600 1.000 4.166 10.832 9.550 0.099-0884-003-02 Zone 2 249 2411 ST Non-Residential 40 4.000 1.600 1.000 4.166 10.832 9.550 0.099-0884-003-00 Zone 2 404 26TH ST Non-Residential 40 4.552 2.600 1.133 3.343 9.137 7.455 0.099-0884-003-00 Zone 2 404 26TH ST Non-Residential 4										
009-0683-020-00 Zone 1 2532 TELEGRAPH AVE Non-Residential 289 1,722 1:000 1:181 5:000 15:403 1:385 04 09-0683-021-01 Zone 1 2538 TELEGRAPH AVE Non-Residential 289 1,774 1:155 0 4.441 5:000 79:953 7:049:30										
009 - 0683-024-00										
009 -0683-025-00 Zone 2 431 26TH ST Residential 35 3,250 14.00 0,813 4,166 9,217 812.68 09 -0683-027-00 Zone 2 427 26TH ST Residential 32 2,511 1,300 0,628 3,343 6,44 568,19 009 -0683-027-00 Zone 2 421 26TH ST Residential 32 2,511 1,300 0,628 3,343 6,44 568,19 009 -0683-028-01 Zone 2 421 26TH ST Non-Residential 110 9,000 4,000 2,450 4,166 28,537 2,516,07 009 -0683-034-00 Zone 2 375 26TH ST Non-Residential 67 7,911 2,667 1,978 4,166 11,609 1,023,35 1,009 -0683-035-00 Zone 2 367 26TH ST Non-Residential 67 7,911 2,667 1,978 4,166 19,350 1,706,07 009 -0683-035-00 Zone 2 367 26TH ST Non-Residential 50 2,820 2,000 0,705 4,166 19,350 1,706,07 009 -0683-040-01 Zone 2 379 26TH ST Non-Residential 50 2,820 2,000 0,705 4,166 11,269 993,80 009 -0683-040-10 Zone 2 379 26TH ST Non-Residential 50 2,820 2,000 0,705 4,166 11,269 993,80 009 -0683-040-01 Zone 2 2735 WEBSTER ST Non-Residential 397 37,660 15,867 9,415 4,166 105,327 9,266,50 0,90684-001-00 Zone 2 2735 WEBSTER ST Non-Residential 397 37,660 15,867 9,415 4,166 105,327 9,266,50 0,90684-003-00 Zone 2 2619 BROADWAY Non-Profit/Public Property 51 8 39,421 20,722 9,855 0,842 2,5746 2,269,98 009 -0684-004-00 Zone 2 404 26TH ST Non-Residential 40 4,000 18,00 16,00 1,000 4,166 10,832 955,00 0,90684-005-01 Zone 2 404 26TH ST Non-Profit/Public Property 169 8,688 6,770 2,172 0,842 7,529 663,82 009 -0684-006-00 Zone 2 418 26TH ST Residential 40 4,000 1,600 1,133 3,343 9,137 805 653,140 0,000 0,	009 -0683-021-01		Non-Residential							
009-0683-028-00   Zone 2 427 26TH ST   Residential   33   2.511   1300   0.628   3.343   6.445   568.20										
009 -0883-027-00   Zone 2 421 28TH ST   Residential   32   2,511   1,300   0,628   3,343   6,444   568,19   009 -0883-028-01   Zone 2 411 28TH ST   Non-Residential   10   8,800   4,400   2,450   4,166   28,537   2,516,07   2,009 -0883-038-00   Zone 2 367 28TH ST   Non-Residential   40   4,748   1,800   1,187   4,166   11,609   1,023,55   2,009 -0883-038-00   Zone 2 367 28TH ST   Non-Residential   67   7,911   2,667   1,978   4,166   19,350   1,706,07   2,009 -0883-038-00   Zone 2 401 28TH ST   Non-Residential   50   2,820   2,000   0,705   4,166   11,269   993,60   2,009 -0883-041-00   Zone 2 379 28TH ST   Non-Residential   50   2,820   2,000   0,705   4,166   11,269   993,60   2,009 -0883-041-00   Zone 2 379 28TH ST   Non-Residential   377   37,660   15,867   9,415   4,166   10,5327   9,286.50   2,009 -0884-001-00   Zone 2 2738 WEBSTER ST   Non-Residential   377   37,660   15,867   9,415   4,166   10,5327   9,286.50   2,009 -0884-004-00   Zone 2 2738 BROADWAY   Non-Profit/Public Property   618   39,421   20,722   9,855   0,842   25,746   2,289.98   0,99 -0884-004-00   Zone 2 404 28TH ST   Non-Profit/Public Property   619   8,688   6,770   2,172   0,842   7,559   683,82   0,99 -0884-008-00   Zone 2 404 28TH ST   Non-Profit/Public Property   619   8,688   6,770   2,172   0,842   7,559   683,82   0,99 -0884-008-00   Zone 2 420 28TH ST   Residential   40   4,532   1,600   1,000   4,166   10,832   955,00   0,9084-008-00   Zone 2 420 28TH ST   Residential   40   4,532   1,600   1,333   3,343   7,465   683,18   2,609   0,9884-009-00   Zone 2 420 28TH ST   Residential   40   4,532   1,600   0,833   3,343   7,465   683,18   0,99 -0,9884-009-00   Zone 2 438 28TH ST   Residential   40   4,532   1,600   0,633   3,343   7,446   683,18   0,99 -0,9884-009-00   Zone 2 432 28TH ST   Residential   40   4,532   1,600   0,633   3,343   7,446   683,18   0,99 -0,9884-009-00   Zone 2 432 28TH ST   Residential   40   4,532   1,600   0,633   3,343   7,447   683,02   0,99 -0,9884-009-00   Zone 2 432 28TH ST   Residential   40   4,532										
009 -0683-034-00   Zone 2 375 28TH ST										
009-0683-035-00   Zone 2 40126TH ST   Non-Residential   90   10,620   3.605   2.655   4.166   19,350   1,766.07			Non-Residential	110	9,800	4.400	2.450	4.166	28.537	2,516.07
009 -0683-038-00         Zone 2 401 2ETH ST         Non-Residential         90         10,620         3,605         2,655         4,166         26,078         2,299_23           009 -0683-041-00         Zone 2 387 2ETH ST         Non-Residential         50         2,820         2,000         0.705         4,166         11,269         993,80           009 -0684-001-00         Zone 2 379 2ETH ST         Non-Residential         60         7,110         2,411         1,778         4,166         105,327         9,286,50           009 -0684-003-02         Zone 2 2738 WEBSTER ST         Non-Residential         43         2,800         15,867         9,415         4,166         105,327         9,286,50           009 -0684-004-09         Zone 2 2401 2TTH ST         Non-Profit/Public Property         518         39,421         2,072         9,885         0,842         2,5746         2,269,98           009 -0684-005-00         Zone 2 401 2TTH ST         Non-Profit/Public Property         169         8,688         6,770         2,172         0,842         7,529         663,822           009 -0884-006-00         Zone 2 402 26TH ST         Non-Residential         40         3,666         1,600         1,000         4,166         10,532         9,550.00           009 -		Zone 2 375 26TH ST								
099-0683-040-01 Zone 2 379 26TH ST Non-Residential 50 2,820 2.000 0.705 4,166 11,269 993,60 099-0683-041-00 Zone 2 379 26TH ST Non-Residential 397 37,660 15,867 9,415 4,166 105,327 9,286,50 099-0684-001-00 Zone 2 2735 WEBSTER ST Non-Residential 397 37,660 15,867 9,415 4,166 105,327 9,286,50 099-0684-003-02 Zone 2 2619 BROADWAY Non-Profit/Public Property 518 39,421 20,722 9,855 0,842 25,746 2,269,98 099-0684-004-00 Zone 2 401 27TH ST Non-Residential 453 28,800 18,128 7,200 4,166 105,517 9,303,28 009-0684-005-01 Zone 2 402 27TH ST Non-Profit/Public Property 169 8,688 6,770 2,172 0,842 7,529 663,82 009-0684-005-01 Zone 2 402 25TH ST Non-Residential 40 4,000 1,000 1,000 4,166 10,332 955,00 099-0684-007-01 Zone 2 420 26TH ST Non-Residential 40 4,000 1,000 1,000 4,166 10,332 955,00 099-0684-007-02 Zone 2 420 26TH ST Residential 40 4,532 1,600 1,133 3,343 9,137 805,57 099-0684-008-00 Zone 2 438 26TH ST Residential 40 4,532 1,600 1,133 3,343 7,485 658,18 009-0684-009-00 Zone 2 438 26TH ST Residential 40 2,869 1,600 0,633 3,343 7,485 658,18 009-0684-010-00 Zone 2 438 26TH ST Residential 40 2,869 1,600 0,633 3,343 7,485 658,18 009-0684-010-00 Zone 2 438 26TH ST Residential 40 2,869 1,600 0,633 3,343 7,485 658,18 009-0684-010-00 Zone 1 2600 TELEGRAPH AVE Non-Residential 277 7,513 11,098 1,878 5,000 64,883 5,720,63 009-0684-010-00 Zone 2 473 27TH ST Residential 40 1,744 1,760 0,436 3,343 7,341 647,27 009-0684-017-01 Zone 2 473 27TH ST Residential 40 1,744 1,760 0,436 3,343 7,341 647,27 009-0684-019-00 Zone 2 471 27TH ST Residential 492 20,060 19,682 5,015 5,000 123,486 10,487,55 009-0684-039-00 Zone 2 471 27TH ST Residential 492 20,060 19,682 5,015 5,000 123,486 10,487,55 009-0684-039-00 Zone 2 471 27TH ST Residential 492 20,060 19,682 5,015 5,000 123,486 10,487,55 009-0684-039-00 Zone 2 471 27TH ST Non-Profit/Public Property 162 8,536 6,484 2,134 0,842 7,125 6,262,20 009-0684-039-00 Zone 2 472 27TH ST Non-Profit/Public Property 162 8,536 6,484 2,134 0,842 7,125 6,262,20 009-0684-039-00 Zone 2 452 28TH ST Non-Profit/Public										
099-0683-041-00 Zone 2 379 26TH ST Non-Residential 60 7,110 2,411 1,778 4,166 17,451 1,538,62 009-0684-001-00 Zone 2 2735 WEBSTER ST Non-Residential 397 37,680 15,867 9,415 4,166 105,327 9,266,50 09-0684-003-02 Zone 2 2619 BROADWAY Non-ProfitPublic Property 518 39,421 20,722 9,855 0,842 25,746 2,269,98 009-0684-004-08 Zone 2 401 27TH ST Non-Residential 453 28,800 18,128 7,200 4,166 105,517 9,303,28 009-0684-005-01 Zone 2 402 ETH ST Non-ProfitPublic Property 169 8,688 6,770 2,172 0,842 7,520 0,940 1,										
099-0684-003-02 Zone 2 2619 BROADWAY Non-Profit/Public Property 518 39,421 20.722 9.855 0.842 25.746 2,269.98 009-0684-004-08 Zone 2 401 27TH ST Non-Residential 453 28,800 18.128 7.200 4.166 105.517 9,303.28 009-0684-005-01 Zone 2 404 26TH ST Non-Profit/Public Property 169 8,688 6,770 2.172 0.842 7.529 663.82 009-0684-007-01 Zone 2 416 26TH ST Non-Residential 40 4,000 1.600 1.000 4.166 10.832 955.00 009-0684-007-01 Zone 2 420 26TH ST Residential 40 3,466 1.600 0.067 3.343 8.246 727.01 009-0684-007-02 Zone 2 422 26TH ST Residential 40 4,532 1.600 1.133 3.343 9,137 805.57 009-0684-009-00 Zone 2 434 26TH ST Residential 40 2,532 1.600 0.633 3.343 7.465 658.18 009-0684-009-00 Zone 2 438 26TH ST Residential 40 2,532 1.600 0.633 3.343 7.465 658.18 009-0684-0109-00 Zone 2 438 26TH ST Residential 40 2,869 1.600 0.717 3.343 7.747 683.02 009-0684-011-00 Zone 1 2600 TELEGRAPH AVE Non-Residential 277 7,513 11.098 1.878 5.000 68.712 6,058.24 009-0684-017-01 Zone 2 452 27TH ST Non-Residential 326 2,731 11.098 0.683 5.000 68.712 6,058.24 009-0684-019-00 Zone 2 473 27TH ST Residential 41 1,744 1.760 0.438 3.343 7.234 637.84 009-0684-019-00 Zone 2 471 27TH ST Residential 49 2.0060 1.9682 5.015 5.000 123.486 11,454.59 009-0684-039-00 Zone 2 471 27TH ST Residential 49 2.0060 1.9682 5.015 5.000 123.486 10,887.55 009-0684-030-01 Zone 2 451 28TH ST Non-Residential 49 2.0060 1.9682 5.015 5.000 123.486 10,887.54 009-0684-030-01 Zone 2 471 27TH ST Residential 49 2.0060 1.9682 5.015 5.000 123.486 10,887.55 009-0684-030-01 Zone 2 471 27TH ST Non-Residential 40 6,100 5.601 1.525 4.166 29.686 1.637.35 009-0684-030-01 Zone 2 471 27TH ST Non-Residential 40 6,100 5.601 1.525 4.166 29.686 1.637.35 009-0684-030-01 Zone 2 471 27TH ST Non-Profit/Public Property 182 8,536 6.484 2.134 0.842 7.256 639.78 009-0684-030-01 Zone 2 472 27TH ST Non-Profit/Public Property 182 8,536 6.484 2.134 0.842 7.256 639.78 009-0684-030-00 Zone 2 445 28TH ST Non-Profit/Public Property 182 8,536 6.484 2.134 0.842 7.256 639.78 009-0684-030-00 Zone 2 445 28TH ST Non-Profi				60		2.411				
099-0684-004-08 Zone 2 401 27TH ST Non-Residential 453 28,800 13.128 7.200 4.166 105.517 9,303.28 099-0684-005-01 Zone 2 404 26TH ST Non-Profil/Public Property 169 8,688 6.770 2.172 0.842 7.529 663.82 099-0684-006-00 Zone 2 418 26TH ST Non-Residential 40 4,000 1.600 1.000 4.166 10.832 955.00 009 -0684-007-01 Zone 2 420 26TH ST Residential 40 3,466 1.600 0.867 3.343 8.246 727.01 009 -0684-007-02 Zone 2 426 26TH ST Residential 40 4,532 1.600 1.133 3.343 9.137 805.57 009 -0684-009-00 Zone 2 432 46TH ST Residential 40 2,532 1.600 0.633 3.343 7.465 656.18 009 -0684-009-00 Zone 2 438 26TH ST Residential 40 2,532 1.600 0.633 3.343 7.465 656.18 009 -0684-019-00 Zone 2 438 26TH ST Residential 40 2,532 1.600 0.633 3.343 7.465 656.18 009 -0684-011-00 Zone 1 2600 TELEGRAPH AVE Non-Residential 277 7,513 11.098 1.878 5.000 64.883 5,720.63 009 -0684-012-01 Zone 1 2600 TELEGRAPH AVE Non-Residential 277 7,513 11.098 1.878 5.000 64.883 5,720.63 009 -0684-018-00 Zone 2 473 27TH ST Non-Residential 91 1,280 3.640 0.320 4.166 16.498 1.454.59 009 -0684-019-00 Zone 2 473 27TH ST Residential 44 1,744 1.760 0.436 3.343 7.341 647.27 009 -0684-019-00 Zone 2 473 27TH ST Residential 44 1,744 1.760 0.436 3.343 7.341 647.27 009 -0684-019-00 Zone 2 473 27TH ST Residential 492 20,060 19.682 5.015 5.000 123.466 10.887.55 009 -0684-030-01 Zone 2 451 28TH ST Non-Residential 492 20,060 19.682 5.015 5.000 123.466 10.887.55 009 -0684-030-01 Zone 2 470 27TH ST Non-Residential 40 6,100 5.601 1.525 4.166 29.686 2.617.35 009 -0684-030-01 Zone 2 470 27TH ST Non-Profil/Public Property 296 40,932 11.846 10.233 0.842 18.590 1.639.10 009 -0684-030-02 Zone 2 471 2TH ST Non-Profil/Public Property 162 8.536 6.484 2.134 0.842 7.256 639.78 009 -0684-030-00 Zone 2 472 2TH ST Non-Profil/Public Property 188 3,761 7.522 0.940 0.842 7.256 639.78 009 -0684-030-00 Zone 2 425 28TH ST Non-Profil/Public Property 188 3,761 7.522 0.940 0.842 7.256 639.78 009 -0684-030-00 Zone 2 425 28TH ST #101B Residential 10 1,126 0.404 0.249 3.343 2.291 20.919 009 -0684-040-00 Zone 2 425 2										
009 -0684-005-01         Zone 2 404 26TH ST         Non-Profit/Public Property         169         8,688         6,770         2,172         0.842         7,529         663,82           009 -0684-007-01         Zone 2 416 26TH ST         Non-Residential         40         4,000         1,600         1,000         4,166         10,832         955,00           009 -0684-007-01         Zone 2 420 26TH ST         Residential         40         4,532         1,600         1,133         3,343         9,137         805,57           009 -0684-008-00         Zone 2 434 26TH ST         Residential         40         2,552         1,600         0,633         3,343         7,465         658,18           009 -0684-009-00         Zone 2 434 26TH ST         Residential         40         2,552         1,600         0,633         3,433         7,465         658,18           009 -0684-011-00         Zone 1 2600 TELEGRAPH AVE         Non-Residential         277         7,513         11,098         1,878         5,000         64,883         5,720,63           009 -0684-012-01         Zone 1 2600 TELEGRAPH AVE         Non-Residential         326         2,731         13,060         0,683         5,000         68,712         6,058,24           009 -0684-018-00         <										
009 -0684-008-00         Zone 2 416 26TH ST         Non-Residential         40         4,000         1.600         1.000         4,166         10.832         955.00           009 -0684-007-01         Zone 2 420 26TH ST         Residential         40         3,466         1.600         0.867         3.343         8.246         727.01           009 -0684-007-02         Zone 2 432 26TH ST         Residential         40         4,532         1.600         0.633         3.343         7.465         658.18           009 -0684-009-00         Zone 2 432 26TH ST         Residential         40         2,532         1.600         0.633         3.343         7.465         658.18           009 -0684-010-00         Zone 2 432 26TH ST         Residential         40         2,869         1.600         0.717         3.343         7.747         683.02           009 -0684-011-00         Zone 1 2600 TELEGRAPH AVE         Non-Residential         277         7,513         11.098         1.878         5.000         68.712         6.058.24           009 -0684-017-01         Zone 1 2600 TELEGRAPH AVE         Non-Residential         32         2,731         13.060         0.683         5.000         68.712         6.058.24           009 -0684-018-00         Zone 2 485 27T	009 -0684-005-01									
009 -0684-007-02         Zone 2 426 26TH ST         Residential         40         4,532         1.600         1.133         3.343         9.137         805.57           009 -0684-008-00         Zone 2 434 26TH ST         Residential         40         2,532         1.600         0.633         3.343         7.465         658.18           009 -0684-009-00         Zone 2 2432 26TH ST         Residential         40         2,689         1.600         0.717         3.343         7.747         683.02           009 -0684-011-00         Zone 1 2600 TELEGRAPH AVE         Non-Residential         277         7,513         11.098         1.878         5.000         64.883         5,720.63           009 -0684-017-01         Zone 1 2600 TELEGRAPH AVE         Non-Residential         326         2,731         13.060         0.683         5.000         68.712         6,058.24           009 -0684-018-00         Zone 2 473 27TH ST         Residential         326         2,731         13.060         0.683         5.000         68.712         6,058.24           009 -0684-018-00         Zone 2 473 27TH ST         Residential         44         1,744         1,760         0.436         3.343         7,341         647.27           009 -0684-019-00         Zone 2 471 2			Non-Residential	40		1.600		4.166		
Ogg -0684-008-00   Zone 2 434 26TH ST   Residential   Au   2,532   1,600   0,633   3,343   7,465   658,18										
Ogg -0684-009-00   Zone 2 438 26TH ST   Residential   40   2,869   1,600   0,717   3,343   7,747   683.02										
009 -0684-011-00         Zone 1 2600 TELEGRAPH AVE         Non-Residential         277         7,513         11,098         1.878         5,000         64,883         5,720.63           009 -0684-012-01         Zone 1 2630 TELEGRAPH AVE         Non-Residential         326         2,731         13,060         0.683         5,000         68,712         6,058.24           009 -0684-017-01         Zone 2 485 27TH ST         Non-Residential         91         1,260         3,640         0,320         4,166         16,498         1,454.59           009 -0684-018-00         Zone 2 473 27TH ST         Residential         44         1,744         1,760         0,436         3,343         7,341         647.27           009 -0684-029-04         Zone 2 471 27TH ST         Residential         36         2,896         1,440         0,724         3,343         7,234         637,84           009 -0684-039-01         Zone 1 2710 TELEGRAPH AVE         Non-Residential         492         20,060         19,682         5,015         5,000         123,486         10,887,55         009-0684-039-01         Zone 2 451 28TH ST         Non-Residential         492         20,600         19,682         5,015         5,000         123,486         10,887,55         5,000         123,486         10,88										
099-0684-017-01 Zone 2 485 27TH ST Non-Residential 91 1,280 3.640 0.320 4,166 16,498 1,454.59 099-0684-018-00 Zone 2 473 27TH ST Residential 44 1,744 1,760 0.436 3.343 7.341 647.27 Residential 36 2,896 1,440 0,724 3.343 7.341 637.84 099-0684-019-00 Zone 2 471 27TH ST Residential 36 2,896 1,440 0,724 3.343 7.344 637.84 099-0684-039-01 Zone 2 451 28TH ST Non-Residential 492 20,060 19.682 5.015 5.000 123.486 10,887.55 099-0684-030-01 Zone 2 451 28TH ST Non-Residential 140 6,100 5.601 1,525 4,166 29.686 2,617,35 099-0684-031-01 Zone 2 451 28TH ST Residential 85 7,745 3.401 1,936 3.343 17,843 1,573.20 099-0684-032-01 Zone 2 470 27TH ST Non-Profit/Public Property 296 40,932 11.846 10.233 0.842 18.590 1,639.10 099-0684-036-03 Zone 2 415 28TH ST Non-Profit/Public Property 162 8,536 6,484 2,134 0,842 7,256 639.78 099-0684-036-03 Zone 2 415 28TH ST Non-Profit/Public Property 188 3,761 7,522 0,940 0.842 7,125 628.20 099-0684-039-00 Zone 2 425 28TH ST #101A Residential 181 2,303 7,240 0,576 4,166 32.562 2,870.94 099-0684-039-00 Zone 2 425 28TH ST #101B Residential 10 1,375 0,404 0,344 3,343 2,499 220.31 099-0684-040-00 Zone 2 425 28TH ST #102A Residential 10 997 0,404 0,249 3,343 2,183 12,46	009 -0684-011-00									
009 -0684-018-00 Jone 2 473 27TH ST         Residential         44         1,744         1,760 Jone 3         3,343 Jone 3         7,341 Jone 647.27           009 -0684-019-00 Jone 2 471 27TH ST         Residential Res					2,731		0.683	5.000	68.712	6,058.24
009 -0684-019-00         Zone 2         471 27TH ST         Residential         36         2,896         1.440         0.724         3.343         7.234         637,84           009 -0684-029-04         Zone 1         2710 TELEGRAPH AVE         Non-Residential         492         20,060         19,682         5.015         5,000         123,486         10,887,55           009 -0684-030-01         Zone 2         251 28TH ST         Non-Residential         140         6,100         5,601         1,525         4,166         29,686         2,617,35           009 -0684-031-01         Zone 2         443 28TH ST         Residential         85         7,745         3,401         1,936         3,343         17,543         1,573,20           009 -0684-032-01         Zone 2         443 28TH ST         Non-Profit/Public Property         296         40,932         11,846         10,233         0,842         18,590         1,639,10           009 -0684-035-02         Zone 2         415 28TH ST         Non-Profit/Public Property         162         8,536         6,484         2,134         0,842         7,125         628,20           009 -0684-035-02         Zone 2         415 28TH ST         Non-Profit/Public Property         188         3,761         7,522										
099 -0684-029-04         Zone 1         2710 TELEGRAPH AVE         Non-Residential         492         20,060         19,682         5.015         5.000         123,486         10,887,55           009 -0684-030-01         Zone 2         451 28TH ST         Non-Residential         140         6,100         5,601         1,525         4,166         29,686         2,617,35           009 -0684-031-01         Zone 2         443 28TH ST         Residential         85         7,745         3,401         1,936         3,343         17,843         1,573,20           009 -0684-032-01         Zone 2         470 27TH ST         Non-Profit/Public Property         296         40,932         11.846         10,233         0.842         18,590         1,639,10           009 -0684-036-02         Zone 2         415 28TH ST         Non-Profit/Public Property         162         8,536         6,484         2,134         0,842         7,256         639,78           009 -0684-036-03         Zone 2         4128TH ST         Non-Profit/Public Property         188         3,761         7,522         0,940         0,842         7,125         628,20           009 -0684-038-00         Zone 2         403 28TH ST         Non-Residential         181         2,303         7,240										
009 -0684-030-01         Zone 2 451 28TH ST         Non-Residential         140         6,100         5,601         1,525         4,166         29,686         2,617,35           009 -0684-031-01         Zone 2 443 28TH ST         Residential         85         7,745         3,401         1,936         3,343         17,843         1,573,20           009 -0684-032-01         Zone 2 470 27TH ST         Non-Profit/Public Property         296         40,932         11,846         10,233         0,842         18,590         1,639,10           009 -0684-035-02         Zone 2 415 28TH ST         Non-Profit/Public Property         162         8,536         6,484         2,134         0,842         7,256         639,78           009 -0684-036-03         Zone 2 411 28TH ST         Non-Profit/Public Property         188         3,761         7,522         0,940         0,842         7,125         628,20           009 -0684-037-01         Zone 2 403 28TH ST         Non-Residential         181         2,303         7,240         0,576         4,166         32,562         2,870,94           009 -0684-039-00         Zone 2 425 28TH ST #101B         Residential         10         1,126         0,404         0,282         3,343         2,249         220,31           009 -	009 -0684-029-04	Zone 1 2710 TELEGRAPH AVE								
009 -0684-032-01 Zone 2 470 27TH ST Non-Profit/Public Property 296 40,932 11.846 10.233 0.842 18.590 1,639.10 009 -0684-035-02 Zone 2 415 28TH ST Non-Profit/Public Property 162 8,536 6.484 2.134 0.842 7.256 639.78 009 -0684-036-03 Cone 2 415 28TH ST Non-Profit/Public Property 188 3,761 7.522 0,940 0.842 7.125 628.20 009 -0684-036-00 Zone 2 403 28TH ST Non-Profit/Public Property 188 3,761 7.522 0,940 0.842 7.125 628.20 009 -0684-038-00 Zone 2 403 28TH ST Non-Profit/Public Property 188 3,761 7.522 0,940 0.842 7.125 628.20 009 -0684-039-00 Zone 2 425 28TH ST #101A Residential 181 2,303 7.240 0.576 4.166 32.562 2,870.94 009 -0684-039-00 Zone 2 425 28TH ST #101B Residential 10 1,375 0.404 0.282 3.343 2.499 220.31 009 -0684-040-00 Zone 2 425 28TH ST #102A Residential 10 997 0.404 0.249 3.343 2.183 192.46		Zone 2 451 28TH ST	Non-Residential	140	6,100	5.601	1.525	4.166	29.686	2,617.35
009 -0684-035-02         Zone 2         415 28TH ST         Non-Profit/Public Property         162         8,536         6.484         2,134         0,842         7,256         639,78           009 -0684-036-03         Zone 2         411 28TH ST         Non-Profit/Public Property         188         3,761         7,522         0,940         0,842         7,125         628,20           009 -0684-037-01         Zone 2         403 28TH ST         Non-Residential         181         2,303         7,240         0,576         4,166         32,562         2,870,94           009 -0684-038-00         Zone 2         425 28TH ST #101A         Residential         10         1,126         0,404         0,282         3,343         2,291         201,97           009 -0684-039-00         Zone 2         425 28TH ST #101B         Residential         10         1,375         0,404         0,344         3,343         2,499         220,31           009 -0684-040-00         Zone 2         425 28TH ST #102A         Residential         10         997         0,404         0,249         3,343         2,183         192,46										
009 -0684-036-03         Zone 2         411 28TH ST         Non-Profit/Public Property         188         3,761         7.522         0,940         0,842         7.125         628.20           009 -0684-037-01         Zone 2         403 28TH ST         Non-Residential         181         2,303         7.240         0,576         4,166         32,562         2,870.94           009 -0684-038-00         Zone 2         425 28TH ST #101A         Residential         10         1,126         0.404         0.282         3,343         2,291         201.97           009 -0684-039-00         Zone 2         425 28TH ST #101B         Residential         10         1,375         0,404         0,344         3,343         2,499         220.31           009 -0684-040-00         Zone 2         425 28TH ST #102A         Residential         10         997         0.404         0.249         3,343         2,183         192.46										
009 -0684-037-01         Zone 2 403 28TH ST         Non-Residential         181         2,303         7,240         0.576         4,166         32,562         2,870,94           009 -0684-038-00         Zone 2 425 28TH ST #101A         Residential         10         1,126         0,404         0,282         3,343         2,291         201,97           009 -0684-039-00         Zone 2 425 28TH ST #101B         Residential         10         1,375         0,404         0,344         3,343         2,499         220,31           009 -0684-040-00         Zone 2 425 28TH ST #102A         Residential         10         997         0.404         0,249         3,343         2,183         192,46	009 -0684-036-03	Zone 2 411 28TH ST	Non-Profit/Public Property		3,761					
009-0684-039-00         Zone 2         425 28TH ST #101B         Residential         10         1,375         0.404         0.344         3,343         2.499         220.31           009-0684-040-00         Zone 2         425 28TH ST #102A         Residential         10         997         0.404         0.249         3.343         2.183         192.46			Non-Residential	181	2,303	7.240	0.576	4.166	32.562	2,870.94
009 -0684-040-00 Zone 2 425 28TH ST #102A Residential 10 997 0.404 0.249 3.343 2.183 192.46										

APN	Area	Site		Classification	Front Footage	Building Area	(B) Linear Factor	(C) Bullding Factor	(D) Total Benefit Points	(A) Total Special Benefit Points	Assessment
009 -0684-042-00	Zone 2	2 425 28TH ST #103A		Residential	10	1,152	0.404	0.288	3.343	2.312	203.88
009 -0684-043-00	Zone 2	2 425 28TH ST #103B		Residential	10	1,312	0.404	0.328	3.343	2.446	215.67
009 -0684-044-00		2 425 28TH ST #104A		Residential	10	956	0.404	0.239	3.343	2.149	189.44
009 -0684-045-00		2 426 27TH ST #104B		Residential	10	1,293	0.404	0.323	3.343	2.430	214.27
009 -0684-046-00 009 -0684-047-00		2 426 27TH ST #105B 2 425 28TH ST #201A		Residential	10 10	1,270	0.404	0.318 0.303	3.343 3.343	2.411 2.361	212.58 208.16
009 -0684-048-00		2 425 28TH ST #201B		Residential Residential	10	1,210 1,275	0.404 0.404	0.303	3.343	2.415	212.95
009 -0684-049-00		2 425 28TH ST #201A		Residential	10	912	0.404	0.228	3.343	2.112	186.20
009 -0684-050-00		2 425 28TH ST #202B		Residential	10	1,265	0.404	0.316	3.343	2.407	212.21
009 -0684-051-00	Zone 2	2 425 28TH ST #203A		Residential	10	1,375	0.404	0.344	3.343	2.499	220.31
009 -0684-052-00		2 426 27TH ST #203B		Residential	10	1,248	0.404	0.312	3.343	2.393	210.96
009 -0684-053-00		2 425 28TH ST #204A		Residential	10	1,050	0.404	0.263	3.343	2.227	196.37
009 -0684-054-00		2 425 28TH ST #204B		Residential	10	1,322	0.404	0.331	3.343	2,454	216.41
009 -0684-055-00 009 -0684-056-00		2 425 28TH ST #205A 2 425 28TH ST #205B		Residential Residential	10 10	966 1,240	0.404 0.404	0.242 0.310	3.343 3.343	2.157 2.386	190.18 210.37
009 -0684-057-00		2 425 28TH ST #206A		Residential	10	1,060	0.404	0.265	3.343	2.236	197.10
009 -0684-058-00		2 425 28TH ST		Common Area	-	-,000	-	-	-		-
009 -0688-014-03	Zone 1	2800 TELEGRAPH A	Æ .	Non-Residential	245	2,524	9.801	0.631	5.000	52.159	4,598.77
009 -0688-015-00	Zone 1			Non-Residential	121	9,346	4.859	2.337	5.000	35.976	3,171.96
009 -0688-016-00		2864 TELEGRAPH A		Non-Profit/Public Property	45	3,964	1.800	0.991	1.001	2.794	246.34
009 -0688-017-00		I 2870 TELEGRAPH A		Non-Residential	50	3,751	2.000	0.938	5.000	14.690	1,295.17
009 -0688-018-00 009 -0689-001-00	Zone 1 Zone 1			Non-Residential Non-Residential	184 160	9,484 6,150	7.345 6,412	2.371 1.538	5.000 5.000	48.578 39.746	4,283.08 3,504.38
009 -0689-002-03		2719 TELEGRAPH A		Non-Residential	135	2,605	5.391	0.651	5.000	30.212	2,663.74
009 -0690-001-00	Zone 1			Non-Residential	160	4,095	6.420	1.024	5.000	37.217	3,281.40
009 -0690-002-00	Zone 1			Non-Residential	46	4,050	1.841	1,013	5,000	14.269	1,258.04
009 -0690-005-01	Zone 1	1 2757 TELEGRAPH AV	Έ	Non-Residential	302	10,112	12.060	2.528	5.000	72.941	6,431.08
009 -0697-003-00		2821 TELEGRAPH A		Non-Residential	43	7,436	1.727	1.859	5.000	17.932	1,581.08
009 -0697-004-00	Zone 1		Έ	Non-Residential	214	4,950	8.563	1.238	5.000	49.001	4,320.30
009 -0697-044-01 009 -0697-049-00	Zone 1		-	Non-Profit/Public Property	266	12,257	10.659	3.064	1.001	13.737	1,211.19
009 -0698-032-00		I  2831 TELEGRAPH A\ I  2935 TELEGRAPH A\		Non-Residential Residential	74 755	7,414 212,785	2.941 30.208	1.854 53.196	5.000 4.076	23,972 339,957	2,113.60 29,973.53
009 -0699-012-01	Zone 1			Non-Residential	197	10,857	7.866	2.714	5.000	52.904	4,664.43
009 -0699-013-00		2920 TELEGRAPH AV		Undeveloped	45	-	1.800	-	0.689	1.240	109.35
009 -0699-014-00		2928 TELEGRAPH AV		Non-Residential	45	2,784	1.800	0.696	5.000	12.480	1,100.33
009 -0699-015-00		2934 TELEGRAPH A		Non-Residential	30	5,220	1.200	1.305	5.000	12.525	1,104.30
009 -0699-016-00	Zone 1			Residential	30	2,784	1.200	0.696	4.076	7.728	681.37
009 -0699-017-00		2948 TELEGRAPH AN		Residential	29	2,846	1.140	0.712	4.076	7.547	665.39
009 -0699-018-00 009 -0699-019-00		I 2950 TELEGRAPH AV I 2958 TELEGRAPH AV		Non-Residential Non-Residential	28 38	2,984	1.135 1.540	0.746 0.847	5.000	9.404	829.13
009 -0699-039-00		491 30TH ST #101	_	Non-Residential	32	3,386 1,729	1.282	0.432	5.000 5.000	11.932 8.571	1,052.07 755.69
009 -0699-040-00		491 30TH ST #102		Non-Residential	32	1,729	1.282	0.432	5.000	8.571	755.69
009 -0699-041-00		491 30TH ST #103		Non-Residential	32	1,729	1.282	0.432	5.000	8.571	755.69
009 -0699-042-00	Zone 1	491 30TH ST #201		Non-Residential	32	1,729	1.282	0.432	5.000	8.571	755.69
009 -0699-043-00		491 30TH ST #202		Non-Residential	32	1,729	1.282	0.432	5.000	8.571	755.69
009 -0699-044-00		491 30TH ST		Common Area	- 077	40 477	44.004	2 204	-	-	4 007 05
009 -0708-001-02 009 -0708-002-00	Zone 1	⊨515 31ST ST ⊢3031 TELEGRAPH A\	F	Non-Profit/Public Property Non-Residential	277 45	13,177 7,167	11.064 1.800	3.294 1.792	1.001 5.000	14.373 17.960	1,267.25 1,583.47
009 -0708-003-00	Zone 1			Residential	40	11,646	1.600	2.912	4.076	18,389	1,621.37
009 -0708-004-00		3007 TELEGRAPH AV		Non-Residential	268	10,843	10.716	2.711	5.000	67.134	5,919.09
009 -0715-001-00	Zone 1			Non-Residential	139	5,794	5.579	1.449	5.000	35,138	3,098.08
009 -0715-002-00		3145 TELEGRAPH AV		Residential	35	2,231	1.400	0.558	4.076	7.980	703.59
009 -0715-003-00		3137 TELEGRAPH AV		Residential	35	2,134	1.400	0.534	4.076	7.881	694.88
009 -0715-004-00 009 -0715-005-00		3127 TELEGRAPH AN 3121 TELEGRAPH AN		Residential	40	3,980	1.603	0.995	4.076	10.589	933.61
009 -0715-006-00		3109 TELEGRAPH AV		Residential Non-Residential	79 157	7,430 8,688	3.179 6.299	1.858 2.172	4.076 5.000	20.530 42.354	1,810.08
009 -0716-001-00		3239 TELEGRAPH AV		Residential	141	4,111	5.658	1.028	4.076	27.252	3,734.25 2,402.76
009 -0716-002-00	Zone 1			Residential	43	5,392	1.726	1.348	4.076	12.530	1,104.77
009 -0716-003-00	Zone 1	3223 TELEGRAPH AV	E	Residential	40	4,130	1.606	1.033	4.076	10.753	948.11
009 -0716-004-00		3217 TELEGRAPH AV		Residential	45	2,474	1.816	0.619	4.076	9.924	875.00
009 -0716-005-00		3207 TELEGRAPH AV		Non-Residential	151	46,964	6.039	11.741	5.000	88.898	7,837.99
009 -0726-001-00		3343 TELEGRAPH AV		Undeveloped	141	1010	5.658	4 000	0.689	3.898	343.72
009 -0726-002-00 009 -0726-003-00		3333 TELEGRAPH AN 3321 TELEGRAPH AN		Non-Residential Non-Residential	41 42	4,942 6,118	1.645 1.693	1.236 1.530	5.000 5.000	14.404	1,269.96
009 -0726-004-00		3315 TELEGRAPH AV		Residential	225	22,102	8.988	5.526	4.076	16.115 59.157	1,420.81 5,215.79
009 -0736-017-01		3407 ELM ST	_	Non-Residential	405	13,377	16.193	3.344	5.000	97.685	8,612.75
009 -0737-051-00	Zone 1	3425 TELEGRAPH AV		Residential	48	5,498	1.937	1.375	4.076	13.498	1,190.13
009 -0737-052-00		3401 TELEGRAPH AV		Non-Residential	319	21,606	12.756	5.402	5.000	90.788	8,004.60
009 -0746-002-01		494 HAWTHORNE AV		Non-Residential	200	4,050	7.994	1.013	5.000	45.034	3,970.54
009 -0746-004-00 009 -0746-006-01		3300 TELEGRAPH AN 3330 TELEGRAPH AN		Non-Residential	60	2,016	2.399	0.504	5.000	14.514	1,279.69
009 -0746-005-01		3200 TELEGRAPH AV		Non-Residential Non-Residential	276 417	9,716 14,836	11.047 16.681	2.429 3.709	5.000	67.378 101.952	5,940.60
009 -0746-026-00		3100 TELEGRAPH AV		Non-Residential	271	54,829	10.853	13.707	5.000 5.000	122.803	8,988.94 10,827.35
009 -0746-027-00		450 30TH ST	-	Non-Residential	384	3,337	15.351	0.834	5.000	80.927	7,135.24
009 -0746-044-00	Zone 1	3240 TELEGRAPH AV		Non-Residential	9	3,623	0.360	0.906	5.000	6.329	558.00
009 -0746-045-00		3240 TELEGRAPH AV		Residential	9	2,801	0.360	0.700	4.076	4.322	381.03
009 -0746-046-00		3240 TELEGRAPH AV		Residential	. 9	621	0.360	0.155	4.076	2.100	185.17
009 -0746-047-00		3242 TELEGRAPH AV		Non-Residential	9	882	0.360	0.221	5.000	2.903	255.91
009 -0746-048-00 009 -0746-049-00		3244 TELEGRAPH AV 3246 TELEGRAPH AV		Non-Residential Non-Residential	9 9	817 1 256	0.360	0.204	5.000	2.821	248.75
009 -0746-050-00		3240 TELEGRAPH AV		Common Area	-	1,256	0.360	0.314	5.000	3.370	297.13
TOTAL S							-	•		6 A12 E80	*EGE 207 D7

TOTALS 6,412.680 \$665,387.87

# APPENDIX C - ENGINEER'S REPORT



Koreatown/Northgate Community Benefit District 2017

**Engineer's Report** 

April 2017, as Amended on May 16, 2017

### Main Office

32605 Temecula Parkway, Suite 100 Temecula, CA 92592

Toll free: 800.676.7516 Fax: 951.296.1998

### Regional Office

870 Market Street, Suite 1223 San Francisco, CA 94102 Toll free: 800.434.8349 Fax: 415.391.8439

# TABLE OF CONTENTS

1.	ENGINEER'S LETTER 1	-1
<b>2.</b> 2.1. 2.2. 2.3.	Background of District	2-1
3.	PLANS AND SPECIFICATIONS 3	-1
3.1. 3.2.	Description of the Boundaries of the District	
4.	ESTIMATE OF COSTS 4	-1
4.1.	Cost Estimate Budget4	1-1
5.	SPECIAL AND GENERAL BENEFIT 5	-1
5.1. 5.2. 5.3. 5.4. 5.5. 5.6. 5.7. 5.8.	Identification of Benefit	5-1 5-3 5-4 5-7 13 13
6.	METHOD OF ASSESSMENT 6	-1
6.1. 6.2. 6.3.		3-2
7.	PROPOSED BOUNDARY MAP 7	-1
8.	ASSESSMENT ROLL 8	-1
9.	REFERENCES 9	-1

## 1. ENGINEER'S LETTER

Pursuant to Chapter 4.48 of the City of Oakland (the "City") Municipal Code (the "Code"), it is proposed that the Koreatown/Northgate Community Benefit District 2017 (the "2017 CBD") be established. If established, assessments would be collected for up to 10 years (July 1, 2017 – June 30, 2027). Expenditure of those collected assessments can continue for up to six months after the end of the assessment collection period (December 31, 2027), at which point the 2017 CBD would then be terminated, if not renewed.

This Engineer's Report presents the plans and specifications describing the improvements, maintenance, and activities, an estimate of the costs of the improvements, maintenance, and activities for the 2017 CBD for the 2017/18 Fiscal Year. The Engineer's Report also includes a proposed boundary map showing the area and properties to be assessed, and an assessment of the estimated costs of the improvements, maintenance, and activities, assessing the net amount upon all assessable lots and/or parcels within the 2017 CBD in proportion to the special benefit received.

The following assessment is authorized in order to pay the estimated costs of the 2017 CBD improvements, maintenance and activities to be paid by the assessable real property within the boundaries of the 2017 CBD in proportion to the special benefit received. The following table summarizes the 2017 CBD assessment:

Description	Amount
2017/18 Operating Costs:	
Sidewalk Operations Program	\$357,500.00_\$321,750.00
Marketing and Identity Enhancement Program	97,500.00 87,750.00
Operating Reserve .	32,500.00 29,250.00
Total Operating Costs	\$487,500.00_\$438,750.00
Less: Contribution for General Benefit (4.47% of Total Operating Costs) 1	(\$ <del>21,791.25</del> ) (\$19,612.13
2017/18 Incidental Costs:	
2017 CBD Administration Costs <sup>2</sup>	\$162,500.00 \$146,250.00
Total Incidental Costs	\$162,500.00_\$146,250.00
2017 CBD Total Costs to be Assessed:	\$628,208.75_\$565,387.87
Total 2017 CBD Special Benefit Points <sup>3</sup>	6,406.18 6,412.580
2017/18 Maximum Allowable Assessment per Special Benefit Point	\$98.06293 <u>\$88.1685</u> 6

<sup>1</sup> Refer to Section 5 of this Engineer's Report for an explanation of General Benefit. The General Benefit percentage only applies to the Total Operating Costs, and not the Total Incidental Costs.

<sup>2</sup> Includes costs of the City/Management staff, assessment engineering/administration, and County Auditor/Controller fees.

<sup>3</sup> Refer to Section 5 of this Engineer's Report for an explanation of Total 2017 CBD Special Benefit Points.

The assessment methodology adheres to local and state laws. In making the assessments contained herein pursuant to the Code, Article XIIID of the Constitution of the State of California and the Proposition 218 Omnibus Implementation Act, commencing with Section 53750 of the Government Code (collectively referred to as the "Assessment Law"):

- 1. I identified all parcels which will have a special benefit conferred upon them from the installation, implementation and maintenance of the improvements, maintenance, and activities described in Section 3.2 to this Engineer's Report (the "Specially Benefited Parcels"). For particulars as to the identification of said parcels, reference is made to the Proposed Boundary Map, a copy of which is included in Section 7 of this Engineer's Report.
- I have assessed the costs and expenses to install, implement and maintain the improvements, maintenance, and activities upon the Specially Benefited Parcels. In making such assessment:
  - a. The proportionate special benefit derived by each Specially Benefited Parcel from the installation, implementation and maintenance of the improvements, maintenance, and activities was determined in relationship to the entirety of the costs;
  - b. No assessment has been imposed on any Specially Benefited Parcel which exceeds the reasonable cost of the proportional special benefit conferred on such parcel from the installation, implementation and maintenance of improvements, maintenance, and activities; and
  - c. Any general benefits from the installation, implementation and maintenance of improvements, maintenance, and activities have been quantified and separated from the special benefits and only special benefits have been assessed.

I, the undersigned, respectfully submit the enclosed Engineer's Report and, to the best of my knowledge, information and belief, the Engineer's Report, Assessments, and the Proposed Boundary Map herein have been prepared and computed in accordance with the Assessment Law.

Ву:		
-	John G. Egan	
	Assessment Engineer	
	R.C.E. 14853	

## 2. INTRODUCTION

## 2.1. Background of District

In 2007, property owners along Telegraph Avenue from 20th Street to Interstate 580, and the City of Oakland City Council (the City Council") approved the formation of the Koreatown/Northgate Community Benefit District of 2007 – a business improvement management district (BIMD), pursuant to the Code – for a ten-year operational term (the "2007 CBD"). Since formation, Koreatown Oakland, the nonprofit Koreatown/Northgate CBD Management Corporation (the "Management") has been working with the community to provide special services that benefit property owners by providing a Sidewalk Operations Program and a Marketing and Identity Enhancement Program. In July 2017, property owners in the 2007 CBD, and other owners located in the proposed expanded boundaries, will be asked to establish the funding for services provided through the BIMD for a 10-year period. Based on the success of the prior BMID, property owners have shown support to establish the 2017 CBD with an expanded boundary and a revised assessment methodology.

As part of the assessment district formation process, this Engineer's Report has been prepared to support the establishment proceedings for the 2017 CBD.

## 2.2. Reason for the Assessment

Approval of the assessment covered by this Engineer's Report will generate the annual assessment revenue necessary to provide for the provision of the Sidewalk Operations Program and the Marketing and Identity Enhancement Program more fully described in Section 3.2. The 2017 CBD improvements, maintenance, and activities include all necessary services, operations and administration required to keep the 2017 CBD improvements in an operational and satisfactory condition, as well as provide for the ongoing maintenance and activities. The implementation and operations of the 2017 CBD improvements, maintenance, and activities shall also include material, equipment, capital improvements, and administrative costs associated with the annual administration and operation of the 2017 CBD.

# 2.3. Process for Establishing the Assessment

The City/Management cannot form the District and establish assessments without complying with the procedures specified in California Constitution Article XIIID (part of Proposition 218). In November 1996, the voters in the State of California passed Proposition 218 which added Article XIIID to the California Constitution imposing, among other requirements, the necessity to conduct an assessment ballot procedure to enable the owners of each property on which assessments are proposed to be imposed, the opportunity to express their support for, or opposition to, the proposed assessment. The basic steps of the assessment ballot procedure are outlined below.

The City/Management must prepare a Notice of Public Hearing (the "Notice"), which describes, along with other mandated information, the reason for the proposed assessments and provide a date, time and location of a public hearing to be held on the matter. The City/ Management must also prepare an assessment ballot, which clearly gives the property owner the ability to sign and execute their assessment ballot either in favor of, or in opposition to, the proposed assessment. The Notice and assessment ballot are mailed to each affected property owner within the 2017 CBD a minimum of 45 days prior to the public hearing date as shown in the Notice. The City/ Management may also hold community meetings with the property owners to discuss the issues facing the 2017 CBD and to answer property owner questions directly.

After the Notice and assessment ballot are mailed, property owners are given until the close of the public hearing, as stated in the Notice, to return their signed and executed assessment ballot. During the public hearing, property owners are given the opportunity to address the City Council and ask questions or voice their concerns. After the public hearing, the returned assessment ballots received prior to the close of the public hearing are tabulated, weighted by the proposed assessment amount on each property and the results are announced by the City Council.

Article XIIID provides that if, as a result of the assessment ballot proceeding, a majority protest is found to exist, the City Council shall not have the authority to enact the assessments as proposed. A majority protest exists if the assessments represented by weighted ballots submitted in opposition exceed those weighted ballots submitted in favor of the assessment. All returned ballots are tabulated and weighted according to the financial obligation of each particular parcel, in relation to the total proposed assessments. If there is no majority protest as described above, the City Council may approve the 2017 CBD formation and levy the assessments.

# 3. PLANS AND SPECIFICATIONS

The 2017 CBD will provide for the ongoing provision of a sidewalk operations program and a marketing and identity enhancement program, and management activities all located within the boundaries of the 2017 CBD.

## 3.1. Description of the Boundaries of the District

The 2017 CBD is proposed to provide ongoing funding for a sidewalk operations program and a marketing and identity enhancement program. The proposed 2017 CBD is located within the portions of the City's neighborhoods of Pill Hill, Northgate, San Pablo Gateway, and Downtown Oakland. More specifically, the proposed 2017 CBD boundaries include property in three Benefit Zones, described below:

#### Benefit Zone 1 (Telegraph Avenue)

Property fronting Telegraph Avenue from 20<sup>th</sup> Street to Interstate 580, plus the parking structure west of Telegraph Avenue between Sycamore Street and 27<sup>th</sup> Street. The properties included in this Benefit Zone are the same as for the 2007 CBD, except for the addition of said parking structure. There are 173 properties, 17,171 linear front feet, and 4,479,599 1,412,384 building square feet within Benefit Zone 1.

#### Benefit Zone 2 (Art Zone Expansion Area)

Property along 25<sup>th</sup> Street from Telegraph Avenue to Broadway (but not including those parcels fronting Broadway), 26<sup>th</sup> Street from Telegraph Avenue to Broadway, and the north side of 27<sup>th</sup> Street from Telegraph Avenue to Broadway. This does not include any property fronting Telegraph included within Benefit Zone 1. This Benefit Zone adds 72 properties, 4,830 linear front feet, and 399,625 building square feet to the 2017 CBD as compared to the 2007 CBD.

#### Benefit Zone 3 (Downtown West Expansion Area)

Property along the north side of 20<sup>th</sup> Street from Telegraph Avenue to San Pablo Avenue, 21<sup>st</sup> Street from Telegraph Avenue to San Pablo Avenue, 22<sup>nd</sup> Street from Telegraph Avenue to Martin Luther King, Jr. Way, West Grand Avenue from Telegraph Avenue to Martin Luther King, Jr. Way, 23<sup>rd</sup> Street from Telegraph Avenue to Northgate Avenue, and the west side of San Pablo Avenue from 19<sup>th</sup> Street to 20<sup>th</sup> Street. This does not include any property fronting Telegraph included within Benefit Zone 1. This Benefit Zone adds 204 properties, 8,511 linear front feet, and 962,707 building square feet to the 2017 CBD as compared to the 2007 CBD.

Section 7 of this Engineer's Report provides a Proposed Boundary Map that more fully provides a description of the 2017 CBD's boundaries.

## 3.2. Description of the Improvements, Maintenance, and Activities

The installation, implementation and maintenance of the improvements, maintenance, and activities are provided throughout the 2017 CBD only, and are of direct and special benefit to the parcels within the 2017 CBD.

#### **Sidewalk Operations Program**

The 2017 CBD plans to implement a comprehensive program that aims to ensure the maximum possible cleanliness of sidewalks, curbs, fixtures, and buildings throughout the 2017 CBD boundaries. Through the utilization of managed services, the Sidewalk Operations Program will strive for a clean and litter-free area that significantly reduces graffiti or other signs of decay. The goal is for property owners, merchants, and residents alike to maintain a sense of pride throughout the 2017 CBD area. Cleanliness is crucial to the growth of an aesthetically pleasing and vibrant community.

The 2017 CBD's Sidewalk Operations Program includes regular sidewalk and gutter sweeping, scheduled steam cleanings, refuse removal, graffiti removal, and streetscape improvements. The following sidewalk operations will be carried out:

#### Benefit Zone 1 (Enhanced Level of Service)

- Regular sidewalk and gutter sweeping six times per week
- Sidewalk steam cleaning two times per year
- Reporting and removal of illegal dumping as needed; assessed daily
- Reporting and removal of graffiti within 24-48 hours
- Weed removal from tree wells, frontage of buildings, gutters, and sidewalks monthly
- Beautification and streetscape improvements
- Private security patrol officer as needed
- Installation and use of closed circuit television (CCTV)
- Reporting of incidents of crime to the City

#### Benefit Zones 2 and 3 (Base Level of Service)

- Regular sidewalk and gutter sweeping three times per week
- Sidewalk steam cleaning one time per year
- Reporting and removal of illegal dumping as needed; assessed daily
- Reporting and removal of graffiti within 24-48 hours
- Weed removal from tree wells, frontage of buildings, gutters, and sidewalks monthly
- Beautification and streetscape improvements
- Private security patrol officer as needed
- Installation and use of closed circuit television (CCTV)
- Reporting of incidents of crime to the City

#### Marketing and Identity Enhancement (MIE) Program

In order to promote the unique character of the 2017 CBD area, the 2017 CBD will implement a Marketing and Identity Enhancement Program.

The Marketing and Identity Enhancement Program will promote the 2017 CBD's properties and businesses through specially targeted programs and initiatives. In addition, these activities will contribute to the economic and social vitality of the area, and help with the recruitment and retention of businesses and other entities. 2017 CBD stakeholders view marketing activities as especially useful and necessary during a time of economic downturn, and to help the area stabilize itself and grow during prosperous economic times.

The 2017 CBD will also support the creation and production of special events that draw visitors into the 2017 CBD as a means of additional exposure, including the First Friday event not to exceed amounts indicated in the below MIE budget category. The First Friday event and the 2017 CBD shall also remain separate legal entities and there shall be no co-mingling of funds between the First Friday event and the 2017 CBD.

The 2017 CBD will program special events and conduct marketing activities in various parts of the 2017 CBD. The 2017 CBD marketing and promotion services will make sure new visitors, employees, patrons, and residents know about area attractions and will help them enjoy their experience in the 2017 CBD. The 2017 CBD plans to include other marketing initiatives, as appropriate, and as budget resources allow.

In addition, the 2017 CBD will promote the 2017 CBD as a clean, safe, and vibrant area for businesses, visitors, and residents, while also supporting business growth.

The Marketing and Identity Enhancement Program will carry out the following tasks:

#### Benefit Zones 1 and 2 (Enhanced Level of Service)

- Special and retail events including the Oakland First Friday event, as described above
- Maintenance and updating of the 2017 CBD website
- Advertising for businesses within the 2017 CBD
- Communications
- Business attraction/retention

#### Benefit Zone 3 (Base Level of Service)

- Maintenance and updating of the 2017 CBD website
- Advertising for businesses within the 2017 CBD
- Communications
- Business attraction/retention

#### **Management and Operations**

In addition to the costs to maintain and service the 2017 CBD improvements mentioned above, the City/ Management will incur costs for staff time and expense related to the programs mentioned above, as well as the administration of the 2017 CBD. Staff time includes oversight and coordination of both City/ Management and contractor provided services, annual tax roll preparation, and addressing property owner questions and concerns. These activities are directly related to the 2017 CBD and improvements within the 2017 CBD, and without them the improvements could not be efficiently completed or properly maintained on an ongoing basis.

## 4. ESTIMATE OF COSTS

The estimated costs of installation, implementation and maintenance of the 2017 CBD improvements, maintenance, and activities as described in Section 3 are outlined below. Each year, as part of the 2017 CBD assessment levy calculation process, the costs and expenses are reviewed and the annual costs are projected for the following fiscal year.

## 4.1. Cost Estimate Budget

The estimated cost budget for the first operating year of the 2017 CBD (January 1, 2018 through December 31, 2018) is as follows:

Description	Amount
Sidewalk Operations Program	\$357,500.00 \$321,750.00
Marketing and Identity Enhancement Program	97,500.00 <u>87,750.00</u>
Operating Reserve	<u>32,500.00</u> <u>29,250.00</u>
2017 CBD Administrative Costs	<del>162,5</del> 00.00 <u>146,250.00</u>
Total 2017/18 Cost Estimate Budget	\$ <del>650,000.00</del> <u>\$585,000.00</u>

The 2018 estimated operating budget will be funded as follows:

Description of Revenue Source	2017/18 Revenue Amount
Assessment Revenue	\$ <del>628,208.75</del> \$ <u>565,387.87</u>
Contribution for General Benefit (4.47% of Total Operating Costs) <sup>1</sup>	21,791.25 <u>19,612.13</u>
Total 2017/18 Annual Revenue	\$650,000.00 <u>\$585,000.00</u>

<sup>1</sup> Comprised of additional funds generated from sources other than assessments. Refer to Section 5 of this Engineer's Report for an explanation of General Benefit. The General Benefit percentage only applies to the Total Operating Costs, and not the Total Incidental Costs, as noted in Section 1 of this Engineer's Report.

## 5. SPECIAL AND GENERAL BENEFIT

### 5.1. Introduction

Pursuant to Article XIIID, all parcels that receive a special benefit conferred upon them as a result of the public improvements and services shall be identified, and the proportionate special benefit derived by each identified parcel shall be determined in relationship to the entire costs of the project.

Article XIIID, Section 4(a) of the California Constitution limits the amount of any assessment to the proportional special benefit conferred on the property. Article XIIID also provides that publicly owned properties within an assessment district must be assessed unless there is clear and convincing evidence that those properties receive no special benefit from the assessment. Examples of parcels which might be exempted from the assessment would be the areas of public streets, public avenues, public lanes, public roads, public drives, public courts, public alleys, public easements and rights-of-ways, public greenbelts and public parkways. At this time, there are no parcels within the district that would be exempt from the assessment.

Furthermore, Article XIIID requires that the City/Management separate the general benefit from special benefit, so that only the special benefit may be assessed.

### 5.2. Identification of Benefit

The ongoing maintenance, servicing, and operation of the 2017 CBD improvements, maintenance, and activities will provide benefits to both those properties within the boundary of the 2017 CBD and to the community as a whole. The benefit conferred to property within the 2017 CBD can be grouped into three primary benefit categories: improved aesthetics, increased safety, and increased economic activity. The three 2017 CBD benefit categories are further expanded upon in each section below. This report does not consider any general enhancement of property value.

#### **Improved Aesthetics**

Aesthetics is a primary component of livability. Livability encompasses several qualities and characteristics that are unique to a specific area. The Victoria Transport Policy Institute (2011) expands on the concept of livability and the various benefits associated with that designation:

"The livability of an area increases property desirability and business activity. Livability is largely affected by conditions in the public realm, places where people naturally interact with each other and their community, including streets, parks, transportation terminals and other public facilities. Livability also refers to the environmental and social quality of an area as perceived by employees, customers and visitors. This includes local environmental conditions, the quality of social interactions, opportunities for recreation and entertainment, aesthetics, and existence of unique cultural and environmental resources."

The maintenance and servicing of the improvements increase the aesthetics, appearance, and desirability for properties within the proposed boundaries of the 2017 CBD.

#### Sidewalk Operations Program:

The sidewalk services, trash services, graffiti abatement, and beautification activities will enhance the overall image and desirability of the properties within the 2017 CBD.

Uniform and well-maintained improvements, maintenance, and activities will create cohesion throughout the 2017 CBD. This cohesion will enhance the retail and residential experience as well as encourage maximum use of building and lot area. A uniform maintenance management program will allow for consistent and reliable maintenance throughout the 2017 CBD boundaries.

Upgraded sidewalk amenities and other improvements, maintenance, and activities will enhance the appearance, desirability and "livability" of the property directly fronting the improvements provided throughout the 2017 CBD.

Regular maintenance ensures that the sidewalk improvements do not reach a state of deterioration or disrepair so as to be materially detrimental to properties adjacent to or in close proximity to the improvements within the proposed 2017 CBD. According to the Victoria Transport Policy Institute (2011), streetscapes have a significant effect on how people view and interact with their community. With streetscapes that are safe and inviting, people are more likely to walk, which can help reduce automobile traffic, improve public health, stimulate local economic activity and attract residents and visitors to the community.

Maintained sidewalks will enhance the community identity of the 2017 CBD, which will lead to a stronger and healthier corridor. The overall appeal of the 2017 CBD is enhanced when improvements are in place and kept in a healthy and satisfactory condition. Conversely, appeal decreases when improvements are not well-maintained, unsafe, or destroyed by the elements or vandalism.

#### **Increased Safety**

The maintained 2017 CBD improvements and services, the presence of security cameras dedicated to the 2017 CBD, and on-site security patrols, will provide an increased level of safety to the property, businesses, residents, and visitors to the 2017 CBD.

#### Sidewalk Operations Program:

The maintained sidewalk improvements will provide an increased level of safety to the property, businesses, residents, and visitors to the 2017 CBD. Convenient and safe pedestrian access is a critical component to link the 2017 CBD with other areas of the City. The sidewalk cleaning activities will provide for clear and safe access to and from 2017 CBD properties, as well as provide for safe pedestrian passage throughout the 2017 CBD. An ongoing and reliable sidewalk cleaning program that provides for continuously cleared sidewalks will minimize the number of future trip-and-fall occurrences potentially occurring along sidewalk in front of property within the 2017 CBD.

Well-maintained and clean sidewalks provide a separation between vehicle and pedestrian as well as property and pedestrian, which provides a safety benefit for both property and pedestrian. The U.S. Department of Transportation Federal Highway Administration (FHWA, n.d.) notes that annually, around 4,500 pedestrians are killed in traffic crashes with motor vehicles in the United States. Pedestrians killed while "walking along the roadway" account for almost 8 percent of those deaths. Providing safe walkways separated from the travel lanes could help to prevent up to 88 percent of these "walking along roadway" crashes.

Safety for pedestrians also involves a degree of protection from criminal activity. Well-maintained and well-monitored areas mitigate crime, including vandalism, and enhance pedestrian safety.

#### **Increased Economic Activity**

Operational and well-maintained improvements assist in making business property more prosperous. Well-maintained and safe 2017 CBD areas will encourage an increase in the overall pedestrian activity.

#### Sidewalk Operations Program:

Year-round maintained access will increase customer visitation, attract additional investment in the area, and will spur economic activity. The maintained 2017 CBD improvements not only add economic value to property adjacent to the improvements, but the improvements make the property appear more stable and prosperous. The National Complete Streets Coalition (NCSC, n.d.) notes that street design that is inclusive of all modes of transportation, where appropriate, not only improves conditions for existing businesses, but also is a proven method for revitalizing an area and attracting new development. Washington, DC's Barracks Row was experiencing a steady decline of commercial activity due to uninviting sidewalks, lack of streetlights, and speeding traffic. After many design improvements, which included new patterned sidewalks, more efficient public parking, and new traffic signals, Barrack's Row attracted 44 new businesses and 200 new jobs. Economic activity on this three-quarter mile strip (measured by sales, employees, and number of pedestrians) has more than tripled since the inception of the project.

Well-monitored areas mitigate crime, especially vandalism, and enhance pedestrian safety, which will encourage an increase in the overall pedestrian activity. The 2017 CBD area will become more pedestrian friendly, thus improving the retail environment by encouraging individuals to shop, dine, and stay within the 2017 CBD boundaries.

#### Marketing and Identity Enhancement Program

The Marketing and Identity Enhancement Program aims to the increase current economic activity and future property development potential within the 2017 CBD. The 2017 CBD will provide a comprehensive marketing plan that will seek to promote 2017 CBD properties, as well as attract, retain, and expand the retail and business climate throughout the 2017 CBD.

The enhanced marketing activities range from special events such as First Fridays Festivals to the development of public relations and marketing materials. The 2017 CBD will promote businesses through the Internet, social media, and cooperative advertising campaigns and will also develop and distribute business directories, and other 2017 CBD brochures. The 2017 CBD will market itself to potential businesses in an effort to reduce vacancies, provide a good mix of businesses, and strengthen the 2017 CBD.

These activities will encourage new non-residential property development, as well as encourage existing property owners to renovate and/or expand to the highest and best use of the property. This marketing effort will reduce vacancy rates and increase lease rates and utilization of property within the 2017 CBD.

# 5.3. Separation of General Benefit

Section 4 of Article XIIID of the California Constitution provides that once a local agency which proposes to impose assessments on property has identified those parcels that will have special benefits conferred upon them and upon which an assessment will be imposed, the local agency must next "separate the general benefits from the special benefits conferred," and only the special benefits can be included in the amount of the assessments imposed.

General benefit is an overall and similar benefit to the public at large resulting from the installation, implementation and maintenance of 2017 CBD improvements, maintenance, and activities to be provided by the assessments levied. The installation, implementation, and maintenance of assessment funded 2017 CBD improvements, maintenance, and activities provided by the 2017 CBD will be located within the 2017 CBD boundaries only. There will be no installation, implementation, and maintenance of assessment funded 2017 CBD improvements, maintenance, and activities located outside of the 2017 CBD boundaries.

The ongoing installation, implementation and maintenance of 2017 CBD improvements, maintenance, and activities will provide aesthetic, safety, and economic benefits to the property within the 2017 CBD. However, it is recognized that the ongoing installation, implementation, and maintenance of 2017 CBD improvements, maintenance, and activities will also provide a level of benefit to some property and businesses within proximity to the 2017 CBD, as well as visitors and individuals passing through the 2017 CBD. Pedestrian traffic from property within and outside of the 2017 CBD, as well as individuals passing through the 2017 CBD area, will be able to utilize the safe and maintained sidewalks and to not only access property located within the 2017 CBD, but also property located within close proximity outside of the 2017 CBD. Therefore, the general benefit created as a result of the 2017 CBD improvements, maintenance, and activities has been considered.

## 5.4. Quantification of General Benefit

In order for property within the 2017 CBD to be assessed only for that portion of special benefit received from the 2017 CBD improvements, maintenance, and activities, the general benefit provided by the ongoing improvements, maintenance, and activities needs to be quantified. The amount of general benefit that is provided from the 2017 CBD improvements, maintenance, and activities cannot be funded via property owner assessments within the 2017 CBD.

The 2017 CBD consists of a variety of property land uses, including 94 residential parcels, and approximately 135 acres used for non-residential purposes, including public, non-profit, and undeveloped property. Properties within the 2017 CBD are classified to a land use category according to the assigned land use code as shown on the County Assessor's latest secured property tax roll.

# General Benefit: Improved Aesthetics, Increased Safety and Economic Activity from Sidewalk Operations Program

As a result of the 2017 CBD improvements, maintenance, and activities, there will be a level of general benefit to pedestrians and others who do not live in or intend to access property within the 2017 CBD. There will be pedestrian traffic generated from property outside of the 2017 CBD that will utilize the maintained sidewalks in order to pass through the 2017 CBD and access property located outside of the 2017 CBD boundaries. In addition to accessing property located outside of the 2017 CBD, there will also be a level of pedestrian activity that will utilize the maintained sidewalks for leisure and fitness activities. Pedestrians will incorporate the maintained and safe sidewalks into their leisure and fitness routines, thus making the 2017 CBD sidewalks serve as a pass through portion of their overall route traveled. The benefit provided to property and pedestrians, as a result of the maintained sidewalks serving as a pass through corridor, needs to be quantified.

People walk for a variety of reasons, whether the reason is to commute to work, run errands, shop, perform leisure activities, fitness, or some other purpose. To enhance the overall walking experience, pedestrians will seek out and utilize sidewalk facilities that provide a safe place to walk as well as an environment that provides a certain amount of visual interest. In 2015, the Alameda County Transportation Commission (ACTC) published its *Comprehensive Circulation Study (CCS) for Downtown Oakland and Access to/from West Alameda* (ACTC, 2015), which included detail about how people travel in Downtown Oakland. The study showed that approximately 18% of trips in the study area occur by walking. The boundaries of the proposed 2017 CBD lie completely within the CCS study area.

Oakland is comprised of many neighborhoods located throughout the City. Portions of the 2017 CBD's boundary lie within the boundaries of the neighborhood areas identified as Pill Hill, Northgate, Downtown Oakland, and San Pablo Gateway. However, to capture a better understanding of the pedestrian traffic that may utilize the sidewalks within the 2017 CBD to access adjacent neighborhoods, the neighborhoods of Oakland Avenue/Harrison Street and Waverly were also considered in the analysis. Neighborhoods west of the 2017 CBD area were not considered because Interstate 980 creates a barrier that does not encourage pedestrian crossings. Neighborhoods north

of the 2017 CBD area were also not considered for the same reason, due to the barrier created by Interstate 580 at the northern end of the 2017 CBD. Applying the ACTC study data of 18% of trips, where the typical travel mode of transportation was walking, to each of the neighborhood population sets, approximately 2,930 people within proximity of the 2017 CBD utilize walking as their typical mode of transportation. The table below provides the number of persons per neighborhood that would utilize walking as the typical mode of transportation:

Neighborhood	Neighborhood Population (1)	Population w/Walking as Typical Mode of Transportation (2)
Pill Hill	2,003	361
Northgate	1,754	316
Downtown Oakland	3,784	681
San Pablo Gateway	2,298	414
Oakland Avenue/Harrison Street	5,439	979
Waverly	993	179
Totals:	16,271	2,930

- (1) Data derived from the United States Census Bureau, as compiled by www.areavibes.com.
- (2) Population multiplied by 18%.

To further identify the non-2017 CBD population within close proximity of the 2017 CBD, the population residing within the 2017 CBD needs to be quantified and excluded from the total walking population figure of 2,930. According to statistics compiled by the United States Census Bureau, the average persons per household within the City is approximately 2.53. Based on this average household size and the 1,292 residential units within the 2017 CBD, 3,269 people reside within the 2017 CBD boundaries. Applying the ACTC's study walking travel mode percentage of 18% to the 2017 CBD population, 588 people within the 2017 CBD boundaries use walking as their primary mode of transportation. Therefore, the adjusted total surrounding neighborhood area population, located outside of the 2017 CBD boundaries, that uses walking as the primary mode of transportation is 2,342 people.

Neighborhood	Population	Population w/Walking as Typical Mode of Transportation (1)
Pill Hill	2,003	361
Northgate	1,754	316
Downtown Oakland	3,784	681
San Pablo Gateway	2,298	414
Oakland Avenue/Harrison Street	5,439	979
Waverly	993	179
Sub-totals:	16,271	2,930
Less 2017 CBD Boundary Population	(3,269)	(588)
Non-2017 CBD Totals:	13,002	2,342

(1) Population multiplied by 18%.

However, in order to obtain a better picture of the overall level of general benefit provided by the 2017 CBD improvements, maintenance, and activities, the pedestrian traffic that utilizes walking as the typical mode of transportation that will seek out and use sidewalks within the 2017 CBD's boundaries to access property outside of the 2017 CBD's boundaries must be considered.

The Summary of Travel Trends, 2009 National Household Travel Survey (NHTS) prepared by the U.S. Department of Transportation Federal Highway Administration (FHWA, 2011) analyzed the number of person trips by various modes of transportations such as private vehicle, transit, walking, or some other means of transportation. According to the Urban Area data extracted from the 2009

NHTS database, of the annual 31,966 (in millions) total person trips made using walking as the primary mode of transportation (FHWA, 2011), 27.31% of the trips were identified as social, recreational, and other activities not provided within the boundaries of the 2017 CBD.

Trip Purpose	Number of Walking Trips (in millions)
Transporting Someone	2.35%
Social/Recreational	23.47%
Don't Know/Other	1.49%
Total	27.31%

Applying this percentage of non-2017 CBD related activity to the non-2017 CBD surrounding population of 2,342 that utilizes walking as the typical mode of transportation, 640 people use the maintained 2017 CBD improvements to engage in general benefit activity.

Description	Population
Non-2017 CBD population utilizing walking as the typical mode of transportation	2,342
% of NHTS study trips representing activities outside of the 2017 CBD	27.31%
Non-2017 CBD population engaging in general benefit activities	640

The number of persons engaging in general benefit activities represents 3.93% of the total neighborhood population of 16,271, previously identified above, and is therefore considered to be general benefit.

Sidewalk Operations Program General	2.020/
Benefit	3.93%

Therefore, the general benefit provided by the Sidewalk Operations Program is 3.93%, and the special benefit from the Sidewalk Operations Program is 96.07%.

# General Benefit: Improved Economic Activity from Marketing and Identity Enhancement Program

Although the Marketing and Identity Enhancement Program is designed to specifically highlight the 2017 CBD, and market businesses and special events within it, one can imagine a degree of spillover benefits accruing to non-2017 CBD businesses that operate near the boundaries of the 2017 CBD. As expressed by the Appellate Court in *Beutz v. County of Riverside* (2010), "... courts of this state have long recognized that virtually all public improvement projects provide general benefits."

Marketing efforts of the 2017 CBD, including the enhanced marketing activities on behalf of the City's First Fridays event, will invariably draw shoppers and diners to the 2017 CBD, who are also likely to explore the broader area and patronize businesses outside the boundary of the 2017 CBD. In lieu of a detailed study showing what effects the marketing efforts of the 2017 CBD have on nearby businesses not within the 2017 CBD, we liberally estimate the general benefit resulting from the Marketing and Identity Enhancement Program to be 5.00%. Therefore, the special benefit is estimated to be 95.00%.

Marketing and Identity Enhancement	5.00%
Program General Benefit	5.00%

#### Collective 2017 CBD-wide General Benefit

Since the 2017 CBD is comprised of improved aesthetics, increased safety, and economic activity benefits resulting from a blend of improvements and activities, the general benefit must be addressed in a collective form rather than independently. Therefore, the average of the general benefit percentages has been used to quantify the overall level of general benefit for the 2017 CBD. This general benefit result is provided in the table below:

Sidewalk Operations Program	3.93%
Marketing and Identity Enhancement Program	5.00%
2017 CBD General Benefit	4.47%

The general benefit, which is the percentage of the total budget, excluding 2017 CBD administrative costs, that must be funded through sources other than assessments, is 4.47%. The special benefit then, which is the percentage of the budget that may be funded by assessments, is 95.53%.

## 5.5. Apportioning of Special Benefit

As outlined in Section 5.2, each of the parcels within the 2017 CBD receives a special benefit from the improvements. Each parcel that has a special benefit conferred upon it, as a result of the maintenance and operation of improvements, is identified and the proportionate special benefit derived by each identified parcel is determined in relationship to the entire costs of the maintenance and operation of the improvements.

The total costs of maintenance and operation, less the amount of general benefit identified, will be assessed to the parcels within the 2017 CBD based on the benefit points assigned to each parcel. To assess special benefit appropriately, it is necessary to relate parcels of different land uses, location, and proximity to improvements.

#### Improved Aesthetics and Safety Benefit Points

Benefit points are assigned based upon not only the property's location to the 2017 CBD improvements, maintenance, and activities, but also the property's existing land use designation and pedestrian traffic associated with those different land uses. Those property land uses that are more likely to generate and attract activity receive a greater benefit from the 2017 CBD's improvements, maintenance, and activities when compared to those properties that do not generate as much traffic. These clean and safe areas create an aesthetically pleasing and safe environment for 2017 CBD properties, and those individuals utilizing 2017 CBD property, whether it is to shop, dine, live, utilize services, or visit.

In order to recognize the varying levels of pedestrian traffic generated by the different property land uses within the 2017 CBD, properties are assigned benefit points based upon the likelihood of 2017 CBD pedestrian traffic to shop, dine, visit, or seek out services from the different property land uses throughout the 2017 CBD. The benefit points assigned are weighted based upon the walking trip purpose identified in the 2009 NHTS survey. After reducing the population of 2,930 in the various neighborhoods who use walking as the primary mode of transportation by the 640 people engaged in general benefit, there is a walking trip population of 2,290 with trip purposes attributable to special benefit. Allocating this special benefit population to each of the special benefit trip purposes identified in the 2009 NHTS survey, the special benefit population is allocated as follows:

Trip Purpose	2009 NHTS Survey % (1)	Special Benefit Population
Home	35.97%	1,132
Work	6.34%	200
School/Daycare/Religious Activity	4.89%	154
Medical/Dental Services	0.64%	20
Shopping/Errands	12.05%	380
Family Personal Business/Obligations	6.34%	200
Meals	6.46%	204
Total Special Benefit Population	72.69%	2,290

<sup>(1)</sup> Does not include those trip purposes previously identified as general benefit.

To determine the assigned aesthetic benefit points and safety benefit points for each property land use category within the 2017 CBD, the total allocated special benefit population determined in the above table was categorized into each of the three 2017 CBD property land use categories. Work, Medical/Dental Services, Shopping/Errands, Family Personal Business/Obligations, and Meals special benefit trip purpose populations were assigned to the Non-Residential Property category, Home was assigned to the Residential Property category, and School/Daycare/Religious Activity was assigned to the Non-Profit/Public Property category.

Utilizing the Non-Residential Property land use as the base land use category, an aesthetic benefit point and a safety benefit point of 1.00 is assigned. The other property land use categories are assigned aesthetic benefit points and safety benefit points based upon their proportional relationship to the special benefit population for Non-Residential Property. For example, the Residential Property total special benefit population of 1,132 is approximately 1.13 times that of the Non-Residential Property total special benefit population of 1,004; the Non-Profit / Public Property total special benefit population of 154 is approximately 0.15 times that of Non-Residential Property total special benefit population of 1,004.

Trip Purpose	Special Benefit Population	Aesthetic and Safety Benefit Points
Non-Residential Property	1,004	1.000
Residential Property	1,132	1.130
Non-Profit / Public Property	154	0.150
Total Special Benefit Population	2,290	

The 2017 CBD intends to provide varying levels of service with regard to the Sidewalk Operations Program. These service levels are not uniform throughout the 2017 CBD, but are uniform throughout each zone of benefit. There is a base level of service that will be provided throughout the 2017 CBD. This service level is consistent throughout the boundaries of Benefit Zones 2 and 3, and includes regular sidewalk and gutter sweeping three times per week, and sidewalk steam cleaning one time per year, in addition to the other services provided under the Sidewalk Operations Program. Benefit Zone 1 will receive an enhanced level of sidewalk and gutter sweeping (six times per week), and sidewalk steam cleaning (two times per year), plus the same level of service as Benefit Zones 2 and 3 for all other services under the Sidewalk Operation Program.

### Benefit Zones 2 and 3 (Base Level of Service for Sidewalk Operations)

A base level of sidewalk operation services is provided in Benefit Zones 2 and 3, and as such, aesthetic and safety benefit points in those Benefit Zones are assigned as follows, as determined in the table above (to recognize aesthetic and safety benefits provided to undeveloped property, 0.150 benefit points were assigned for aesthetics and safety):

Property Land Use	Aesthetic Benefit Points	Safety Benefit Points
Non-Residential Property	1.000	1.000
Residential Property	1.130	1.130
Non-Profit / Public Property	0.150	0.150
Undeveloped Property	0.150	0.150

#### Benefit Zone 1 (Enhanced Level of Service for Sidewalk Operations)

Because of the increased level of sidewalk operations services within Benefit Zone 1, aesthetic and safety benefit points are assigned at approximately 1.222 1.25 times higher than those in Benefit Zones 2 and 3. The following table illustrates the increased level of benefit to property in Benefit Zone 1 by the assignment of factors for each service, and the calculation of a Benefit Zone Multiplier:

Sidewalk Operations Program Services	Zones 2 and 3 Factor (Base)	Zone 1 Factor
Regular sidewalk and gutter sweeping (1)	1.00	2.00
Sidewalk steam cleaning (2)	1.00	2.00
Reporting and removal of illegal dumping	1.00	1.00
Reporting and removal of graffiti	1.00	1.00
Weed removal	1.00	1.00
Beautification and streetscape improvements	1.00	1.00
Private security patrol officer	1.00	1.00
Installation and use of CCTV to help mitigate crime	1.00	1.00
Reporting incidents of crime to the City	1.00	1.00
Total	9.00_8.00	<del>11.00</del> 10.00
Benefit Zone Multiplier	1.000	1.222 1.250

<sup>(1)</sup> Zone 1 receives this service six times per week, while Zones 2 and 3 receive this service only three times per week.

Since the overall benefit from sidewalk operation services is approximately <u>1.222\_1.25</u> times higher in Benefit Zone 1, the aesthetic benefit points and safety benefit points are assigned as follows:

Property Land Use	Aesthetic Benefit Points	Safety Benefit Points
Non-Residential Property	1.222 1.250	<del>1.222</del> 1.250
Residential Property	1.381 1.413	1.381 1.413
Non-Profit / Public Property	0.183 0.188	0.183 0.188
Undeveloped Property	0.183 0.188	0.183 0.188

<sup>(2)</sup> Zone 1 receives this service two times per year, while Zones 2 and 3 receive this service only one time per year.

#### **Economic Benefit Points**

The 2017 CBD is an established mixed-use use area that features a blend of non-residential, residential, non-profit, and public property with development and redevelopment potential. The potential for properties to develop and redevelop to maximize their use as well as invest in their economic presence, 2017 CBD properties are assigned economic benefit points for the benefits received from the 2017 CBD's activities. 2017 CBD activities are designed to strengthen the economic landscape within the 2017 CBD area. 2017 CBD branding and marketing activities will be geared towards creating a more vibrant and thriving commercial area, maximizing occupancy for both non-residential and residential units, and encouraging the use of non-profit and public services, which will support increased activity for existing property and encourage the development or redevelopment of other property.

An area with a variety of non-residential activity contained within a thriving economic area will encourage individuals to stay within the 2017 CBD to shop, dine and take part in other commercial activities instead of seeking similar activities outside of the 2017 CBD.

As noted is Section 5, economic benefits are derived from both the Sidewalk Operations Program and the Marketing and Identity Enhancement Program, both of which provide varying levels of service. These service levels are not uniform throughout the 2017 CBD, but are uniform throughout each zone of benefit.

Benefit Zone 3 (Base Level of Service for Sidewalk Operations, Base Level of Service for Marketing and Identity Enhancement Operations)

A base level of service for sidewalk operations and marketing activities is provided in Benefit Zone 3. Utilizing the Non-Residential Property land use as the base land use category, 2.000 economic benefit points are assigned to account for these activities within this Benefit Zone. A vibrant and thriving mixed-use area will aid in retaining the long-term occupancy among the residential units throughout the 2017 CBD, as well as strengthen the community brand for the area in which these residents live. To account for the activities that will enhance economic development, Residential Property is assigned 1.00 economic benefit point. The increased economic activity will primarily benefit Non-Residential and Residential property, but there are benefits provided to Non-Profit and Public Properties, too, by providing increased exposure for the non-profit and public services available, and providing an overall enhanced 2017 CBD area. To account for this economic benefit, Non-Profit and Public Properties are assigned 0.50 economic benefit points. Undeveloped Property is assigned 0.25 economic benefit points to recognize the limited benefits received from these activities.

Property Land Use	Economic Benefit Points
Non-Residential Property	2.000
Residential Property	1.000
Non-Profit / Public Property	0.500
Undeveloped Property	0.250

Benefit Zone 2 (Base Level of Service for Sidewalk Operations, Enhanced Level of Service for Marketing and Identity Enhancement Operations)

The service level for sidewalk operations in Benefit Zone 2 is the same as in Benefit Zone 3; however, because of the increased level of marketing activities in Benefit Zone 2 as compared to Benefit Zone 3, economic benefit points in Benefit Zone 2 are assigned at 4.077\_1.083 times the amount assigned in Benefit Zone 3. The following table illustrates the increased level of benefit to property in Benefit Zone 2 by the assignment of factors for each service, and the calculation of a Benefit Zone Multiplier:

Sidewalk Operations Program and Marketing and Identity Enhancement Program Services	Zone 3 Factor (Base)	Zone 2 Factor
Regular sidewalk and gutter sweeping	1.00	1.00
Sidewalk steam cleaning	1.00	1.00
Reporting and removal of illegal dumping	1.00	1.00
Reporting and removal of graffiti	1.00	1.00
Weed removal	1.00	1.00
Beautification and streetscape improvements	. 1.00	1.00
Private security patrol officer	1.00	1.00
Installation and use of CCTV to help mitigate crime	1.00	1.00
Reporting incidents of crime to the City	1.00	1.00
Special & retail events: Oakland First Fridays event	0.00	1.00
Website/Internet	1.00	1.00
Advertising	1.00	1.00
Communications	1.00	1.00
Business retention/attraction	1.00	1.00
Total	43.00 <u>12.00</u>	44.00 <u>13.00</u>
Benefit Zone Multiplier	1.000	1.077 <u>1.083</u>

Since the overall economic benefit is approximately <u>1.077\_1.083</u> times higher in Benefit Zone 2 than in Benefit Zone 3, the economic benefit points are assigned as follows:

Property Land Use	Economic Benefit Points
Non-Residential Property	<del>2.154</del> 2.166
Residential Property	<del>1.077</del> 1.083
Non-Profit / Public Property	0.539_0.542
Undeveloped Property	0.269 0.271

Benefit Zone 1 (Enhanced Level of Service for Sidewalk Operations, Enhanced Level of Service for Marketing and Identity Enhancement Operations)

The service levels for sidewalk operations and marketing activities in Benefit Zone 1 are higher than those service levels offered in Benefit Zone 3. Because of this, economic benefit points in Benefit Zone 1 are assigned at 4.234 1.25 times the amount assigned in Benefit Zone 3. The following table illustrates the increased level of benefit to property in Benefit Zone 1 by the assignment of factors for each service, and the calculation of a Benefit Zone Multiplier:

Sidewalk Operations Program and Marketing and Identity Enhancement Program Services	Zone 3 Factor (Base)	Zone 1 Factor
Regular sidewalk and gutter sweeping (1)	1.00	2.00
Sidewalk steam cleaning (2)	1.00	2.00
Reporting and removal of illegal dumping	1.00	1.00
Reporting and removal of graffiti	1.00	1.00
Weed removal	1.00	1.00
Beautification and streetscape improvements	1.00	1.00
Private security patrol officer	1.00	1.00
Installation and use of CCTV to help mitigate crime	1.00	1.00
Reporting incidents of crime to the City	1.00	1.00
Special & retail events: Oakland First Fridays event	0.00	1.00
Website/Internet	1.00	1.00
Advertising	1.00	1.00
Communications	1.00	1.00
Business retention/attraction	1.00	1.00
Total	43.00 <u>12.00</u>	46.00 <u>15.00</u>
Benefit Zone Multiplier	1.000	<u>1.231_1.250</u>

<sup>(1)</sup> Zone 1 receives this service six times per week, while Zones 2 and 3 receive this service only three times per week.

Since the overall economic benefit is approximately <u>1.231\_1.25</u> times higher in Benefit Zone 1 than in Benefit Zone 3, the economic benefit points are assigned as follows:

Property Land Use	Economic Benefit Points
Non-Residential Property	<del>2.462</del> 2.500
Residential Property	<del>1.231</del> 1.250
Non-Profit / Public Property	0.616_0.625
Undeveloped Property	<u>0.308_0.313</u>

<sup>(2)</sup> Zone 1 receives this service two times per year, while Zones 2 and 3 receive this service only one time per year.

# 5.6. Summary of Benefit Points per Benefit Zone

The total benefit point assignment for each of the property land use categories in each Benefit Zone is as follows:

#### Benefit Zone 1

Property Land Use	Aesthetic Benefit Points	Safety Benefit Points	Economic Benefit Points	Total Benefit Points
Non-Residential Property	<del>1.222</del> <u>1.250</u>	<del>1.222</del> <u>1.250</u>	<del>2.462</del> <u>2.500</u>	4.906 <u>5.000</u>
Residential Property	1.381 <u>1.413</u>	1.381 <u>1.413</u>	<del>1.231</del> <u>1.250</u>	3.993 <u>4.076</u>
Non-Profit/Public Property	0.183 <u>0.188</u>	0.183 <u>0.188</u>	0.616_0.625	0.982 1.001
Undeveloped Property	0.183 0.188	0.183 0.188	0.308 0.313	0.674 0.689

#### Benefit Zone 2

Property Land Use	Aesthetic Safety Se Benefit Points Benefit Points		Economic Benefit Points	Total Benefit Points		
Non-Residential Property	1.000	1.000	<del>2.154</del> <u>2.166</u>	4.154 <u>4.166</u>		
Residential Property	1.130	1.130	<del>1.077</del> <u>1.083</u>	3.337 <u>3.343</u>		
Non-Profit/Public Property	0.150	0.150	<del>0.539</del> <u>0.542</u>	<del>0.839</del> <u>0.842</u>		
Undeveloped Property	0.150	0.150	<del>0.269</del> <u>0.271</u>	<del>0:569</del> <u>0.571</u>		

#### Benefit Zone 3

Property Land Use	Aesthetic Benefit Points	Safety Benefit Points	Economic Benefit Points	Total Benefit Points
Non-Residential Property	1.000	1.000	2.000	4.000
Residential Property	1.130	1.130	1.000	3.260
Non-Profit/Public Property	0.150	0.150	0.500	0.800
Undeveloped Property	0.150	0.150	0.250	0.550

### 5.7. Parcel Factors

The method of apportioning benefit to parcels within the 2017 CBD reflects the proportional special benefit assigned to each property from the 2017 CBD improvements, maintenance, and activities based upon the various property characteristics for each parcel as compared to other properties within the 2017 CBD. As part of the special benefit analysis various property characteristics were analyzed including street frontage, building size, land use, etc. Given that the special benefits provided by the 2017 CBD improvements, maintenance, and activities focus on aesthetics, safety, and economic activity, it was determined that linear street frontage, building square footage, and land use are the most appropriate parcel factors. Each parcel's linear street frontage, building square footage, and land use have been used as the primary assessment variables for the calculation and assignment of parcel factors.

### Land Use

Properties in the 2017 CBD are assigned a land use category, as further outlined below, and may be reassigned if the property's land use changes.

Non-Residential Property: Non-Residential Property consists of parcels owned or leased by a profit-making entity (rather than by a government or non-profit entity) and used for commercial purposes including, but not limited to, retail, offices, restaurants, commercial garages, hotels/motels, medical/dental offices, hospitals, and pay-to-use parking structures and parking lots.

Residential Property: Residential Property consists of single-family dwellings, duplexes, triplexes, fourplexes, condominiums, and apartment units used exclusively for residential purposes.

Non-Profit Property: Non-Profit Property consists of parcels owned or used as follows:

- Includes parcels owned by non-profit entities approved under section 501(c) of the Internal Revenue Service code.
- Includes parcels that are occupied (80% or more of building square footage) by one or more non-profit corporations, as tenants.
- Includes parcels that are occupied (80% or more of building square footage) by activities that
  receive a welfare tax exemption or by an affordable housing development regulated by
  covenants or regulatory agreements with a public agency.
- Includes parcels owned by, or leased to, a public utility.

Public Property: Public Property consists of parcels owned or used as follows:

- Includes parcels owned by a state, regional, or city government entity; for example, police stations, schools, and government-owned office buildings.
- Includes parcels that are occupied (80% or more of building square footage) by one or more public entities, as tenants.

Undeveloped Property: Undeveloped Property consists of parcels of raw undeveloped land or parcels used as private parking lots.

By adjusting the assigned special benefit points assigned for each property land use category by parcel factors, a more complete picture of the proportional special benefits received by each parcel within the 2017 CBD is presented. Therefore, linear, and building factors were calculated and assigned for each parcel in the 2017 CBD according to the formulas below:

#### Linear Factor

Given the linear nature of the cleaning and public safety improvements, maintenance, and activities, each parcel within the 2017 CBD is assigned a linear factor that is equal to the parcel's linear street frontage that receives ongoing 2017 CBD cleaning and public safety improvements, maintenance, and activities.

In order to create a factor to account for the many variations in frontages throughout the 2017 CBD, the minimum frontage for City properties was considered. Pursuant to the City's Planning Code, each lot shall have a frontage of at least 25 linear feet for most of the zoning uses within the 2017 CBD. Utilizing the prescribed minimum frontage as set forth in the City's Planning Code, a linear factor is calculated for each parcel based upon the assigned linear street footage for the parcel divided by 25:

Parcel's Linear Factor	=	Parcel's Assigned Linear Street Frontage	/	25
	1		1	I I

There are several parcels throughout the 2017 CBD that share the same area footprint, with each of these parcels being assigned a separate Assessor's Parcel Number by the Alameda County Assessor's office. For those areas that include multiple Assessor's Parcels, each Assessor's Parcel's assigned linear street frontage shall be calculated by allocating the total linear street frontage for the area equally to each Assessor's Parcel located on the footprint of that area.

#### **Building Factor**

Buildings throughout the 2017 CBD range from a single-story structure to a large building with multiple stories. In order to create a factor to account for the many variations in the buildings, the minimum lot size for City properties was considered. In the 2017 CBD area, the majority of the buildings cover the entire footprint of the lot. Pursuant to the City's Planning Code, each lot shall have an area of at least 4,000 square feet for most of the zoning uses within the 2017 CBD. Utilizing the prescribed minimum lot square footage as set forth in the City's Planning Code, a building factor is calculated for each parcel based upon the assigned building square footage for the parcel divided by 4,000:

Parcel's Building = Parcel's Assigned   / Building Square Footage	4,000
---	-------

# 5.8. Total Special Benefit Points Calculation

The formula below shows the total special benefit points calculation for each parcel within the 2017 CBD:

Parcel's Total Special Benefit Points	=	(Parcel's Linear Factor + Parcel's Building Factor)	х	Parcel's Total Benefit Points Assignment
--	---	--	---	--

#### **Total 2017 CBD Special Benefit Points**

The total special benefit points for the 2017 CBD at this time are 6,406,480 6,412,580.

# 5.9. Special Considerations

#### Assessor's Data and Parcel Changes

The use of the latest County Assessor's Secured Roll information has been and shall be used in the future as the basis in determining each parcel's land use category and acreage, unless better data was or is available to the City/Management. In addition, if any parcel within the 2017 CBD is identified to be an invalid parcel number, the land use category, street frontage, and acreage of the subsequent valid parcels shall serve as the basis in assigning parcel factor special benefit points.

In addition, property characteristics may change from year-to-year, which can affect the calculation of Special Benefit Points in future years. If total 2017 CBD Special Benefit Points increase in future years due to development, land use classification changes, etc., the maximum assessment revenue may increase accordingly.

#### **Publicly Owned Parcels and Mixed Use Property**

Any publicly owned parcels that benefit from the improvements cannot be exempt from the assessment. The special benefits accruing to these types of parcels must be determined using the same kind of formulas and benefit point assignment as applied to privately owned parcels. This requirement is clearly conveyed in Article XIII D, Section 4(a) of the California Constitution which states in part, "... Parcels within a district that are owned or used by any agency, the State of California or the United States shall not be exempt from assessment unless the agency can demonstrate by clear and convincing evidence that those publicly owned parcels in fact receive no special benefit." Publicly owned parcels have been categorized and assigned benefit units using the same methodology as privately owned parcels, based on their land use as shown on the County Assessor's latest secured property tax roll.

Mixed-use property will be examined on a case-by-case basis, as identified, in an effort to determine the appropriate proportion of land use classification assignments on the mixed-use property.

### Assessor's Parcel Number 008 -0674-036-00 (437 25<sup>th</sup> Street)

Assessor's Parcel Number 008 -0674-036-00 is currently included in the 2017 CBD, and will benefit from the maintenance, servicing, and operation of the 2017 CBD improvements; however, this parcel is projected to merge with another property in the Lake Merritt/Uptown CBD, a different district formed pursuant to the Code. This parcel will thus be included in the Lake Merritt/Uptown CBD, as a parcel may only be included in one assessment district formed pursuant to the Code. This parcel will, however, be levied in the 2017 CBD until it becomes part of the Lake Merritt/Uptown CBD.

### 6. METHOD OF ASSESSMENT

#### 6.1. Balance to be Assessed

The general benefit, which is the percentage of the total budget, excluding incidental costs, that must be funded through sources other than assessments, is 4.47% of the total project cost. The special benefit, which is the percentage of the budget that may be funded by assessments, is 95.53%.

Description	Budget Amount
Total Operating Costs	\$487,500.00 <u>\$438,750.00</u>
Less: General Benefit Contribution	(21,791.25) (19,612.13)
Total Assessable Operating Costs	\$4 <del>65,708.75</del> _\$419,137.87
Incidental Costs	\$1 <del>62,500.00</del> _\$146,250.00
Total Costs to be Assessed	\$ <del>628,208.75</del> \$ <u>565,387.87</u>

#### Assessment Amount per Special Benefit Point

The assessment per special benefit point is calculated by dividing the total costs to be assessed by the total special benefit points assigned to the parcels within the 2017 CBD. The following formula provides the assessment per special benefit point calculation:

# Total Costs to be Assessed / Total 2017 CBD Special Benefit Points = Assessment Rate per Special Benefit Point

\$628,208.75 \$565,387.87 / 6,406.18 6,412.580 = \$98.06293 \$88.16856

The special benefit analysis and assignment of special benefit points has been calculated in relation to the total costs to be assessed. No assessment will be imposed on any parcel that exceeds the reasonable cost of the proportional special benefit conferred on the parcel.

### 6.2. Method of Assessment Spread

The method of assessment is based upon a formula that assigns the special benefit to each parcel, with special benefit points being adjusted by linear and building factors. The formulas below provide a summary of the annual assessment calculation for each parcel in the 2017 CBD.

(A) Parcel's Total Special Benefit Points	=	(B + C) (Parcel's Linear Factor + Parcel' Building	х	(D) Parcel's Total Benefit Points
		Factor)		

(B) Linear Factor	=	Parcel's Assigned Linear Frontage	1	25
(C) Building Factor	=	Parcel's Assigned Building Square Footage	1	4,000

#### Benefit Zone 1

Property Land Use	(D) Parcel's Total Benefit Points
Non-Residential Property	4.906 <u>5.000</u>
Residential Property	3.993 <u>4.076</u>
Non-Profit/Public Property	<del>0.</del> 982 <u>1.001</u>
Undeveloped Property	0.674 0.689

#### Benefit Zone 2

Property Land Use	(D) Parcel's Total Benefit Points
Non-Residential Property	4.154 4.166
Residential Property	3.337 3.343
Non-Profit/Public Property	0.839 0.842
Undeveloped Property	0.569 0.571

#### Benefit Zone 3

Property Land Use	(D) Parcel's Total Benefit Points
Non-Residential Property	4.000
Residential Property	3.260
Non-Profit/Public Property	0.800
Undeveloped Property	0.550

Parcel's		
2017/18		(A) x \$98.06293 \$88.16856
Maximum	=	(71) X \$00.00200 <u>\$00.10000</u>
Allowable		Parcel's Total Special Benefit Points x \$98.06293 \$88.16856
Assessment(1)		

<sup>(1)</sup> Subject to a cost of living inflator, beginning Fiscal Year 2018/19.

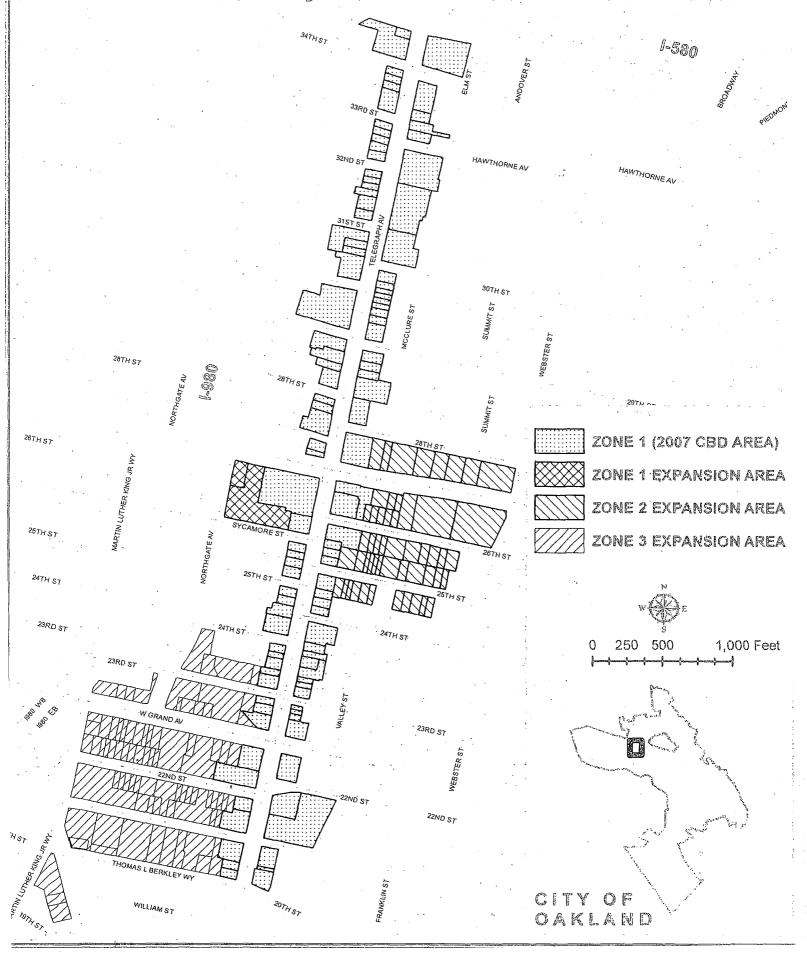
### 6.3. Cost of Living Inflator

Each fiscal year beginning Fiscal Year 2018/19, the maximum allowable assessment rate per special benefit point may increase by up to five percent (5.00%) based on recommendation by the 2017 CBD Advisory Board in its annual report to the City and on City Council approval. The annual assessment cannot exceed the actual costs to operate the 2017 CBD in any given year.

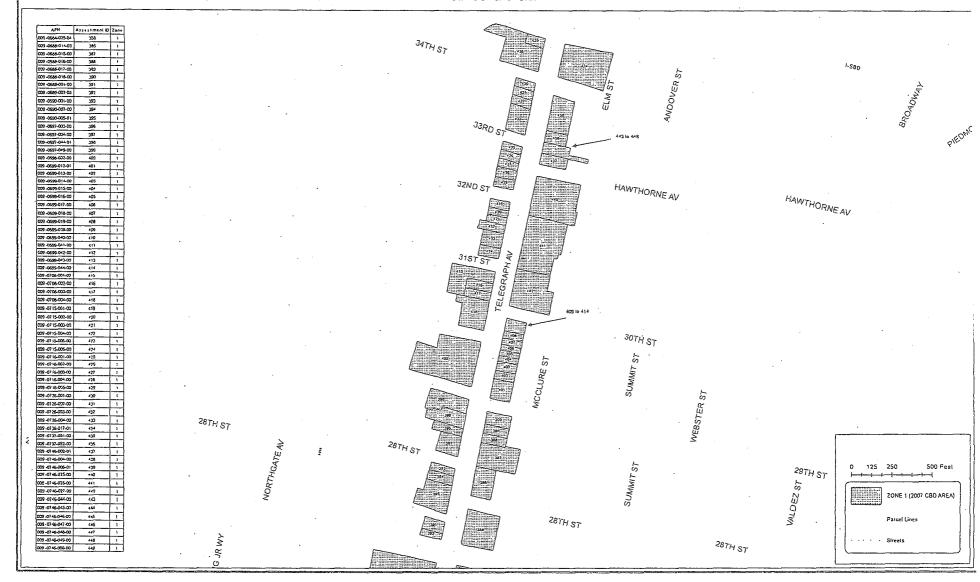
### 7. PROPOSED BOUNDARY MAP

A Proposed Boundary Map for the 2017 CBD is shown on the following page. The lines and dimensions of each lot or parcel within the 2017 CBD are those lines and dimensions shown on the maps of the Assessor, at the time this report was prepared, and are incorporated by reference herein and made part of this Engineer's Report.

# Koreatown/Northgate Community Benefit District 2017




## BOUNDARIES OF KOREATOWN/NORTHGATE COMMUNITY BENEFIT DISTRICT 2017



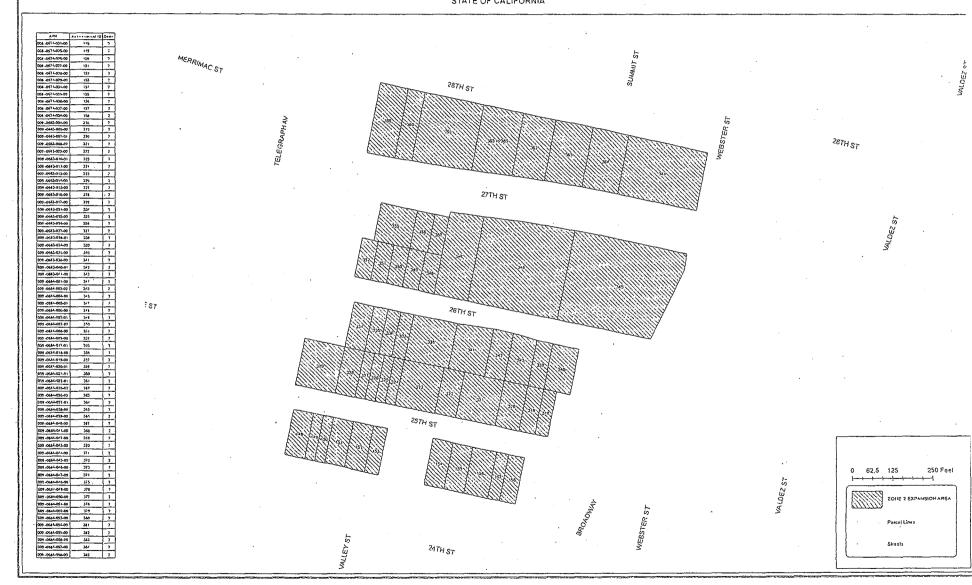
# BOUNDARIES OF KOREATOWN/NORTHGATE COMMUNITY BENEFIT DISTRICT 2017



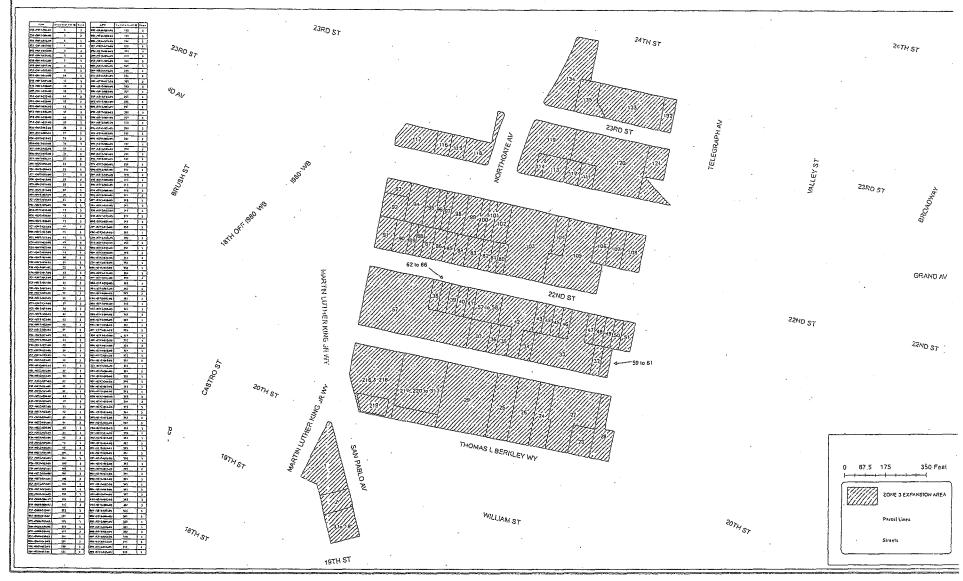
# BOUNDARIES OF KOREATOWN/NORTHGATE COMMUNITY BENEFIT DISTRICT 2017



# BOUNDARIES OF KOREATOWN/NORTHGATE COMMUNITY BENEFIT DISTRICT 2017



#### BOUNDARIES OF KOREATOWN/NORTHGATE COMMUNITY BENEFIT DISTRICT 2017



### 8. ASSESSMENT ROLL

The assessment roll is a listing of the assessment apportioned to each lot or parcel, as shown on the last equalized roll of the Assessor. The following table summarizes the assessments within each Benefit Zone of the 2017 CBD:

Category	Total Special Benefit Points	Total Assessment				
Zone 1 Parcels	Donone i onico	101417100000110111				
Non-Residential Property	3,308.91 <u>3,358.96</u>	\$324,481.39 \$296,155.04				
Residential Property	775.70 723.32	<del>76,067.41</del> <u>63,773.79</u>				
Non-Profit/Public Property	<u> 155.21 160.88</u>	15,220.35 14,184.27				
Undeveloped Property	<u>20.19</u> <u>20.65</u>	<u>1,979.89</u> <u>1,820.38</u>				
Total Zone 1 Parcels	4,260.01 <u>4,263.80</u>	\$417,749.04_\$375,933.47				
Zone 2 Parcels						
Non-Residential Property	682.35 <u>684.34</u>	\$66,913.24 <u>\$60,336.88</u>				
Residential Property	<del>137.60</del> <u>137.87</u>	<u> 13,493.46                                    </u>				
Non-Profit/Public Property	66.00 <u>66.25</u>	6,472.15 5,840.88				
Undeveloped Property	<del>5.07</del> <u>5.09</u>	497.18 448.66				
Total Zone 2 Parcels	891.02 <u>893.54</u>	\$ <del>87,376.03</del> \$78,782.12				
Zone 3 Parcels						
Non-Residential Property	<del>587.70</del> <u>587.87</u>	\$ <del>57,631.58</del> \$ <u>51,813.65</u>				
Residential Property	429.61 <u>429.73</u>	42,128.81 <u>37,888.78</u>				
Non-Profit/Public Property	<del>228.93</del> 228.92	<del>22,449.55</del> <u>20,183.90</u>				
Undeveloped Property	8.91	<del>873.7</del> 4 <u>785.95</u>				
Total Zone 3 Parcels	<del>1,255.15</del> <u>1,255.24</u>	\$123,083.68 <u>\$110,672.28</u>				
Total Assessment	<del>6,406.1</del> 8 <u>6,412.58</u>	\$ <del>628,208.75</del> \$565,387.87				

The following table summarizes the assessments for each property type within the 2017 CBD:

Category	Total Special Benefit Points	Total Assessment
Non-Residential Property	4,578.96 <u>4,630.97</u>	\$449,026.21_\$408,305.57
Residential Property	1,342.91_1,290.92	<del>131,689.68</del> <u>113,818.27</u>
Non-Profit/Public Property	450.14 456.05	44,142.05 40,209.05
Undeveloped Property	34.17 34.65	3,350.81 3,054.98
Total Assessment	6,406.18_6,412.58	\$628,208.75_\$565,387.87

APN	Area	Site	Classification	Front Footage	Building Area	(B) Linear Factor	(C) Building Factor	(D) Total Benefit Points	(A) Total Special Benefit Points	Assessment
003 -0041-001-01		1955 SAN PABLO AVE	Non-Profit/Public Property	445	60,238	17.797	15.060	0.800	26.285	\$2,317.51
003 -0041-004-00		1917 SAN PABLO AVE	Non-Residential	60	10,093	2.400	2.523	4,000	19.693	1,736.30
003 -0041-011-00 003 -0041-012-00		1901 SAN PABLO AVE 1905 SAN PABLO AVE	Non-Residential Non-Residential	6 6	1,207 962	0.250 0.250	0.302 0.241	4.000 4.000	2.207 1.962	194.59 172.99
003 -0041-012-00		1907 SAN PABLO AVE	Non-Residential	6	998	0.250	0.250	4.000	1.998	176.16
003 -0041-014-00	Zone 3	1911 SAN PABLO AVE	Non-Residential	6	1,006	0.250	0.252	4.000	2.006	176.87
003 -0041-015-00		1913 SAN PABLO AVE	Non-Residential	6	1,068	0.250	0.267	4.000	2.068	182.33
003 -0041-016-00 003 -0041-017-00		1915 SAN PABLO AVE 1909 SAN PABLO AVE #A	Non-Residential Residential	6 6	1,068 686	0.250 0.250	0.267 0.172	4.000 3.260	2.068 1.374	182.33 121.15
003 -0041-017-00		1909 SAN PABLO AVE #A	Residential	6	829	0.250	0.172	3.260	1.491	131.43
003 -0041-019-00	Zone 3	1909 SAN PABLO AVE #C	Residential	6	544	0.250	0.136	3.260	1.258	110.95
003 -0041-020-00		1909 SAN PABLO AVE #D	Residential	6	506	0.250	0.127	3.260	1.227	108.22
003 -0041-021-00 003 -0041-022-00		1909 SAN PABLO AVE #E 1909 SAN PABLO AVE #F	Residential Residential	6 6	465 633	0.250 0.250	0.116 0.158	3.260 3.260	1.194 1.331	105.27 117.34
003 -0041-023-00		1909 SAN PABLO AVE #G	Residential	6	647	0.250	0.162	3.260	1.342	118.35
003 -0041-024-00		1909 SAN PABLO AVE #H	Residential	6	490	0.250	0.123	3.260	1.214	107.07
003 -0041-025-00		1909 SAN PABLO AVE #1	Residential	6	515	0.250	0.129	3.260	1.235	108.86
003 -0041-026-00 003 -0041-027-00		1909 SAN PABLO AVE #J 1909 SAN PABLO AVE	Residential Common Area	6	499	0.250	0.125	3.260	1.222	107.71
008 -0645-001-02		2025 TELEGRAPH AVE	Non-Residential	246	7,158	9.820	1.790	5.000	58.048	5,117.98
008 -0645-004-00		2015 TELEGRAPH AVE	Non-Residential	50		2.000	•	5.000	10,000	881.68
008 -0645-005-00		2003 TELEGRAPH AVE	Non-Residential	153	3,860	6.107	0.965	5.000	35.359	3,117.55
008 -0645-007-01 008 -0645-009-01		528 THOMAS L BERKLEY WAY 548 THOMAS L BERKLEY WAY	Residential Non-Profit/Public Property	79 108	21,469 13,388	3.174 4.315	5.367 3.347	3.260 0.800	27.843 6.130	2,454.91 540.46
008 -0645-027-02		21ST ST	Non-Profit/Public Property	150	13,300	6.000	3.341	0.800	4.800	423.22
008 -0645-028-05		556 THOMAS L BERKLEY WAY	Non-Residential	148	25,777	5.937	6.444	4.000	49.525	4,366.55
008 -0645-033-01		525 21ST ST	Non-Residential	240	15,400	9.619	3.850	4,000	53,877	4,750.22
008 -0645-035-00 008 -0645-036-01		520 THOMAS L BERKLEY WAY THOMAS L BERKLEY WA	Non-Residential Non-Profit/Public Property	105 346	13,083 7,574	4.198 13.848	3.271 1.894	4.000 0.800	29.876 12.593	2,634.16 1,110.30
008 -0647-001-00		2125 TELEGRAPH AVE	Non-Profit/Public Property	176	1,514	7.040	1.054	1.001	7.047	621.36
008 -0647-002-00		2101 TELEGRAPH AVE	Non-Profit/Public Property	284	61,824	11.365	15,456	1.001	26.848	2,367.15
008 -0647-004-00		526 21ST ST	Residential	30	2,810	1.200	0.703	3.260	6.202	546.83
008 -0647-009-02 008 -0647-011-00		540 21ST ST . 562 21ST ST	Non-Profit/Public Property Undeveloped	268 40	82,900	10.720 1.600	20.725	0.800 0.550	25.156 0.880	2,217.97 77.59
008 -0647-011-00		570 21ST ST	Residential	40	2,883	1.600	0.721	3.260	7,566	667.05
008 -0647-014-00		600 21ST ST	Residential	30	2,487	1.200	0.622	3.260	5.939	523.62
008 -0647-015-00		610 21ST ST	Undeveloped	70		2.800		0.550	1.540	135.78
008 -0647-022-00 008 -0647-024-00		627 22ND ST 613 22ND ST	Residential Residential	30 32	3,941 1,295	1.183 1.262	0.985 0.324	3.260 3.260	7.069 5.170	623.28 455.79
008 -0647-025-00		611 22ND ST	Residential	30	2,465	1.202	0.524	3.260	5.921	522.04
008 -0647-026-00		603 22ND ST	Residential	30	2,320	1.200	0.580	3.260	5.803	511.62
008 -0647-028-04		585 22ND ST	Undeveloped	120		4.800		0.550	2.640	232.76
008 -0647-030-00 008 -0647-031-00		567 22ND ST 561 22ND ST	Residential	30 30	1,942	1.200	0.486	3.260	5.495	484.46
008 -0647-031-00		557 22ND ST	Residential Undeveloped	30	2,376	1.200 1.200	0.594	3.260 0.550	5.848 0.660	515.65 58.19
008 -0647-033-00		551 22ND ST	Residential	31	2,241	1.240	0.560	3,260	5.869	517.44
008 -0647-036-00		537 22ND ST	Residential	29	2,406	1,160	0.602	3.260	5.742	506,31
008 -0647-037-00		533 22ND ST	Residential	32	2,474	1.280	0.619	3.260	6.189	545.68
008 -0647-038-00 008 -0647-039-00		529 22ND ST 525 22ND ST	Residential Residential	30 30	2,458 2,718	1.200 1.200	0.615 0.680	3.260 3.260	5.915 6.127	521.54 540.22
008 -0647-040-00		517 22ND ST	Residential	40	5,476	1.600	1.369	3,260	9,679	853.38
008 -0647-041-00		589 22ND ST	Residential	15	1,246	0.600	0.312	3.260	2.971	261.99
008 -0647-042-00 008 -0647-043-00		591 22ND ST 593 22ND ST	Residential	15	1,342	0.600	0.336	3.260	3.050.	268.89
008 -0647-044-00		595 22ND ST	Residential Residential	15 15	1,291 1,386	0.600 0.600	0.323 0.347	3.260 3.260	3.008 3.086	265.23 272.05
008 -0647-045-00		597 22ND ST	Residential	15	1,246	0.600	0.312	3.260	2.971	261.99
008 -0647-046-00		599 22ND ST	Residential	15	1,342	0.600	0,336	3.260	3.050	268.89
008 -0647-047-00 008 -0647-048-00		22ND ST 522 21ST ST	Common Area	- 15	1 200	0.000	0.240	2 200	0.004	270.40
008 -0647-049-00		522 21ST ST	Residential Residential	15 15	1,360 1,364	0.600 0.600	0.340 0.341	3.260 3.260	3.064 3.068	270.18 270.47
008 -0647-050-00		522 21ST ST	Common Area	-	.,	•	-	-	-	2,0.4,
008 -0647-052-00		619 22ND ST	Residential	7	867	0.293	0.217	3.260	1.663	146.60
008 -0647-053-00 008 -0647-054-00		619 22ND ST 619 22ND ST	Residential Residential	7 7	701	0.293	0.175	3.260	1.527	134.68
008 -0647-055-00		619 22ND ST	Residential	7	818 741	0.293 0.293	0.205 0.185	3.260 3.260	1.623 1.560	143:08 137.55
008 -0647-056-00		619 22ND ST	Common Area	- '	-	-	-	0.200	1.500	-
008 -0647-057-00		635 22ND ST	Non-Profit/Public Property	596	117,770	23.822	29.443	0.800	42.612	3,757.03
008 -0648-011-03 008 -0648-016-03		495 22ND ST 2100 TELEGRAPH AVE	Non-Residential Non-Profit/Public Property	273 630	2,115 72,065	10.904	0.529	5.000	57.164	5,040.09
008 -0649-001-01		2040 TELEGRAPH AVE	Non-Residential	210	3,403	25.200 8.381	18.016 0.851	1.001 5.000	43.259 46.157	3,814.12 4,069.60
008 -0649-001-02	Zone 1	2022 TELEGRAPH AVE	Non-Residential	19	1,635	0.760	0.409	5.000	5.844	515.25
008 -0649-010-00		2016 TELEGRAPH AVE	Non-Profit/Public Property	201	•	8.022	-	1.001	8.030	707.98
008 -0658-001-00 008 -0658-006-02		491 23RD ST 2250 TELEGRAPH AVE	Residential	90	9,440	3,600	2.360	4.076	24.294	2,141.99
008 -0658-007-00		2270 TELEGRAPH AVE	Undeveloped Non-Residential	213 37	2,405	8.531 1.480	0.601	0.689 5.000	5.878 10.407	518.23 917.55
008 -0658-008-00		2272 TELEGRAPH AVE	Non-Residential	25	3,400	1.000	0.850	5.000	9.250	815.58
008 -0658-009-01		2200 TELEGRAPH AVE	Non-Residential	375	616	15.020	0.154	5.000	75.869	6,689.24
008 -0659-002-01 008 -0659-003-02		2225 TELEGRAPH AVE 2201 TELEGRAPH AVE	Non-Residential	253 351	1,731	10.103	0.433	5.000	52.678	4,644.57
008 -0659-011-00		588 22ND ST	Non-Profit/Public Property Residential	351 27	50,752 2,533	14.032 1.080	12.688 0.633	1.001 3.260	26.747 5.585	2,358.24 492.44
008 -0659-012-00	Zone 3	592 22ND ST	Residential	25	2,540	1.000	0.635	3.260	5.330	469.95
008 -0659-013-00		596 22ND ST	Non-Profit/Public Property	35	-	1.400	-	0.800	1.120	98.75
008 -0659-014-00 008 -0659-015-00		600 22ND ST 614 22ND ST	Residential Residential	50	6,132	2.000	1.533	3.260	11.518	1,015.49
008 -0659-016-00		618 22ND ST	Residential	40 35	2,026 2,787	1.600 1.400	0.507 0.697	3.260 3.260	6.867 . 6.835	605.47 602.67
008 -0659-017-00	Zone 3	622 22ND ST	Residential	40	2,014	1.600	0.504	3.260	6.857	604.61
008 -0659-018-00		626 22ND ST	Undeveloped	35	٠	1.400	-	0.550	0.770	67.89
008 -0659-019-00 008 -0659-020-00		630 22ND ST 634 22ND ST	Residential Residential	25	1,055	1.000	0.264	3.260	4.120	363.24
008 -0659-020-00		640 22ND ST	Residential	25 49	1,177 3,165	1.000 1.967	0.294 0.791	3.260 3.260	4.219 8.993	372.01 792.86
008 -0659-022-00	Zone 3	22ND ST	Undeveloped	60	-	2.408	-	0.550	1.324	116.75
008 -0659-023-00	Zone 3	2126 M L KING JR WAY	Undeveloped	•	-	-	-	0.550	-	-

APN	Area	Site	Classification	Front Footage	Building Area	(B) Linear Factor	(C) Building Factor	(D) Total Benefit Points	(A) Total Special Benefit Points	Assessment
008 -0659-024-00		3 645 W GRAND AVE	Non-Residential	85	8,000	3.397	2.000	4.000	21.589	1,903.45
008 -0659-025-00 008 -0659-026-00		3 641 W GRAND AVE 3 635 W GRAND AVE	Non-Residential Non-Residential	60 40	15,000 2,945	2,400 1,600	3.750 0.736	4.000 4.000	24.600 9.345	2,168.95 823.94
008 -0659-027-00		3 631 W GRAND AVE	Residential	25	1,003	1.000	0.251	3.260	4.077	359.50
008 -0659-028-00		3 625 W GRAND AVE	Residential	25	2,958	1.000	0.740	3.260	5.671	499.98
008 -0659-029-00		3 619 W GRAND AVE	Residential	50	2,016	2.000	0.504	3.260	8.163	719.72
008 -0659-030-00 008 -0659-031-00		3 611 W GRAND AVE 3 597 W GRAND AVE	Residential Undeveloped	50 25	8,244	2.000 1.000	2.061	3.260 0.550	13.239 0.550	1,167.25 48.49
008 -0659-032-00		3 593 W GRAND AVE	Undeveloped	25		1.000	-	0.550	0.550	48.49
008 -0659-033-00		3 589 W GRAND AVE	Residential	50	4,111	2.000	1.028	3.260	9.870	870.26
008 -0659-037-01 008 -0659-038-00		3 557 W GRAND AVE 3 549 W GRAND AVE	Non-Residential Residential	299	39,903	11.960 1.600	9.976	4.000	87.743	7,736.17
008 -0659-041-01		3 545 W GRAND AVE	Non-Profit/Public Property	40 288	9,505 96,702	11.520	2.376 24.176	3.260 0.800	12.963 28.556	1,142.89 2,517.78
008 -0659-042-00	Zone :	3 533 W GRAND AVE	Residential	50	2,821	2.000	0.705	3.260	8.819	777.57
008 -0659-043-00		3 525 W GRAND AVE	Residential	50	2,536	2.000	0.634	3.260	8.587	757.09
008 -0659-044-00 008 -0660-002-00		3 521 W GRAND AVE 1 2269 TELEGRAPH AVE	Residential Non-Profit/Public Property	67 56	11,076 17,052	2.660 2.228	2.769 4.263	3,260 1,001	17.699 6.498	1,560.45 572.91
008 -0660-003-05		1 2251 TELEGRAPH AVE	Undeveloped	148	.,,,,,,,,	5.922	-	0.689	4.080	359.76
008 -0660-008-02		3 550 W GRAND AVE	Non-Residential	. 50	2,002	2.000	0.501	4.000	10.002	881.86
008 -0660-009-02 008 -0660-012-03		3 556 W GRAND AVE 3 568 W GRAND AVE	Non-Residential Non-Residential	50 75	1,960 5,475	2.000 3.000	0.490 1.369	4.000 4.000	9.960 17.475	878.16 1,540.75
008 -0660-014-04		3 572 W GRAND AVE	Non-Residential	25	1,925	1.000	0.481	4.000	5.925	522.40
008 -0660-021-03		3 626 W GRAND AVE	Non-Residential	50	2,541	2.000	0.635	4.000	10.541	929.38
008 -0660-023-03 008 -0660-024-03		3 632 W GRAND AVE 3 640 W GRAND AVE	Non-Residential Non-Residential	50 137	3,080	2.000	0.770	4.000	11.080	976.91
008 -0660-038-03		3 600 W GRAND AVE	Non-Residential	289	2,262 3,969	5.467 11.555	0.566 0.992	4.000 4.000	24.129 50.188	2,127.44 4,425.02
008 -0660-043-02		3 557 23RD ST	Non-Residential	386	5,432	15.426	1.358	4.000	67.136	5,919.28
008 -0660-052-03		3 W GRAND AVE	Non-Profit/Public Property	417		16.680		0.800	13.344	1,176.52
008 -0660-052-04 008 -0660-055-00		3 517 23RD ST 1 2273 TELEGRAPH AVE	Non-Residential Non-Profit/Public Property	184 35	3,056 5,023	7.356 1,409	0.764 1.256	4.000 1.001	32.480 2.667	2,863.71 235.18
008 -0660-056-00		1 2273 TELEGRAPH AVE	Residential	35	1,544	1.409	0.386	4.076	7.316	645.08
008 -0660-057-00		1 2273 TELEGRAPH AVE	Residential	35	657	1.409	0.164	4.076	6.413	565.39
008 -0660-058-00 008 -0660-059-00		1 2273 TELEGRAPH AVE 1 2273 TELEGRAPH AVE	Residential Common Area	35	853	1.409	0.213	4.076	6.612	583.00
008 -0664-001-00		1 TELEGRAPH AVE	Undeveloped	136		5.440		0.689	3.748	330.48
008 -0664-002-00		1 2331 TELEGRAPH AVE	Non-Residential	33	3,132	1.300	0.783	5.000	10.415	918.31
008 -0664-004-01 008 -0664-005-00	Zone 1	1 2321 TELEGRAPH AVE 1 2315 TELEGRAPH AVE	Undeveloped Residential	65 37	4 007	2.615	4 240	0.689	1.802	158.84
008 -0664-006-00		1 2305 TELEGRAPH AVE	Non-Residential	185	4,997 7,605	1.471 7.391	1.249 1.901	4.076 5.000	11.088 46.459	977.61 4,096.21
008 -0664-007-00	Zone 3	3 514 23RD ST	Residential	40	2,886	1.600	0.722	3.260	7.568	667.27
008 -0664-010-03		3 540 23RD ST	Non-Profit/Public Property	186	32,630	7.440	8.158	0.800	12.478	1,100.20
008 -0664-048-00 008 -0664-049-00		3 NORTHGATE AVE 3 552 23RD ST	Non-Profit/Public Property Non-Profit/Public Property	438 108	•	17.516 4.320	-	0.800 0.800	14.012 3.456	1,235.46 304.68
008 -0665-001-01	Zone 1	2370 TELEGRAPH AVE	Non-Residential	292	11,607	11.664	2.902	5,000	72.829	6,421.24
008 -0665-012-00		2308 TELEGRAPH AVE	Non-Residential	148	11,683	5.932	2.921	5.000	44.265	3,902.82
008 -0665-013-00 008 -0665-014-00		I 2318 TELEGRAPH AVE I TELEGRAPH AVE	Non-Residential Non-Residential	30 28	1,800 625	1.200 1.120	0.450 0.156	5.000 5,000	8.250 6.382	727.43 562.67
008 -0665-015-01	Zone 1		Non-Residential	58	12,530	2.320	3.133	5.000	27.263	2,403.76
008 -0665-016-03		2330 TELEGRAPH AVE	Non-Residential	62	4,011	2.480	1.003	5.000	17.415	1,535.43
008 -0665-017-00 008 -0665-018-00	Zone 1	I 2342 TELEGRAPH AVE I 2354 TELEGRAPH AVE	Residential Non-Residential	33 50	4,944 2,808	1.320 2.000	1.236 0.702	4.076 5.000	10.419	918.60
008 -0674-019-00		2408 TELEGRAPH AVE	Non-Residential	150	8,686	5.990	2.172	5.000	13.511 40.805	1,191.22 3,597.76
008 -0674-020-00		2416 TELEGRAPH AVE	Non-Residential	50	7,694	2.010	1.924	5.000	19.668	1,734.12
008 -0674-021-00 008 -0674-022-01		1 2426 TELEGRAPH AVE 1 2434 TELEGRAPH AVE	Non-Residential Non-Residential	50 191	3,169 10,901	2.000 7.654	0.792 2.725	5,000 5,000	13.962	1,231.01
008 -0674-024-00		2 489 25TH ST	Non-Residential	50	6,000	2.000	1.500	4.166	51,896 14,581	4,575.56 1,285.58
008 -0674-025-00		2 483 25TH ST	Non-Residential	25	2,075	1.000	0.519	4.166	6.327	557.86
008 -0674-026-00 008 -0674-027-00		2 481 25TH ST 2 477 25TH ST	Non-Residential Non-Residential	25 50	2,975 5,950	1.000 2.000	0.744 1.488	4.166	7.264	640.50
008 -0674-028-00		2 471 25TH ST	Non-Residential	50	9,750	2.000	2.438	4.166 4.166	14.529 18.487	1,280.99 1,629.94
008 -0674-029-00		469 25TH ST	Non-Residential	35	4,046	1.400	1.012	4.166	10.046	885.76
008 -0674-034-00 008 -0674-035-00		2 447 25TH ST 2 443 25TH ST	Residential Non-Residential	50	7,366	2,000	1.842	3.343	12.842	1,132.27
008 -0674-036-00		437 25TH ST	Non-Residential	50 60	5,950 7,021	2.000 2.400	1.488 1.755	4.166 4.166	14.529 17.311	1,281.00 1,526.28
008 -0674-037-00	Zone 2	433 25TH ST	Undeveloped	30	•	1.200	•	0.571	0.685	60.41
008 -0674-038-00 008 -0675-001-00		! 427 25TH ST . 2447 TELEGRAPH AVE	Undeveloped Non-Residential	40	40.740	1.600	0.407	0.571	0.914	80.55
008 -0675-002-00		2435 TELEGRAPH AVE	Non-Residential	· 150 50	13,746 4,500	6.000 2.000	3.437 1.125	5.000 5.000	47.183 15.625	4,160.09 1,377.67
008 -0675-003-00	Zone 1	2429 TELEGRAPH AVE	Non-Residential	70	5,456	2.800	1.364	5.000	20.821	1,835.72
008 -0676-001-00		509 SYCAMORE ST	Non-Residential	150	13,500	6.000	3.375	5.000	46.876	4,132.95
008 -0676-002-01 008 -0676-002-02		2525 TELEGRAPH AVE 2519 TELEGRAPH AVE	Non-Residential Non-Residential	40 50	3,600 3,620	1.600 2.000	0.900 0.905	5.000 5.000	12.500 14.525	1,102.11 1,280.66
008 -0676-003-00		2505 TELEGRAPH AVE	Non-Profit/Public Property	162	9,580	6.472	2.395	1.001	8,876	782.54
008 -0688-001-00		2421 TELEGRAPH AVE	Non-Residential	5	1,131	0.198	0.283	5.000	2.406	212.14
008 -0688-002-00 008 -0688-003-00		2421 TELEGRAPH AVE 2421 TELEGRAPH AVE	Non-Residential Non-Residential	5	1,015 948	0.198 0.198	0.254 0.237	5.000 5.000	2.261 2.177	199.36 191.97
008 -0688-004-00		2421 TELEGRAPH AVE	Non-Residential	5	1,397	0.198	0.349	5.000	2.739	241.46
008 -0688-005-00		TELEGRAPH AVE	Common Area	-	•		•		. •	-
008 -0689-001-00 008 -0689-002-00		2407 TELEGRAPH AVE #201 2407 TELEGRAPH AVE #202	Residential Residential	5 5	903 672	0.198 0.198	0.226 0.168	4.076	1.729	152.45
008 -0689-003-00	Zone 1	2407 TELEGRAPH AVE #203	Residential	5	899	0.198	0.100	4.076 4.076	1.494 1.725	131.70 152.09
008 -0689-004-00		2407 TELEGRAPH AVE #204	Residential	5	943	0.198	0.236	4.076	1.770	156.05
008 -0689-005-00 008 -0689-006-00		2407 TELEGRAPH AVE #205 2407 TELEGRAPH AVE #206	Residential Residential	5 5	846 599	0.198 0.198	0.212 0.150	4.076 4.076	1.671 1.419	147.33
008 -0690-001-00		2407 TELEGRAPH AVE #301	Residential	5	897	0.198	0.130	4.076	1.723	125.14 151.91
008 -0690-002-00		2407 TELEGRAPH AVE #302	Residential	5	649	0.198	0.162	4.076	1.470	129.63
008 -0690-003-00 008 -0690-004-00		2407 TELEGRAPH AVE #303 2407 TELEGRAPH AVE #304	Residential Residential	. 5 5	931 944	0.198 0.198	0.233 0.236	4.076 4.076	1.758 1.771	154.97 156.14
008 -0690-005-00		2407 TELEGRAPH AVE #305	Residential	5	846	0.198	0.230	4.076	1.671	147.33
008 -0690-006-00	Zone 1	2407 TELEGRAPH AVE #306	Residential	5	843	0.198	0.211	4.076	1.668	147.06
008 -0690-007-00 008 -0690-008-00		2407 TELEGRAPH AVE #307 2407 TELEGRAPH AVE #308	Residential Residential	5 5	897 838	0.198 0.198	0.224 0.210	4.076 4.076	1.723 1.663	151.91 146.61
			,,,,,,,,,,,,,,,,,,,,,,,,,,,,,,,,,,,,,,,	3	030	0.100	J.2 10	7.070	1,003	140.01

APN	Area	Site	Classification	Front Footage	Building Area	(B) Linear Factor	(C) Building Factor	(D) Total Benefit Points	(A) Total Special Benefit Points	Assessment
008 -0690-009-00	Zone 1	2407 TELEGRAPH AVE #309	Residential	5	715	0.198	0.179	4.076	1.538	135.56
008 -0690-010-00	Zone 1		Residential	5	628	0.198	0.157	4.076	1.449	127.75
008 -0690-011-00	Zone 1		Residential	5	534	0.198	0.134	4.076	1.353	119.30
008 -0690-012-00 008 -0690-013-00	Zone 1 Zone 1	2407 TELEGRAPH AVE #312 2407 TELEGRAPH AVE #313	Residential Residential	5 5	646 627	0.198 0.198	0.162 0.157	4.076 4.076	1.467 1.448	129.36 127.66
008 -0691-001-00	Zone 1		Residential	5	897	0.198	0.137	4.076	1.723	151.91
008 -0691-002-00	Zone 1		Residential	5	649	0.198	0.162	4.076	1.470	129.63
008 -0691-003-00	Zone 1		Residential	5	931	0.198	0.233	4.076	1.758	154.97
008 -0691-004-00	Zone 1		Residential	5	944	0.198	0.236	4.076	1.771	156.14
008 -0691-005-00		2407 TELEGRAPH AVE #405	Residential	5	846	0.198	0.212	4.076	1.671	147.33
008 -0691-006-00 008 -0691-007-00	Zone 1 Zone 1		Residential Residential	5 5	843 897	0.198 0.198	0.211 0.224	4.076 4.076	1.668 1.723	147.06 151.91
008 -0691-008-00	Zone 1		Residential	5	838	0.198	0.210	4.076	1.663	146.61
008 -0691-009-00	Zone 1		Residential	5	715	0.198	0.179	4.076	1.538	135.56
008 -0691-010-00		2407 TELEGRAPH AVE #410	Residential	5	628	, 0.198	0.157	4.076	1.449	127.75
008 -0691-011-00	Zone 1		Residential	5 5	534 646	0.198	0.134	4.076 4.076	1.353 1.467	119.30 129.36
008 -0691-012-00 008 -0691-013-00		2407 TELEGRAPH AVE #412 2407 TELEGRAPH AVE #413	Residential Residential	5	627	0.198 0.198	0.162 0.157	4.076	1.448	127.66
008 -0692-001-00	Zone 1	_	Residential	5	852	0.198	0.213	4.076	1.677	147.87
008 -0692-002-00	Zone 1		Residential	5	604	0.198	0.151	4.076	1,424	125.59
008 -0692-003-00	Zone 1		. Residential	. 5	931	0.198	0.233	4.076	1.758	154.97
008 -0692-004-00 008 -0692-005-00	Zone 1 Zone 1		Residential Residential	5 5	899 825	0.198 0.198	0.225 0.206	4.076 4.076	1.725 1.650	152.09 145.44
008 -0692-006-00	Zone 1		Residential	5	821	0.198	0.205	4.076	1.646	145.09
008 -0692-007-00	Zone 1		Residential	5	. 851	0.198	0.213	4.076	1.676	147.78
008 -0692-008-00	Zone 1		Residential	5	838	0.198	0.210	4.076	1.663	146.61
008 -0692-009-00	Zone 1		Residential	5	715	0.198	0.179	4.076	1.538	135.56
008 -0692-010-00 008 -0692-011-00	Zone 1 Zone 1		Residential Residential	5 5,	628 534	0.198 0.198	0.157 0.134	4.076 4.076	1.449	127.75 119.30
008 -0692-012-00	Zone 1		Residential	5, 5	646	0.198	0.134	4.076	1,467	129.36
008 -0692-013-00		2407 TELEGRAPH AVE #513	Residential	5	627	0.198	0.157	4.076	1.448	127.66
008 -0713-003-00		2018 SAN PABLO AVE	Non-Profit/Public Property	-	-	-	•	0.800	-	-
008 -0713-004-00		635 21ST ST	Non-Profit/Public Property	540	400.000		27.005	0.800	- 20.004	-
008 -0714-005-00 008 -0714-006-00		S 2018 SAN PABLO AVE S 2018 SAN PABLO AVE	Non-Profit/Public Property Non-Residential	519 1	108,900 5,100	20.752 0.040	27.225 1.275	0.800 4.000	38.381 5.259	3,384.02 463.64
008 -0714-010-00		630 THOMAS L BERKLEY WAY	Non-Residential	3	27,426	0.132	6.857	4.000	27.954	2,464.69
008 -0714-011-00		635 21ST ST	Non-Profit/Public Property	-	-	-		0.800	•	-
008 -0714-012-00		630 THOMAS L BERKLEY WAY	Common Area	•		-			-	-
008 -0742-001-00 008 -0742-002-00		630 THOMAS L BERKLEY WAY 630 THOMAS L BERKLEY WAY	Non-Residential	3	2,381	0.132	0.595	4.000	2.909	256.51
008 -0742-002-00		630 THOMAS L BERKLEY WAY	Non-Residential Non-Residential	- 3 3	614 2,400	0.132 0.132	0.154 0.600	4.000 4.000	1.142 2.928	100.71 <sup>258.18</sup>
008 -0743-001-00		630 THOMAS L BERKLEY WAY	Residential	3	803	0.132	0.201	3.260	1.085	95.66
008 -0743-002-00		630 THOMAS L BERKLEY WAY	Residential	3	698	0.132	0.175	3.260	0.999	88.12
008 -0743-003-00		630 THOMAS L BERKLEY WAY	Residential	3	724	0.132	0.181	3.260	1.021	89.99
008 -0743-004-00 008 -0743-005-00		630 THOMAS L BERKLEY WAY 630 THOMAS L BERKLEY WAY	Residential Residential	3 3	797 1,151	0.132 0.132	0.199 0.288	3.260 3.260	1.080 1.369	95.23 120.67
008 -0744-001-00		630 THOMAS L BERKLEY WAY	Residential	3	803	0.132	0.201	3.260	1.085	95.66
008 -0744-002-00		630 THOMAS L BERKLEY WAY	Residential	3	698	0.132	0.175	3.260	0.999	88.12
008 -0744-003-00		630 THOMAS L BERKLEY WAY	Residential	3	724	0.132	0.181	3.260	1.021	89.99
008 -0744-004-00 008 -0744-005-00		630 THOMAS L BERKLEY WAY 630 THOMAS L BERKLEY WAY	Residential	3	797	0.132	0.199	3.260	1.080	. 95.23
008 -0745-001-00		630 THOMAS L BERKLEY WAY	Residential Residential	3 3	1,027 873	0.132 0.132	0.257 0.218	3.260 3.260	1.268 1.142	111.76 100.69
008 -0745-002-00		630 THOMAS L BERKLEY WAY	Residential	3	630	0.132	0.158	3.260	0.944	83.23
008 -0745-003-00		630 THOMAS L BERKLEY WAY	Residential	3	657	0.132	0.164	3.260	0.966	85.17
008 -0745-004-00		630 THOMAS L BERKLEY WAY	Residential	3	728	0.132	0.182	3.260	1.024	90.27
008 -0745-005-00 008 -0745-006-00		630 THOMAS L BERKLEY WAY 630 THOMAS L BERKLEY WAY	Residential Residential	3 3	944` 1,346	0.132 0.132	0.236 0.337	3.260 3.260	1.200 1.528	105.79 134.68
008 -0745-007-00		630 THOMAS L BERKLEY WAY	Residential	3	1,341	0.132	0.335	3.260	1,523	134.32
008 -0745-008-00	Zone 3	630 THOMAS L BERKLEY WAY	Residential	3	1,341	0.132	0.335	3.260	1.523	134.32
008 -0745-009-00		630 THOMAS L BERKLEY WAY	Residential	3	1,341	0.132	0.335	3.260	1.523	134.32
008 -0745-010-00 008 -0745-011-00		630 THOMAS L BERKLEY WAY 630 THOMAS L BERKLEY WAY	Residential	3	1,341	0.132	0.335	3.260	1.523	134.32
008 -0745-012-00		630 THOMAS L BERKLEY WAY	Residential Residential	3	1,341 1,341	0.132 0.132	0.335 0.335	3.260 3.260	1.523 1.523	134.32 134.32
008 -0745-013-00		630 THOMAS L BERKLEY WAY	Residential	3	1,341	0.132	0.335	3.260	1.523	134.32
008 -0745-014-00		630 THOMAS L BERKLEY WAY	Residential	3	1,346	0.132	0.337	3.260	1.528	134.68
008 -0745-015-00		630 THOMAS L BERKLEY WAY 630 THOMAS L BERKLEY WAY	Residential	3	1,229	0.132	0.307	3.260	1.432	126.27
008 -0745-016-00 008 -0745-017-00		630 THOMAS L BERKLEY WAY	Residential Residential	3 3	742 713	0.132 0.132	0.186 0.178	3.260 3.260	1.035 1.012	91.28 89.19
008 -0745-018-00		630 THOMAS L BERKLEY WAY	Residential	3	1,168	0.132	0.170	3.260	1.382	121.89
008 -0745-019-00		630 THOMAS L BERKLEY WAY	Residential	3	862	0.132	0.216	3.260	1,133	99.90
008 -0745-020-00		630 THOMAS L BERKLEY WAY	Residential	3	862	0.132	0.216	3.260	1.133	99.90
008 -0745-021-00 008 -0745-022-00		630 THOMAS L BERKLEY WAY 630 THOMAS L BERKLEY WAY	Residential	3	862	0.132	0.216	3.260	1.133	99.90
008 -0745-023-00		630 THOMAS L BERKLEY WAY	Residential Residential	3 3	862 862	0.132 0.132	0.216 0.216	3.260 3.260	1.133 1.133	99.90 99.90
008 -0745-024-00		630 THOMAS L BERKLEY WAY	Residential	3	862	0.132	0.216	3.260	1.133	99.90
008 -0746-001-00		630 THOMAS L BERKLEY WAY	Residential	3	873	0.132	0.218	3.260	1.142	100.69
008 -0746-002-00		630 THOMAS L BERKLEY WAY	Residential	3	630	0.132	0.158	3.260	0.944	83.23
008 -0746-003-00 008 -0746-004-00		630 THOMAS L BERKLEY WAY 630 THOMAS L BERKLEY WAY	Residential	3 3	657	0.132	0.164	3.260	0.966	85.17
008 -0746-005-00		630 THOMAS L BERKLEY WAY	Residential Residential	3	728 944	0.132 0.132	0.182 0.236	3.260 3.260	1.024 1.200	90.27 105.79
008 -0746-006-00	Zone 3	630 THOMAS L BERKLEY WAY	Residential	3	1,229	0.132	0.307	3.260	1.432	126.27
008 -0746-007-00		630 THOMAS L BERKLEY WAY	Residential	3	742	0.132	0.186	3.260	1.035	91.28
008 -0746-008-00 008 -0746-009-00		630 THOMAS L BERKLEY WAY 630 THOMAS L BERKLEY WAY	Residential Residential	3 3	713 1,168	0.132	0.178	3.260	1.012	89.19
008 -0746-010-00		630 THOMAS L BERKLEY WAY	Residential	3	862	0.132 0.132	0.292 0.216	3.260 3.260	1.382 1.133	121.89 99.90
008 -0746-011-00	Zone 3	630 THOMAS L BERKLEY WAY	Residential	3	862	0.132	0.216	3.260	1.133	99.90
008 -0746-012-00		630 THOMAS L BERKLEY WAY	Residential	3	862	0.132	0.216	3.260	1,133	99.90
008 -0746-013-00 008 -0746-014-00		630 THOMAS L BERKLEY WAY	Residential	3	862	0.132	0.216	3.260	1.133	99.90
008 -0746-014-00		630 THOMAS L BERKLEY WAY 630 THOMAS L BERKLEY WAY	Residential Residential	3 3	862 862	0.132 0.132	0.216 0.216	3.260 3.260	1,133 1,133	99.90 99.90
008 -0747-001-00		630 THOMAS L BERKLEY WAY	Residential	3	873	0.132	0.218	3.260	1.142	100.69
008 -0747-002-00	Zone 3	630 THOMAS L BERKLEY WAY	Residential	3	630	0.132	0:158	3.260	0.944	83.23

APN	Area	Site	Classification	Front Footage	Building Area	(B) Linear Factor	(C) Building Factor	(D) Total Benefit Points	(A) Total Special Benefit Points	Assessment
008 -0747-003-00		630 THOMAS L BERKLEY WAY	Residential	3	657	0.132	0.164	3.260	0.966	85.17
008 -0747-004-00	Zone 3	630 THOMAS L BERKLEY WAY	Residential	3	728	0.132	0.182	3.260	1.024	90.27
008 -0747-005-00 008 -0747-006-00		630 THOMAS L BERKLEY WAY 630 THOMAS L BERKLEY WAY	Residential	3 3	944	0.132	0.236	3.260 3.260	1.200	105.79
008 -0747-007-00		630 THOMAS L BERKLEY WAY	Residential Residential	3	1,419 1,435	0.132 0.132	0.355 0.359	3.260	1.587 1.600	139.93 141.08
008 -0747-008-00		630 THOMAS L BERKLEY WAY	Residential	3	1,435	0.132	0.359	3.260	1,600	141.08
008 -0747-009-00		630 THOMAS L BERKLEY WAY	Residential	3	1,435	0.132	0.359	3.260	1.600	141.08
008 -0747-010-00 008 -0747-011-00		630 THOMAS L BERKLEY WAY 630 THOMAS L BERKLEY WAY	Residential Residential	3	1,435 1,435	0.132 0.132	0.359 0.359	3.260 3.260	1.600 1.600	141.08 141.08
008 -0747-012-00	Zone 3	630 THOMAS L BERKLEY WAY	Residential	- 3	1,435	0.132	0.359	3.260	1.600	141.08
008 -0747-013-00		630 THOMAS L BERKLEY WAY	Residential	3 3	1,435	0.132	0.359	3.260	1.600	141.08
008 -0747-014-00 008 -0747-015-00		630 THOMAS L BERKLEY WAY 630 THOMAS L BERKLEY WAY	Residential Residential	3	1,419 1,229	0.132 0.132	0.355 0.307	3.260 3.260	1.587 1.432	139.93 126.27
008 -0747-016-00	Zone 3	630 THOMAS L BERKLEY WAY	Residential	3	742	0.132	0.186	3.260	1.035	91.28
008 -0747-017-00 008 -0747-018-00		630 THOMAS L BERKLEY WAY 630 THOMAS L BERKLEY WAY	Residential Residential	3 3	713 1,168	0.132 0.132	0.178 0.292	3.260 3.260	1.012 1.382	89.19 121.89
008 -0747-019-00		630 THOMAS L BERKLEY WAY	Residential	3	862	0.132	0.232	3.260	1.133	99.90
008 -0747-020-00		630 THOMAS L BERKLEY WAY	Residential	3	862	0.132	0.216	3.260	1.133	99.90
008 -0747-021-00		630 THOMAS L BERKLEY WAY 630 THOMAS L BERKLEY WAY	Residential Residential	3 3	862 862	0.132 0.132	0.216 0.216	3.260 3.260	1.133 1.133	99.90 99.90
008 -0747-023-00		630 THOMAS L BERKLEY WAY	Residential	3	862	0.132	0.216	3.260	1.133	99.90
008 -0747-024-00		630 THOMAS L BERKLEY WAY	Residential	3	862	0.132	0.216	3,260	1.133	99.90
008 -0748-001-00 008 -0748-002-00		630 THOMAS L BERKLEY WAY 630 THOMAS L BERKLEY WAY	Residential Residential	3 3	873 630	0.132 0.132	0.218 0.158	3.260 3.260	1.142 0.944	100.69 83.23
008 -0748-003-00		630 THOMAS L BERKLEY WAY	Residential	3	657	0.132	0.164	3.260	0.966	85.17
008 -0748-004-00		630 THOMAS L BERKLEY WAY	Residential	3	728	0.132	0.182	3.260	1.024	90.27
008 -0748-005-00 008 -0748-006-00		630 THOMAS L BERKLEY WAY 630 THOMAS L BERKLEY WAY	Residential Residential	3 3	944 1,229	0.132 0,132	0.236 0.307	3.260 3.260	1.200 1.432	105.79 126.27
008 -0748-007-00	Zone 3	630 THOMAS L BERKLEY WAY	Residential	3	742	0.132	0.186	3.260	1.035	91.28
008 -0748-008-00		630 THOMAS L BERKLEY WAY	Residential	3.	713	0.132	0.178	3.260	1.012	89.19
008 -0748-009-00 008 -0748-010-00		630 THOMAS L BERKLEY WAY 630 THOMAS L BERKLEY WAY	Residential Residential	3	1,168 862	0.132 0.132	0.292 0.216	3.260 3.260	1.382 1.133	121.89 99.90
008 -0748-011-00	Zone 3	630 THOMAS L BERKLEY WAY	Residential	3	862	0.132	0.216	3.260	1.133	99.90
008 -0748-012-00		630 THOMAS L BERKLEY WAY	Residential	3	862	0.132	0.216	3.260	1.133	99.90
008 -0748-013-00 008 -0748-014-00		630 THOMAS L BERKLEY WAY 630 THOMAS L BERKLEY WAY	Residential Residential	3 3	862 862	0.132 0.132	0.216 0.216	3.260 3.260	1,133 1,133	99.90 99.90
008 -0748-015-00	Zone 3	630 THOMAS L BERKLEY WAY	Residential	3	862	0.132	0.216	3.260	1.133	99.90
009 -0682-001-01 009 -0682-001-02		2633 TELEGRAPH AVE 2633 TELEGRAPH AVE	Non-Residential	455	135,036	18.200	33.759	5.000	259.795	22,905.75
009 -0682-002-00		2615 TELEGRAPH AVE	Non-Residential Non-Residential	543 220	103,446 9,943	21.732 8.800	25.862 2.486	5.000 5.000	237.967 56.429	20,981.23 4,975.29
009 -0682-031-04	Zone 1	553 27TH ST	Non-Residential	62	21,106	2.478	5.277	5.000	38,773	3,418.52
009 -0683-004-00 009 -0683-005-00		420 25TH ST 426 25TH ST	Non-Residential Non-Residential	33 40	3,825 4,600	1.300	0.956	4.166	9.400	828.75
009 -0683-007-01		25TH ST	Non-Residential	60	4,000	1.600 2.400	1.150 1.062	4.166 4.166	11.457 14.423	1,010.12 1,271.66
009 -0683-008-02		440 25TH ST	Non-Residential	100	4,000	4.000	1.000	4.166	20.830	1,836.58
009 -0683-009-00 009 -0683-010-01		450 25TH ST 456 25TH ST	Undeveloped Non-Residential	53 100	9,908	2.112 4.000	2.477	0.571 4.166	1.206 26.983	106.32 2,379.08
009 -0683-012-00		470 25TH ST	Non-Residential	25	4,960	1.000	1.240	4.166	9.332	822.78
009 -0683-013-00		472 25TH ST	Undeveloped	25	•	1.000	-	0.571	0.571	50.35
009 -0683-014-00 009 -0683-015-00		474 25TH ST 478 25TH ST	Undeveloped Non-Residential	25 25	4,686	1.000	1.172	0.571 4.166	0.571 9.047	50.35 797.62
009 -0683-016-00		482 25TH ST	Non-Residential	50	5,900	2.000	1.475	4.166	14.477	1,276.41
009 -0683-017-00 009 -0683-018-00		488 25TH ST 498 25TH ST	Non-Residential	100	23,732	4.000	5.933	4.166	41.381	3,648.51
009 -0683-019-00		2518 TELEGRAPH AVE	Residential Non-Residential	146 48	1,600 4,606	5.820 1.900	0.400 1.152	4.076 5.000	25.353 15.258	2,235.32 1,345.27
009 -0683-020-00	Zone 1	2532 TELEGRAPH AVE	Non-Residential	48	4,722	1.900	1.181	5.000	15.403	1,358.04
009 -0683-021-01 009 -0683-024-00		2538 TELEGRAPH AVE 437 26TH ST	Non-Residential	289 50	17,764	11.550	4.441	5.000	79.953	7,049.30
009 -0683-025-00		437 26TH ST	Undeveloped Non-Residential	35	3,250	2.000 1.400	0.813	0.571 4.166	1.142 9.217	100.69 812.68
009 -0683-026-00		427 26TH ST	Residential	33	2,511	1.300	0.628	3.343	6.445	568.20
009 -0683-027-00 009 -0683-028-01		421 26TH ST 411 26TH ST	Residential Non-Residential	32 110	2,511	1.300	0.628	3.343	6.444	568.19
009 -0683-034-00		375 26TH ST	Non-Residential	40	9,800 4,746	4.400 1.600	1.187	4.166 4.166	28.537 11.609	2,516.07 1,023.55
009 -0683-035-00		367 26TH ST	Non-Residential	67	7,911	2,667	1.978	4.166	19.350	1,706.07
009 -0683-038-00 009 -0683-040-01		401 26TH ST 385 26TH ST	Non-Residential Non-Residential	90 50	10,620 2,820	3.605 2.000	2.655 0.705	4.166 4.166	26.078 11.269	2,299.23 993.60
009 -0683-041-00	Zone 2	379 26TH ST	Non-Residential	60	7,110	2.411	1.778	4.166	17.451	1,538.62
009 -0684-001-00 009 -0684-003-02		2735 WEBSTER ST 2619 BROADWAY	Non-Residential	397	37,660	15.867	9.415	4.166	105.327	9,286.50
009 -0684-004-08		401 27TH ST	Non-Profit/Public Property Non-Residential	518 453	39,421 28,800	20.722 18.128	9.855 7.200	0.842 4.166	25.746 105.517	2,269.98 9,303.28
009 -0684-005-01	Zone 2	404 26TH ST	Non-Profit/Public Property	169	8,688	6.770	2.172	0.842	7.529	663.82
009 -0684-006-00 009 -0684-007-01		416 26TH ST 420 26TH ST	Non-Residential	40	4,000	1.600	1.000	4.166	10.832	955.00
009 -0684-007-01		426 26TH ST	Residential Residential	40 40	3,466 4,532	1.600 1.600	0.867 1.133	3.343 3.343	8.246 9.137	727.01 805.57
009 -0684-008-00	Zone 2	434 26TH ST	Residential	40	2,532	1.600	0.633	3.343	7.465	658.18
009 -0684-009-00 009 -0684-011-00		438 26TH ST 2600 TELEGRAPH AVE	Residential	40 277	2,869	1.600	0.717	3.343	7.747	683.02
009 -0684-012-01		2630 TELEGRAPH AVE	Non-Residential Non-Residential	326	7,513 2,731	11.098 13.060	1.878 0.683	5.000 5.000	64.883 68.712	5,720.63 6,058.24
009 -0684-017-01		185 27TH ST	Non-Residential	91	1,280	3.640	0.320	4.166	16.498	1,454.59
009 -0684-018-00 009 -0684-019-00		473 27TH ST 471 27TH ST	Residential Residential	44 36	1,744 2,896	1.760 1.440	0.436 0.724	3.343 3.343	7.341 7.234	647.27 637.84
009 -0684-029-04		2710 TELEGRAPH AVE	Non-Residential	492	20,060	19.682	5.015	5.000	123.486	10,887.55
009 -0684-030-01	Zone 2	451 28TH ST	Non-Residential	140	6,100	5.601	1.525	4.166	29.686	2,617.35
009 -0684-031-01 009 -0684-032-01		443 28TH ST 470 27TH ST	Residential Non-Profit/Public Property	85 296	7,745 40,932	3.401 11.846	1.936 10.233	3.343 0.842	17.843 18.590	1,573.20 1,639.10
009 -0684-035-02	Zone 2	115 28TH ST	Non-Profit/Public Property	162	8,536	6.484	2.134	0.842	7.256	639.78
009 -0684-036-03 009 -0684-037-01		111 28TH ST 103 28TH ST	Non-Profit/Public Property	188	3,761	7.522	0.940	0.842	7.125	628.20
009 -0684-038-00		125 28TH ST #101A	Non-Residential Residential	181 10	2,303 . 1,126	7.240 0.404	0.576 0.282	4.166 3.343	32.562 2.291	2,870.94 201.97
009 -0684-039-00	Zone 2	125 28TH ST #101B	Residential .	10	1,375	0.404	0.344	3.343	2.499	220.31
009 -0684-040-00 009 -0684-041-00		125 28TH ST #102A 126 27TH ST #102B	Residential Residential	10 10	997 1,685	0.404 0.404	0.249 0.421	3.343 3.343	2.183 2.758	192,46 243,16
200 2007 077 00			roomonia	10	1,000	0.404	U.42 I	0.040	2.138	243, 10

APN	Area	Site	Classification	Front Footage	Building Area	(B) Unear Factor	(C) Building Factor	(D) Total Benefit Points	(A) Total Special Benefit Points	Assessment
009 -0684-042-00		2 425 28TH ST #103A	Residential	10	1,152	0.404	0.288	3.343	2.312	203.88
009 -0684-043-00 009 -0684-044-00		2 425 28TH ST #103B 2 425 28TH ST #104A	Residential Residential	10 10	1,312 956	0.404 0.404	0.328 0.239	3.343 3.343	2.446 2.149	215.67 189.44
009 -0684-045-00		2 426 27TH ST #104B	Residential	10	1,293	0.404	0.323	3.343	2.430	214.27
009 -0684-046-00	Zone 2	2 426 27TH ST #105B	Residential	10	1,270	0.404	0.318	3.343	2.411	212.58
009 -0684-047-00		2 425 28TH ST #201A	Residential	10	1,210	0.404	0.303	3.343	2.361	208.16
009 -0684-048-00 009 -0684-049-00		2 425 28TH ST #201B 2 425 28TH ST #202A	Residential Residential	10 10	1,275 912	0.404 0.404	0.319 0.228	3.343 3.343	2.415 2.112	212.95 186.20
009 -0684-050-00		2 425 28TH ST #202B	Residential	10	1,265	0.404	0.316	3.343	2.407	212.21
009 -0684-051-00		2 425 28TH ST #203A	Residential	10	1,375	0.404	0.344	3.343	2.499	220.31
009 -0684-052-00		2 426 27TH ST #203B 2 425 28TH ST #204A	Residential	10	1,248	0.404	0.312	3.343	2.393	210.96
009 -0684-053-00 009 -0684-054-00		2 425 28TH ST #204A 2 425 28TH ST #204B	Residential Residential	10 10	1,050 1,322	0.404 0.404	0.263 0.331	3.343 3.343	2.227 2.454	196.37 216.41
009 -0684-055-00		2 425 28TH ST #205A	Residential	10	966	0.404	0.242	3,343	2.157	190.18
009 -0684-056-00		2 425 28TH ST #205B	Residential	10	1,240	0.404	0.310	3.343	2.386	210.37
009 -0684-057-00 009 -0684-058-00		2 425 28TH ST #206A 2 425 28TH ST	Residential Common Area	10	1,060	0.404	0.265	3.343	2.236	197.10
009 -0688-014-03		2800 TELEGRAPH AVE	Non-Residential	245	2,524	9.801	0.631	5.000	52.159	4,598.77
009 -0688-015-00		2850 TELEGRAPH AVE	Non-Residential	121	9,346	4.859	2.337	5.000	35.976	3,171.96
009 -0688-016-00		2864 TELEGRAPH AVE	Non-Profit/Public Property	45	3,964	1.800	0.991	1.001	2.794	246.34
009 -0688-017-00 009 -0688-018-00		I 2870 TELEGRAPH AVE I 2878 TELEGRAPH AVE	Non-Residential Non-Residential	50 184	3,751 9,484	2.000 7.345	0.938 2.371	5.000 5.000	14.690 48.578	1,295.17 4,283.08
009 -0689-001-00		2719 TELEGRAPH AVE	Non-Residential	160	6,150	6.412	1.538	5.000	39.746	3,504.38
009 -0689-002-03	Zone 1	2701 TELEGRAPH AVE	Non-Residential	135	2,605	5.391	0.651	5.000	30,212	2,663.74
009 -0690-001-00		2781 TELEGRAPH AVE	Non-Residential	160	4,095	6.420	1.024	5.000	37.217	3,281.40
009 -0690-002-00 009 -0690-005-01		2775 TELEGRAPH AVE 2757 TELEGRAPH AVE	Non-Residential Non-Residential	46 302	4,050 10,112	1.841 12.060	1,013 2,528	5.000 5.000	14.269 72.941	1,258.04 6,431.08
009 -0697-003-00		2821 TELEGRAPH AVE	Non-Residential	43	7,436	1.727	1.859	5.000	17.932	1,581.08
009 -0697-004-00		2811 TELEGRAPH AVE	Non-Residential	214	4,950	8.563	1.238	5.000	49.001	4,320.30
009 -0697-044-01 009 -0697-049-00		525 29TH ST 2831 TELEGRAPH AVE	Non-Profit/Public Property Non-Residential	266 74	12,257	10.659	3.064	1.001	13.737	1,211.19
009 -0698-032-00		2935 TELEGRAPH AVE	Residential	755	7,414 212,785	2.941 30.208	1.854 53.196	5.000 4.076	23.972 339.957	2,113.60 29,973.53
009 -0699-012-01	Zone 1	2914 TELEGRAPH AVE	Non-Residential	197	10,857	7.866	2.714	5.000	52.904	4,664.43
009 -0699-013-00		2920 TELEGRAPH AVE	Undeveloped	45		1.800		0.689	1.240	109.35
009 -0699-014-00 009 -0699-015-00		2928 TELEGRAPH AVE 2934 TELEGRAPH AVE	Non-Residential Non-Residential	45 30	2,784 5,220	1.800 1.200	0.696 1.305	5.000 5.000	. 12.480 12.525	1,100.33 1,104.30
009 -0699-016-00		2940 TELEGRAPH AVE	Residential	30	2,784	1.200	0.696	4.076	7.728	681.37
009 -0699-017-00		2948 TELEGRAPH AVE	Residential	29	2,846	1.140	0.712	4.076	7.547	665.39
009 -0699-018-00 009 -0699-019-00		2950 TELEGRAPH AVE 2958 TELEGRAPH AVE	Non-Residential	28	2,984	1.135	0.746	5.000	9.404	829.13
009 -0699-039-00		491 30TH ST #101	Non-Residential Non-Residential	38 32	3,386 1,729	1.540 1.282	0.847 0.432	5.000 5.000	11.932 8.571	1,052.07 755.69
009 -0699-040-00		491 30TH ST #102	Non-Residential	32	1,729	1.282	0.432	5.000	8.571	755.69
009 -0699-041-00		491 30TH ST #103	Non-Residential	32	1,729	1.282	0.432	5.000	8.571	755.69
009 -0699-042-00 009 -0699-043-00		491 30TH ST #201 491 30TH ST #202	Non-Residential Non-Residential	32 32	1,729 1,729	1.282 1.282	0.432 0.432	5.000 5.000	8.571 8.571	755.69
009 -0699-044-00		491 30TH ST	Common Area	-	1,725	1.202	0.432	5.000	0.571	755.69
009 -0708-001-02	Zone 1	515 31ST ST	Non-Profit/Public Property	277	. 13,177	11.064	3.294	1.001	14.373	1,267.25
009 -0708-002-00		3031 TELEGRAPH AVE	Non-Residential	45	7,167	1.800	1.792	5.000	17.960	1,583.47
009 -0708-003-00 009 -0708-004-00		3027 TELEGRAPH AVE 3007 TELEGRAPH AVE	Residential Non-Residential	40 268	11,646 10,843	1.600 10.716	2.912 2.711	4.076, 5.000	18.389 67.134	1,621.37 5,919.09
009 -0715-001-00		3147 TELEGRAPH AVE	Non-Residential	139	5,794	5.579	1.449	5.000	35,138	3,098.08
009 -0715-002-00		3145 TELEGRAPH AVE	Residential	35	2,231	1.400	0.558	4.076	7.980	703.59
009 -0715-003-00 009 -0715-004-00		3137 TELEGRAPH AVE 3127 TELEGRAPH AVE	Residential	35	2,134	1.400	0.534	4.076	7.881	694.88
009 -0715-005-00		3121 TELEGRAPH AVE	Residential Residential	40 79	3,980 7,430	1.603 3.179	0.995 1.858	4.076 4.076	10,589 20,530	933.61 1,810.08
009 -0715-006-00		3109 TELEGRAPH AVE	Non-Residential	157	8,688	6.299	2.172	5.000	42.354	3,734.25
009 -0716-001-00		3239 TELEGRAPH AVE	Residential	141	4,111	5.658	1.028	4.076	27.252	2,402.76
009 -0716-002-00 009 -0716-003-00		3231 TELEGRAPH AVE 3223 TELEGRAPH AVE	Residential Residential	43 40	5,392 4,130	1.726 1.606	1,348 1.033	4.076	12.530	1,104.77
009 -0716-004-00		3217 TELEGRAPH AVE	Residential	45	2,474	1.816	0.619	4.076 4.076	10.753 9.924	948.11 875.00
009 -0716-005-00		3207 TELEGRAPH AVE	Non-Residential	151	46,964	6.039	11.741	5.000	88.898	7,837.99
009 -0726-001-00		3343 TELEGRAPH AVE	Undeveloped	141	-	5.658		0.689	3.898	343.72
009 -0726-002-00 009 -0726-003-00		3333 TELEGRAPH AVE 3321 TELEGRAPH AVE	Non-Residential Non-Residential	41 42	4,942 6,118	1.645 1.693	1.236 1.530	5.000 5.000	14.404 16.115	1,269.96 1,420.81
009 -0726-004-00		3315 TELEGRAPH AVE	Residential	225	22,102	8.988	5.526	4.076	59.157	5,215.79
009 -0736-017-01		3407 ELM ST	Non-Residential	405	13,377	16.193	3.344	5.000	97.685	8,612.75
009 -0737-051-00		3425 TELEGRAPH AVE 3401 TELEGRAPH AVE	Residential	48	5,498	1.937	1.375	4.076	13.498	1,190.13
009 -0737-052-00 009 -0746-002-01		494 HAWTHORNE AVE	Non-Residential Non-Residential	319 200	21,606 4,050	12.756 7,994	5.402 1.013	5.000 5.000	90.788 45.034	8,004.60 3,970.54
009 -0746-004-00	Zone 1	3300 TELEGRAPH AVE	Non-Residential	60	2,016	2.399	0.504	5.000	14.514	1,279.69
009 -0746-006-01		3330 TELEGRAPH AVE	Non-Residential	276	9,716	11.047	2.429	5.000	67.378	5,940.60
009 -0746-025-00 009 -0746-026-00		3200 TELEGRAPH AVE 3100 TELEGRAPH AVE	Non-Residential Non-Residential	417 271	14,836 54,829	16.681	3.709	5.000	101.952	8,988.94
009-0746-027-00		450 30TH ST	Non-Residential	384	3,337	10.853 15.351	13.707 0.834	5.000 5.000	122.803 80.927	10,827.35 7,135.24
009 -0746-044-00	Zone 1	3240 TELEGRAPH AVE	Non-Residential	9	3,623	0.360	0.906	5.000	6.329	558.00
009 -0746-045-00		3240 TELEGRAPH AVE	Residential	9	2,801	0.360	0.700	4.076	4.322	381.03
009 -0746-046-00 009 -0746-047-00		3240 TELEGRAPH AVE 3242 TELEGRAPH AVE	Residential Non-Residential	· 9	621 882	0.360	0.155	4.076	2.100	185.17
009 -0746-048-00		3244 TELEGRAPH AVE	Non-Residential	9	882 817	0.360 0.360	0.221 0.204	5.000 5.000	2.903 2.821	255.91 248.75
009 -0746-049-00	Zone 1	3246 TELEGRAPH AVE	Non-Residential	9	1,256	0.360	0.314	5.000	3.370	297.13.
009 -0746-050-00	Zone 1	3240 TELEGRAPH AVE	Common Area	-	· · · · · · · · · · · · · · · · · · ·	<u> </u>			-	•
TOTALS									6,412.580	\$565,387.87

TOTALS 8,412.580 \$685,387.87

### 9. REFERENCES

- Victoria Transport Policy Institute. (2011). Community Livability. Helping to Create Attractive, Safe, Cohesive Communities. Retrieved from http://www.vtpi.org/tdm/tdm97.htm.
- U.S Department of Transportation. Federal Highway Administration. (n.d). Safety Benefits of Walkways, Sidewalks, and Paved Shoulders. Retrieved from http://safety.fhwa.dot.gov.
- Davis, K. (2012). Complete Streets Spark Economic Development. Retrieved from Smart Growth America website: http://www.smartgrowthamerica.org/complete-streets/complete-streets-fundamentals/ factsheets/economic-revitalization
- Alameda County Transportation Commission. (2015). Comprehensive Circulation Study for Downtown Oakland and Access to/from West Alameda. Retrieved from http://www2.oaklandnet.com/oakca1/groups/ceda/documents/agenda/oak055800.pdf
- U.S Department of Transportation. Federal Highway Administration. (2011). Summary of Travel Trends: 2009 National Household Travel Survey. (Report No. FHWA-PL-11-022). Retrieved from http://nhts.ornl.gov/
- Area Vibes. (2017). Oakland, CA Neighborhoods. Retrieved from http://www.areavibes.com/oakland-ca/neighborhoods/
- U.S. Census Bureau. (2017). *QuickFacts, Oakland city, California*. Retrieved from http://www.census.gov/quickfacts/table/PST045215/0653000
- Oakland Planning Department. (n.d.). Oakland, California, Planning Code. Retrieved from http://www2.oaklandnet.com/oakca/groups/ceda/documents/report/oak032032.pdf

#### Exhibit B

(to the Resolution of Intention to Form the KCBD 2017, as Amended May 16, 2017)

### CITY OF OAKLAND KOREATOWN/NORTHGATE COMMUNITY BENEFIT DISTRICT 2017 PROPERTY OWNER BALLOT

This ballot is for the property owners of the parcel(s) identified below by Assessment Parcel Numbers (APN), which parcel(s) is/are located within the proposed Koreatown/Northgate Community Benefit District 2017 (hereinafter "Koreatown/Northgate CBD 2017") in the City of Oakland. A Copy of the Community Benefit District Plan (as Amended May 16, 2017) is enclosed with this Ballot. Please advise the City of Oakland as soon as possible at (510) 238-6176, if the owner and/or assessment information set forth below is incorrect.

This ballot may be used to express either support for, or opposition to, the proposed Koreatown/Northgate CBD 2017 assessment. In order to be counted, this ballot must be completed, signed, and dated below by an owner of the identified parcel(s) or by an authorized representative of the owner. The ballot must be returned to the City Clerk of Oakland either by mail or in person to: Office of the City Clerk, Oakland City Hall, One Frank H. Ogawa Plaza, First Floor, Oakland, CA, 94612, Attn: Koreatown/Northgate CBD 2017. If a majority (as weighted by assessment amount) of ballots received oppose the Koreatown/Northgate CBD 2017 assessment, the Koreatown/Northgate CBD 2017 will not be established and the Koreatown/Northgate CBD 2017 assessment will not be levied.

Mail Delivery:	If by mail, fold and insert the ballot in the enclosed pre-addressed envelope, seal the envelope, add postage, and deposit in the U.S. mail.						
Personal Delivery:	If in person, fold and insert the ballot in the enclosed pre-addressed envelope, seal the envelope						

If in person, fold and insert the ballot in the enclosed pre-addressed envelope, seal the envelope provided, and deliver to the City Clerk's office (address shown above) or deliver to the City Clerk at the public hearing on the Koreatown/Northgate CBD 2017.

The assessment shall not be imposed if the ballots submitted in opposition to the assessment exceed the ballots submitted in favor of the assessment, with the ballots weighted according to the proportional financial obligation of the affected property.

IN ORDER TO BE COUNTED, THIS BALLOT MUST BE RECEIVED BY THE CITY CLERK PRIOR TO THE CLOSE OF THE PUBLIC INPUT PORTION OF THE PUBLIC HEARING ON THE KOREATOWN/NORTHGATE COMMUNITY BENEFIT DISTRICT 2017, WHICH IS SCHEDULED FOR JULY 18, 2017, AT 6:30 PM IN THE CITY COUNCIL CHAMBERS, OAKLAND CITY HALL, 1 FRANK OGAWA PLAZA, OAKLAND, CALIFORNIA 94612. To cast this ballot, check the appropriate box below (either yes or no), sign the ballot at the bottom, and return either this entire page or the portion below this line.

	BALLOT  Please mark in the box below to cast your vote:								
	YES, I am in favor of the formation of the district and the proposed assessments on the parcel(s) identified on this ballot.								
	NO, I oppose the formation of the district and the proposed assessment on the parcel(s) ic	lentified on this ballo							
Owner Xxxx	APN xxxx \$xxx	Assessment xxx							
Total Ko	preatown/Northgate Community Benefit District 2017 Assessment Amount (Votes Eligible)	\$							
NAME (	PRINTED)								

DATE

**SIGNATURE**