

## FILED OFFICE OF THE CITY CLERK OAKLAND

## 20A GRANDA: DEPORT

TO: Sabrina B. Landreth

City Administrator

FROM: Brooke A. Levin

Director, Public Works

**SUBJECT:** Tract No. 8185 Subdivision Map,

4901 Broadway

DATE: September 4, 2015

City Administrator Approval

Date:

## RECOMMENDATION

Staff recommends that the City Council adopt the following:

Resolution Conditionally Approving A Final Map For Tract No. 8185 Located At 4901 Broadway For A Five Lot Subdivision For SRM Development LLC; and

Resolution Authorizing The City Administrator Or Designee To Enter Into A Subdivision Improvement Agreement With SRM Development LLC For Deferred Construction Of Public Infrastructure Improvements As A Condition To Final Map Approval For Tract No. 8185 Located At 4901 Broadway

## **EXECUTIVE SUMMARY**

Adopting the two resolutions will authorize the City Engineer and City Clerk to execute the Final Subdivision Map for recording with the Alameda County Clerk-Recorder and authorize the City Administrator or designee to execute the Subdivision Improvement Agreement ("SIA") with SRM Development LLC for deferred construction of public infrastructure improvements.

The purpose of submitting the Final Subdivision Map to the City Council is to ensure that the Council and the public remain informed about development in the City. The controlling discretionary action to be taken by the City relating to a subdivision map was at the Tentative Subdivision Map stage.

## **BACKGROUND/ LEGISLATIVE HISTORY**

SRM Development LLC ("Subdivider") is the owner in fee title and subdivider of nine (9) parcels comprising approved Tentative Tract Map No. 8185. On March 18, 2015, the Planning Commission approved the tentative subdivision map and land use entitlements (PLN14248), subject to various conditions of approval, and confirmed staff's environmental determination that the proposal was exempt from the California Environmental Quality Act (CEQA) review under CEQA Guidelines sections 15183, 15301 and 15332.

Item:	
	City Council
	October 6, 2015

Sabrina B. Landreth, City Administrator

Subject: Tract No. 8185 Subdivision Map, 4901 Broadway

Date: September 4, 2015 Page 2

The Subdivider has presented a Final Map to the City that proposes subdivision of nine (9) existing parcels located at 4901 Broadway into five (5) parcels for construction of four (4) townhouses and a five-story building consisting of 126 residential units with ground-floor commercial space. The City Engineer has determined that the Final Subdivision Map is in substantial compliance with the approved tentative subdivision map.

As set forth in California Government Code section 66474.1 (Subdivision Map Act), approval of a Final Subdivision Map is an administrative, ministerial, and mandatory action by the City Council once the City Engineer has determined that the Final Subdivision Map conforms substantially with the previously approved Tentative Subdivision Map and is technically correct (correct map size and medium, correct metes and bounds, required signatures, required statements, required licensures, etc.).

The purpose of submitting the Final Subdivision Map to the City Council is to ensure that the Council and the public remain informed about development in the City. The controlling discretionary action to be taken by the City relating to a subdivision map was at the Tentative Subdivision Map stage.

Government Code section 66462 authorizes the City to enter into a Subdivision Improvement Agreement (SIA) with the Subdivider as a condition precedent to the approval of the final map if, at the time of approval of the final map, any required public improvements have not been completed and accepted. Approval of the SIA will enable the City to enter into a binding legal agreement with the Subdivider to ensure that the Subdivider complies with City-imposed conditions of approval and other legal requirements.

## **ANALYSIS AND POLICY ALTERNATIVES**

Adoption of this resolution will allow the City Administrator or designee to enter into a Subdivision Improvement Agreement with SRM Development LLC for deferred construction of public infrastructure improvements as a condition to Final Map Approval for Tract No. 8185 located at 4901 Broadway. The Subdivision Improvement Agreement will guarantee construction of public infrastructure improvements, including curb, gutter, sidewalk, directional curb ramps in compliance with the Americans with Disabilities Act, signage, striping, and privately owned trees along the sidewalk, and other required improvements prior to building permit issuance. A permit application is on file pending the approval of the plans for improvements located in the right of way (permit PX1500014).

The SIA includes the following terms:

- Requires the completion of infrastructure construction within one (1) year;
- Requires that adequate security (150% of construction cost) be posted prior to execution of the SIA as security to assure completion of the infrastructure construction;
- Requires the Subdivider to procure and maintain required minimum limits of insurance;
- Requires a one (1) year warrantee period following completion of the infrastructure construction; and

Item:	
	City Counci
O	ctober 6, 2015

Sabrina B. Landreth, City Administrator

Subject: Tract No. 8185 Subdivision Map, 4901 Broadway

Date: September 4, 2015

 Requires adequate security (25% of construction cost) to maintain the infrastructure during the warrantee period.

## **FISCAL IMPACT**

There are no direct costs associated with the construction. Staff costs for processing the Final Subdivision Map and the infrastructure permit have been covered by previously collected fees set by the Master Fee Schedule and paid by the developer. The revenue has been deposited in the Development Service Fund (2415), Engineering: Project Coordination (84432), Public Works Fee: Miscellaneous (45119), Engineering and Architectural Plan Approval (PS30).

## **PUBLIC OUTREACH/ INTEREST**

The adjoining property owners were notified of the project as part of the Tentative Subdivision Map approval process, and a recent discussion with the community regarding traffic was conducted at City offices to accommodate local traffic to the extent possible.

## COORDINATION

The Office of the City Attorney has reviewed the resolutions for form and legality, and the Controller's Bureau has reviewed this agenda report.

## **SUSTAINABLE OPPORTUNITIES**

**Economic:** The subdivision will provide opportunities for home ownership and additional related activity for the Oakland community.

**Environmental:** Land use approvals and construction permits for new buildings require that the permittee comply with City ordinances and regional Best Management Practices for reducing nuisance noise, fugitive dust, construction debris disposal, and storm drainage pollutant runoff.

**Social Equity:** The proposed development will provide housing opportunities and assist the economic revitalization of the City.

## **CEQA**

Approval of the final subdivision map is exempt from the California Environmental Quality Act (CEQA) pursuant to Public Resources Code section 21080(b)(1) (ministerial projects) and CEQA Guidelines section 15268 (ministerial projects).

Approval of the Subdivision Improvement Agreement is exempt from CEQA pursuant to CEQA

Item:	
	City Council
O	ctober 6, 2015

Page 3

Date: September 4, 2015

Page 4

Guidelines sections 15183 (projects consistent with a community plan, general plan, or zoning), 15301 (existing facilities), and 15332 (infill projects).

## **ACTION REQUESTED OF THE CITY COUNCIL**

Staff recommends that the City Council adopt the following:

Resolution Conditionally Approving A Final Map For Tract No. 8185 Located At 4901 Broadway For A Five Lot Subdivision For SRM Development LLC; And

Resolution Authorizing The City Administrator Or Designee To Enter Into A Subdivision Improvement Agreement With SRM Development LLC For Deferred Construction Of Public Infrastructure Improvements As A Condition To Final Map Approval For Tract No. 8185 Located At 4901 Broadway

For questions regarding this report, please contact Shahram Aghamir, Civil Engineer, at 510-238-3975.

Respectfully submitted,

BROOKE A. LEVIN

Director, Oakland Public Works

Reviewed by:

Michael J. Neary, P.E., Assistant Director OPW, Bureau of Engineering and Construction

Reviewed by:

Gus Amirzehni, P.E., Division Manager Engineering Design and Right of Way

Prepared by:

Shahram Aghamir, P.E.

**Public Works Engineering Services** 

Item: \_\_\_\_\_ City Council October 6, 2015 OFFICE OF THE CITY GLERN

Approved as to Form and Legality

Office of the City Attorney

# OAKLAND CHY COUNCIL

RESOLUTION NO.	C.M.S.
----------------	--------

RESOLUTION CONDITIONALLY APPROVING A FINAL MAP FOR TRACT NO. 8185 LOCATED AT 4901 BROADWAY FOR A FIVE LOT SUBDIVISION FOR SRM DEVELOPMENT LLC

**WHEREAS,** SRM Development LLC, a California limited liability company (no. 201515910070) ("Subdivider") is the subdivider of nine (9) parcels identified by the Alameda County Assessor as APNs 013-1136-010, 013-1136-021, 013-1136-022-01, 013-1136-004-02, 013-1136-005-05, 013-1136-008-04, 013-1136-009-02, 013-1136-022-01, and 013-1136-012, and by the Alameda County Clerk-Recorder as Tract No. 8185, and by the City of Oakland as 4901 Broadway; and

**WHEREAS**, the Subdivider has acquired by purchase for valuable consideration the real property comprising Tract No. 8185 through a grant deed, series no. 2015351644, recorded January 17, 2015, by the Alameda County Clerk-Recorder; and

WHEREAS, said nine (9) parcels are comprised of a portion of Block 12 of the Map entitled "Map of Plot No.13 as per Kellenberger's Map of the Ranchos of Domingo and Vicente Peralta", recorded by the Alameda County Clerk-Recorder on March 24, 1870 in Book 7 of maps, Page 10; and

**WHEREAS**, the Subdivider applied to the City of Oakland for a Tentative Tract Map (TTM 8185) to subdivide said platted land, which proposed:

• the subdivision of the site into five (5) lots for future construction of four townhouses and a five-story building consisting of 126 residential units with ground-floor commercial space and appurtenant infrastructure; and

WHEREAS, on March 18, 2015, the City Planning Commission approved the Tentative Tract Map for Tract No. 8185 and the land use entitlements (PLN14248), and affirmed staff's environmental determination that the project is exempt from CEQA pursuant to Sections 15183 (projects consistent with a community plan, general plan, or zoning), 15301 (existing facilities), and 15332 (infill projects) of the CEQA Guidelines; and

WHEREAS, the Secretary of the Planning Commission of the City of Oakland has certified that the Planning Commission approved the Tentative Map for Tract No. 8185 upon which said Final Map is based; and

WHEREAS, the City Engineer of the City of Oakland has determined that

- the Final Map for Tract No. 8185, delineated diagrammatically in *Exhibit A* attached hereto and incorporated herein, is substantially the same as the Tentative Map approved by the Planning Commission; and
- the Final Map for Tract No. 8185 complies in all manners with the provisions of California Government Code sections 66410 et seq. (Subdivision Map Act) and the City of Oakland's local subdivision ordinance (Oakland Municipal Code, Title 16 Subdivisions); and

WHEREAS, pursuant to California Business and Professions Code section 6731, the City Engineer has further determined that the Final Map is technically correct and accurately delineates the proposed metes and bounds of the property boundaries separating the proposed five (5) lots, the limits of which have been established by a field boundary survey performed by a competent Land Surveyor, who is licensed by the State of California to practice land surveying, and can be re-established from the monuments, property corners, radii, bearings, and distances shown on the Final Map for Tract No. 8185; and

WHEREAS, the Subdivider has employed a competent design professional, who is licensed by the State of California to practice civil engineering, to prepare plans and specifications for the construction of required surface and subsurface public infrastructure improvements in the public right of way; and

**WHEREAS**, the City Engineer has approved infrastructure permit no. PX1500014 and the Subdivider's plans and specifications for construction of the required public infrastructure improvements, attached hereto as *Exhibit B* and incorporated herein; and

WHEREAS, through a separate companion Resolution, staff is seeking authorization to enter into a Subdivision Improvement Agreement with the Subdivider pursuant to Government Code section 66462 and Oakland Municipal Code section 16.20.100, as a condition precedent to approval of the Final Map for Tract No. 8185, to assure the timely construction, unconditional warrantee, and prescribed maintenance of all required public infrastructure improvements; and

WHEREAS, pursuant to Government Code section 66499 et seq. and Oakland Municipal Code section 16.20.100, the Subdivider has deposited adequate security in the form of surety bonds to secure the Subdivider's performance of the required public infrastructure improvements identified in the Subdivision Improvement Agreement; and

WHEREAS, the City's approval of a final subdivision map is a ministerial action that is exempt from the requirements of CEQA pursuant to Public Resources Code section 21080(b)(1) and CEQA Guidelines section 15268; now, therefore, be it

**RESOLVED:** That the Final Map for Tract No. 8185 conforms to all the requirements in Government Code sections 66410 et seq. (Subdivision Map Act), Title 16 of the Oakland Municipal Code, and CEQA, and is hereby conditionally approved; and be it

**FURTHER RESOLVED**: That the approval of the Final Map is conditioned upon completion to the satisfaction of the City Engineer of public infrastructure improvements, as required by the Subdivision Improvement Agreement; and be it

**FURTHER RESOLVED**: That the Subdivider shall be responsible until the expiration of the warrantee period for the installation, maintenance, repair, and removal of all infrastructure improvements, including but not limited to roadway pavement, sidewalks, curbs, gutters, trees and landscaping, irrigation, electrical lighting, sanitary sewer piping, and storm water piping, but excepting from said responsibility infrastructure improvements that are otherwise regulated by California Public Utilities Commission; and be it

**FURTHER RESOLVED:** That the hereinabove conditions shall be binding upon the Subdivider and its successors or assigns, affiliated companies or corporations, parent companies or corporations, or partners; and be it

**FURTHER RESOLVED**: That failure by the Subdivider to comply in all aspects with the Subdivision Improvement Agreement shall void approval of the Final Map and shall revert the original parcels comprising Tract No. 8185 to acreage; and be it

**FURTHER RESOLVED**: That the City Engineer is hereby authorized to endorse the Final Map for Tract No. 8185; and be it

**FURTHER RESOLVED**: That the City Clerk of the City of Oakland is hereby authorized to endorse the Final Map for Tract No. 8185 upon its execution by the City Engineer; and be it

**FURTHER RESOLVED**: That the City Engineer is hereby authorized to cause the fully executed Final Map for Tract No. 8185 to be filed with the Alameda County Clerk-Recorder for recordation; and be it

**FURTHER RESOLVED**: That this Resolution shall be effective upon its adoption by sufficient affirmative votes of the elected members of Council of the City of Oakland, as provided in the Charter of the City of Oakland.

IN COUNCIL, OAKLAND, CALIFORNIA,	
PASSED BY THE FOLLOWING VOTE:	
AYES - BROOKS, CAMPBELL WASHINGTON, GALLO, GUILLEN, KALB, KAPLAN, REID AND PRESIDENT GIBSON McELHANEY	)
NOES -	
ABSENT –	
ABSTENTION –	
ATTEST:	
LaTonda Simmons City Clerk and Clerk of the of the City of Oakland, Ca	

# Exhibit A

**TRACT 8185** 

#### OWNERS' STATEMENT

THE UNDERSIGNED HEREBY STATE THAT THEY ARE THE ONLY PARTIES HAVING A RECORD TITLE INTEREST IN THE LANDS DELINEATED AND EMBRACED WITHIN THE EXTERIOR BOUNDARY LINES OF THE HEREIN EMBODIED TRACT MAP ENTITLED "TRACT 8185, DAKLAND, ALAMEDA COUNTY, CALIFORNIA" CONSISTING 0F 3 SHEETS, THIS CERTIFICATE SHEET BEING SHEET ONE (1) THEREOF; AND THAT THEY ARE THE OWNERS OF SAID LAND BY VIRTUE OF THE RECORDS OF ALAMEDA COUNTY,

CALIFORNIA; THAT THEY CONSENT TO THE PREPARATION AND FILING OF THIS

THE AREAS DESIGNATED AS "PRIVATE STORM DRAIN EASEMENT" OR "PSDE" ARE NOT DEDICATED FOR PUBLIC USE BY THE GENERAL PUBLIC BUT HEREBY RESERVED FOR THE USE OF THE HOMEOWNERS AND ASSIGNS OF LOTS 1, 2, 3 & 4 OF TRACT 8185 (AS SHOWN ON THE MAP) FOR USE FOR STORM AND SURFACE WATER DRAINAGE PURPOSES, INCLUDING ACCESS AND MAINTENANCE OF WORKS, IMPROVEMENTS AND STRUCTURES, WHETHER COVERED OR OPEN, OR THE CLEARING OF DBSTRUCTIONS OF VEGETATION. SAID EASEMENT SHALL BE MAINTAINED MUTUALLY BY THE LOT OWNERS OF LOTS 1, 2, 3 & 4 OF TRACT 8185, THEIR SUCCESSORS AND ASSIGNS.

THE CITY OF OAKLAND IS AN INTENDED THIRD PARTY BENEFICIARY OF THIS EASEMENT AGREEMENT WITH THE RIGHT TO ENFORCE THE RIGHTS AND OBLIGATIONS SET FORTH HERE, AT ITS SOLE DISCRETION, THIS EASEMENT AGREEMENT MAY NOT BE MODIFIED OR TERMINATED WITHOUT THE WRITTEN CONSENT OF THE CITY OF OAKLAND, NO BUILDING OR STRUCTURE MAY BE PLACED ON SAID EASEMENT WITHOUT THE CONSENT OF THE CITY OF OAKLAND.

#### OWNER:

SRM DEVELOPMENT, LLC

#### OWNER'S ACKNOWLEDGMENT

A NOTARY PUBLIC OR OTHER OFFICER COMPLETING THIS CERTIFICATION VERIFIES ONLY THE IDENTITY OF THE INDIVIDUAL WHO SIGNED THE DOCUMENT TO WHICH THIS CERTIFICATE IS ATTACHED AND NOT THE TRUTHFULNESS, ACCURACY, OR VALIDITY OF THAT DOCUMENT.

STATE OF CAL	LIFORNIA		)
ON	DATE	, BEFORE ME,	HERE INSERT NAME AND TITLE OF THE OFFICER
PERSONALLY	APPEARED	NAME(S) OF	F SIGNER(S)

WHO PROVED TO ME ON THE BASIS OF SATISFACTORY EVIDENCE TO BE THE PERSON(S) WHOSE NAME(S) ISJARE SUBSCRIBED TO THE WITHIN INSTRUMENT AND ACKNOWLEGGED TO ME THAT HE/SHE/THEY EXECUTED THE SAME IN HIS/HER/THEIR AUTHORIZED CAPACITY(IES) AND THAT BY HIS/HER/THEIR SIGNATURE(S) ON THE INSTRUMENT THE PERSON(S). OR THE ENTITY UPON BEHALF OF WHICH THE PERSON(S) ACTED, EXECUTED THE INSTRUMENT.

I CERTIFY UNDER PENALTY OF PERJURY UNDER THE LAWS OF THE STATE OF CALIFORNIA THAT THE FOREGOING PARAGRAPH IS TRUE AND CORRECT.

WITNESS MY HAND

SIGNATURE:
PRINT NAME:
MY COMMISSION NUMBER:
MY COMMISSION EXPIRES:
PRINCIPAL COUNTY OF BUSINESS:

### **TRACT 8185**

BEING A PORTION OF BLOCK 12 AS SHOWN ON THE MAP ENTITLED "MAP OF PLOT No. 13, AS PER KELLERSBERGER'S MAP OF THE RANCHO OF V. AND D. PERALTA" FILED MARCH 24,1870 IN BOOK 7 OF MAPS, PAGE 10, ALAMEDA COUNTY RECORDS (ALSO BEING A MERGER OF ALL THE PARCELS SHOWN WITHIN THE PERMITTER OF THE PROPERTY.

OAKLAND, ALAMEDA COUNTY, CALIFORNIA AUGUST 2015





#### SURVEYOR'S STATEMENT

THIS TRACT MAP WAS PREPARED BY ME OR UNDER MY DIRECTION AND IS BASED UPON FIELD SURVEY IN CONFORMANCE WITH THE REQUIREMENTS OF THE SUBDIVISION MAP ACT AND LOCAL ORDINANCE AT THE REQUEST OF SRM DEVELOPMENT, LLC IN JANUARY, 2013. I HEREBY STATE THAT THIS TRACT MAP SUBSTANTALLY CONFORMS TO THE APPROVED OR CONDITIONALLY APPROVED TENTATIVE TRACT MAP, IF ANY. I HEREBY STATE THAT THE MONUMENTS ARE OF THE CHARACTER AND OCCUPY POSITIONS INDICATED, AND THAT THE MONUMENTS ARE SUFFICIENT TO ENABLE THE SURVEY TO BE RETRACED.

DATED:		SSO LAND SUN	1/3
		1 3 6 0 44	12
ERIC (RICK) A. HUMANN,	P.L.S. 5452	No. 5457	[*] [2]

#### BENEFICIARY'S' STATEMENT

THE UNDERSIGNED,	AS BENEFICIARY BY VIRTUE O
DEED OF TRUST RECORDED	
ALAMEDA COUNTY, CALIFORNIA, DOES HERE	BY CONSENT TO THE PREPARATIO
AND RECORDATION OF THE HEREIN EMBODIS	ED MAP OF TRACT 8185.
IN WITNESS THEREOF, THE UNDERSIGNED,	
HAVE/HAS EXECUTED THIS STATEMENT THIS	DAY OF, 2015.
BY:	BY:
	NAME:
TITLE:	TITLE:

#### BENEFICIARY'S ACKNOWLEDGMENT

ATTACHED, AND NOT THE TRUTHFULNESS, ACCURACY, OR VALIDITY OF THAT DOCUMENT				
STATE OF CALIFORNIA COUNTY OF		)		
ON	BEFORE ME.			
DATE		HERE INSERT NAME AND TITLE OF THE OFFICER		
PERSONALLY APPEARED _				
_	NAME(S) O	F SIGNER(S)		

A NOTARY PUBLIC OR OTHER OFFICER COMPLETING THIS CERTIFICATION VERIFIES ONLY THE

WHO PROVED TO ME ON THE BASIS OF SATISFACTORY EVIDENCE TO BE THE PERSON(S) WHOSE NAME(S) ISIARE SUBSCRIBED TO THE WITHIN INSTRUMENT AND ACKNOWLEDGED TO ME THAT HEISIAFE/THEY EXECUTED THE SAME IN HISIAFE/THEIR AUTHORIZED CAPACITY(IES) AND THAT BY HISIAFE/THEIR SIGNATURE(S) ON THE INSTRUMENT THE PERSON(S), OR THE ENTITY UPON BEHALF OF WHICH THE PERSON(S) ACTED, EXECUTED THE INSTRUMENT.

WITNESS MY HAND.

SIGNATURE:
PRINT NAME:
MY COMMISSION NUMBER:
MY COMMISSION EXPIRES:
PRINCIPAL COUNTY OF BUSINESS:

#### RECORDER'S STATEMENT

THIS MAP IS BEING FILED AT THE REQU	EST OF	COMMONWEALTH	LAND
TITLE COMPANY			

FILED AT	M. ON T	HE	DAY OF	2015
IN BOOK		OF MAPS AT PA	AGE	. IN TH
OFFICE OF	THE COUNT	Y RECORDER	OF THE CO	JNTY OF ALAMEDA
STATE OF C	ALIFORNIA.			

STEVE MANNING
COUNTY RECORDER, ALAMEDA COUNTY
STATE OF CALIFORNIA

BY:	
	DEPUTY COUNTY RECORDER

HC # 13001

#### **TRACT 8185**

BEING A PORTION OF BLOCK 12 AS SHOWN ON THE MAP ENTITLED "MAP OF PLOT No. 13, AS PER KELLERSBERGER'S MAP OF THE RANCHO OF V. AND D. PERALTA" FILED MARCH 24,1870 IN BOOK 7 OF MAPS, PAGE 10, ALAMEDA COUNTY RECORDS (ALSO BEING A MERGER OF ALL THE PARCELS SHOWN WITHIN THE PERIMETER OF THE PROPERTY)

OAKLAND, ALAMEDA COUNTY, CALIFORNIA AUGUST 2015



I, GILBERT E. HAYES, CITY SURVEYOR, HAVING BEEN AUTHORIZED TO PERFORM THE
FUNCTIONS OF THE CITY SURVEYOR OF THE CITY OF OAKLAND, COUNTY OF ALAMEDA,
STATE OF CALIFORNIA.
DO HEREBY CERTIFY THAT I HAVE EXAMINED THE HEREIN EMBODIED MAP ENTITLED

CITY SURVEYOR'S STATEMENT

"TRACT 8185", AND AM SATISFIED THAT SAID MAP IS TECHNICALLY CORRECT. IN WITNESS WHEREOF, I HAVE HEREUNTO SET MY HAND THIS \_

GILBERT E. HAYES CITY SURVEYOR, CITY OF OAKLAND ALAMEDA COUNTY. STATE OF CALIFORNIA P.L.S. NO. 4700

OF \_\_\_\_\_ 2015.

LICENSE EXPIRES: 09/30/15

#### CITY ENGINEER'S STATEMENT

I, MICHAEL J. NEARY, CITY ENGINEER, HAVING BEEN AUTHORIZED TO PERFORM THE FUNCTIONS OF THE CITY ENGINEER OF THE CITY OF OAKLAND, DO HERBY CERTIFY THAT I HAVE EXAMINED THE HERBIN EMBODIED SUBDIVISION MAP ENTITLED "TRACT 8185, OAKLAND, ALAMEDA COUNTY, CALIFORNIA", THAT THE SUBDIVISION AS SHOWN UPON SAID TRACT MAP IS IN SUBSTANTIALLY THE SAME AS THAT APPEARING ON THE TENTATIVE TRACT MAP AND ANY APPROVED ALTERATION THEREOF; THAT SAID TRACT MAP COMPLIES WITH ALL PROVISIONS OF THE SUBDIVISION MAP ACT OF THE GOVERNMENT CODE AND THE LOCAL ORDINANCES APPLICABLE AT THE TIME OF APPROVAL OF THE TENTATIVE TRACT MAP.

IN WITNESS WHEREOF, I HAVE HEREUNTO SET MY HAND THIS DAY

MICHAEL J. NEARY CITY ENGINEER, CITY OF OAKLAND ALAMEDA COUNTY, STATE OF CALIFORNIA R.C.E. NO. 38547 EXPIRATION DATE: MARCH 31, 2017

#### CLERK OF THE BOARD OF SUPERVISORS CERTIFICATE

I, ANIKA CAMPBELL-BELTON, CLERK OF THE BOARD OF SUPERVISORS OF THE COUNTY OF ALAMEDA, STATE OF CALIFORNIA, DO HEREBY STATE THAT CERTIFICATES HAVE BEEN FILED AND DEPOSITS HAVE BEEN MADE IN CONFORMANCE WITH THE REQUIREMENTS OF SECTION 66492 AND 66493 OF THE GOVERNMENT CODE OF THE STATE OF CALIFORNIA.

DATED

ANIKA CAMPBELL-BELTON CLERK OF THE BOARD OF SUPERVISORS COUNTY OF ALAMEDA. STATE OF CALIFORNIA

DEPUTY CLERK

#### CITY PLANNING COMMISSION'S STATEMENT

I, ROBERT MERKAMP, DO HEREBY STATE THAT THE PLANNING COMMISSION OF 

DATE:

BOBERT MERKAMP SECRETARY OF THE PLANNING COMMISSION CITY OF OAKLAND ALAMEDA COUNTY STATE OF CALIFORNIA

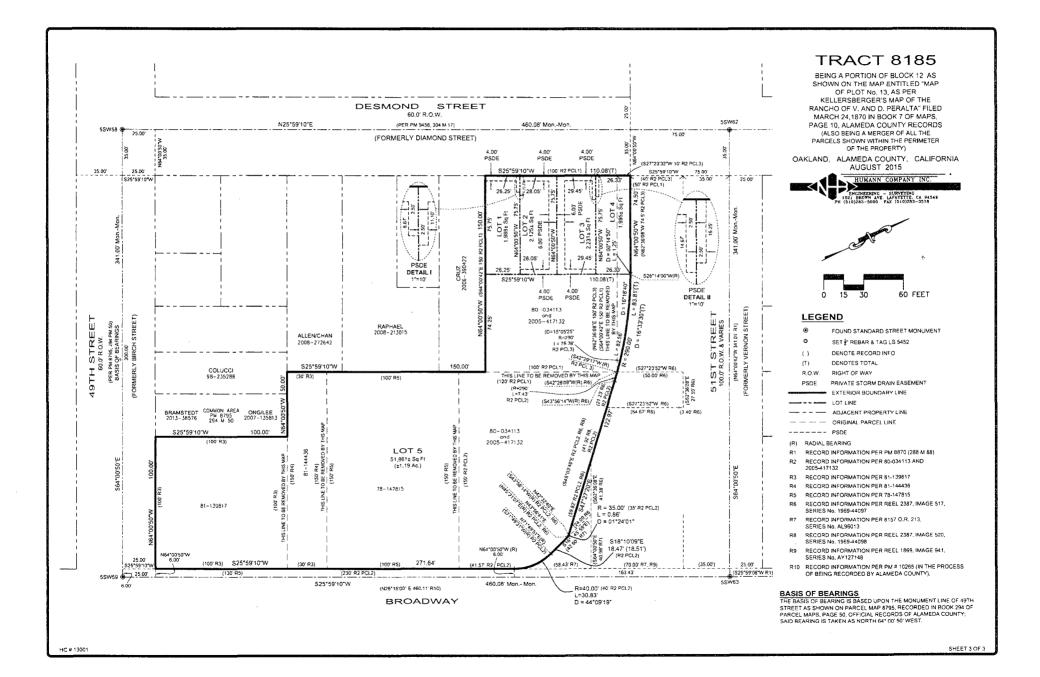
#### CITY CLERK'S STATEMENT

I, LATONDA SIMMONS, CITY CLERK AND CLERK OF THE COUNCIL OF THE CITY OF OAKLAND, COUNTY OF ALAMEDA, STATE OF CALIFORNIA, DO HEREBY STATE THAT THE HEREIN EMBODIED TRACT MAP, ENTITLED "TRACT 8185", CONSISTING OF THREE (3) SHEETS, THIS STATEMENT BEING ON SHEET TWO (2) THEREOF, WAS PRESENTED TO THE CITY COUNCIL, AS PROVIDED BY LAW, AT A REGULAR MEETING THEREOF HELD ON THE \_\_\_\_\_ DAY OF \_\_\_\_\_ AND THAT SAID COUNCIL DID THEREUPON BY RESOLUTION NO. PASSED AND ADOPTED AT SAID MEETING, APPROVE SAID MAP.

LEURTHER CERTIEV THAT ALL AGREEMENTS AND SURETY AS REQUIRED BY LAW TO ACCOMPANY THE WITHIN FINAL MAP HAVE BEEN APPROVED BY THE COUNCIL OF THE CITY OF OAKLAND AND ARE ON FILE IN MY OFFICE.

IN WITNESS WHEREOF, I HAVE HEREUNTO SET MY HAND THIS \_\_\_\_\_

LATONDA SIMMONS CITY GLERK AND GLERK OF THE COUNCIL OF THE CITY OF OAKLAND, ALAMEDA COUNTY, STATE OF CALIFORNIA



## **Exhibit B**

**TEMESCAL APARTMENTS** 

Tract 8185

4901 Broadway

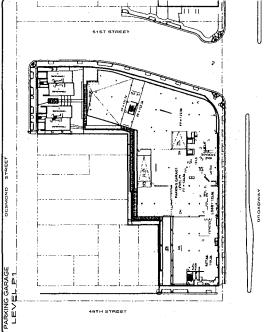
Oakland, California

permit submittal



brick.

TRACT 8185 4901 BROADWAY



THE CONTRACTOR IS RESPONSIBLE FOR THE LOCATION OF ALL WIDERGROUND UTILITIES E CONTRACTOR SHALL NOTIFY UNDERGROUND SERVICE ALER? (MO) 271-2809. 48 HOURS ONLY EXCANATION THE U.S.A. AUTHORIZATION NUMBER SHALL RE REPFAT THE RETE.

3. ALL WORK SHALL BE DONE IN CONFORMANCE WITH THE CITY OF OAKLAND STA SPECIFICATIONS AND ITS MODEFICATIONS.

GRADING NOTES: 1. ALI GRADES 4 CONTOURS ARE BASED ON CITY OF DAYLAND DATUM.

1. ALL WORK SHALL BE DONE IN CONFORMANCE WITH THE SOILS REPORT

If a counter level to core in page cooperation in an enginess, swhere its processing the contraction beautiful to the contraction beautiful to the contraction beautiful to the contraction of a scull transfer with the contraction of a scull transfer with the contraction of the co

B. THE CONTRACTOR SHALL ASCERTAIN THE LOCATION OF ANY AND ALL UTILITIES (BOT MULC AND PROVISE) AND PROVISED SHAD UTILITIES DIMBURE CONSTRUCTION. ALL CONFLICTS SALL (BE REPOLED TO THE ATTENTION OF THE ENGINETRY. 7 ALL GRADES SHOWN ARE FOR FINISHED SERVICES, CONTRACTOR SHALL CONSIDER SUFFACE FINISHES IN DETERMING POUCH GRADES.

	DROADWAY	-	
PARKING GARAGE	DESMOND STREET	GARAGE DESMOND STREET	
			6

5. SUBDRAINS MAY BE REQUIRED, REFER TO PUANS BY

SEE SHEET CO2 FOR ADDITIONAL NOTES

EARTH QUANTITIES

EARTH QUANTITIES TO BE VIRBEED BY CONTRACTOR

CUT 18,000c CU 1703.

FIL 00,000c CU 1703.

BASIS OF BEARINGS THE WASS OF BEARINGS MARED IMPONIMENTURED FOR STREET AS SOME WASCELL WAS PARK AS OFFICIAL TO SOME WASCELL WAS PARK AS OFFICIAL RECORDS OF MARCEL WAS PARK AS OFFICIAL RECORDS OF MARCEL WAS PARKED AS OFFI

SITE\_STATISTICS: GROCG BITE AREA \* 1403,173 SF (4.38) ACREST EXISTING MAYERACUS SURFACE AREA \* 1404 NO ST TOTAL AMERICAN STREAM WITHIN DIANA

1. (2025)
TOTAL AMERICAN STREAM STRE



TEMESCAL APARTMENTS

, , ,

To Construction and Low You Facility of the American Hospital or Construction of the American Hospital or Construction of the American Hospital or Construction of the American Hospital or Machiner Hospital or Machiner Hospital or Hosp

A. EXISTING UTLITIES SHOWN HEREON ANT FOR INCORNATION PARPOSES ORLY AND MAN WAS PRESENTED. ILE EXISTING UTLITIES PRESENT. CONTRACTION IS RESPONSIBLE FOR CALLING U.S.A. AND LOCKTING ALL EXISTING UTLITIES. CONTRACTION SHALL VERIEY EXAC LOCATION OF ALL EXISTING UTLITIES.

). NO WORK ON NEIGHBORING PROPERTY WITHOUT A PRIOR NEIGHBORS PERMASSIO


7. BOWDARY CLOSURE CALCULATIONS HAVE BEEN PREPARED SEPARATELY, AND WERE OVEN TO THE DWINER OR ARCHITECT TO SUBMIT WITH THE PERMIT APPLICATION.

I WORK PAIN (BY MEN REALED (BY MEN PER PENDEN BY MEN BY ME

MHMUM COVER OVER PRE IS 3 FEET IN EASEMENTS AND 3 FEET IN STREETS OTHERWISE CONCRETE BEDOMG OR CLASS II OXICTLE FROM PIPE IS REGURINED.

Ħ	SHEET INDEX
5	TITLE AND LEGEND
202	GENERAL & DEMOLITION NOTES
000	GRADING & DRAMAGE PLAN GARAGE LEVEL P1
8	GRADING & DRAINAGE PLANTEVELLS
90	PROFIES
206	PUBLIC SIDEWALK ORADING AT ENTRY POINTS
62	PUBLIC SIDEWALK GRACHIG AT ENTRY POINTS
800	אייון אידוותט
8	SITE, SIGNAGE AND STRIPING PLAN
010	SECTIONS, DETAILS, AND CORONADOV 5191 STREET CROSSWALK
_	STANDARD DETAILS
212	STANDARD DETAILS

	DESCRIPTION	PRODRESTY LINE	CUMB GUTTER	SANITARY SEWER & MANHOLE	STORM DRAW & MANHOLF	STORGE DRAIN CATCH BASH	FIRE HYDIGANT	STREET LIGHT	WATER MAN	WATER VALVE	RASUNF	305	CHISH CRADE SLIVATION UNLESS NOTED OTHERWISE	PRACTIC TICSAN ROX	RECORDERON
n	EXISTING PROPOSED DESCRIPTION			إ	s d	0	×	C	-	8		ŀ	ĵę,		
LEGEND	EXISTING														



O 730 SS NAN CD K(?)
- RG 01 SS counte budowited
new one team

Ly L L

temescal apartments tract 8185

GENERAL & DEMOLITION NOTES permit submittal

THE CONTRACTOR SHALL FINGUE THAT A WATER VEHICLE FOR DIST CONTROL OKEATIONED MET FEMILY ANALABLE AT ALL THES DUTING CONSTRUCTION AT THE CITY ENGHEERS DIRECTION. ENCROACHMENT PERMIT IS REGURBED FOR ALL WORK WITHIN ANY PUBLIC STREET ROUT OF WAY

GENERAL NOTES:

APPROVAL OF THESE PLANS DOES NOT RELENGTHE DEVELOPED OF THE PRESPONSIBILITY FOR THE CORRECTION OF METHAGES EPIGODS OR DIMESSONS. ANY DEVIATION FROM APPROVED PLAN REDURES APPRIONAL FROM THE CITY OF CANDANG ANY CHANNES OCCURRING IN THE FIOLD

GOADING PLAN SHOUL BE REVIEWED BY ROUG ENGINIER FOR CHUCKING PARAMETEES PRIOR FO ANY WORK BEING PROPOMAGE.

A consert group and access commercial an instance of the consert of the conservation of the consert of the conservation of the consert of the

COMMISSION OF COMMISSION. CONTRIBUTED TO COMMISSION OF COM

PITAMITS SHALL BE ONT AMED WHENEN THE WORK COMPS LANGER THE AMEDICINON OF ANY OF THE NUMBLIC AGENCY. ACTOR WORK IN SO ONT AMED THE AGENCY WAST REWOTHERD PROOF TO WORK SHALL DOWN. AS EQUATED IN THE INSTALL.

word dall incidentation. Account trudorany adrieds. Poices placemendous words and account trudorany additions to the second data account for some control and present words and common control control control control control control control control trudorany. The control trudorany data in an expectation trudorany standards. Since operate who recognises shall be warranted at all their control.

TRATIC CONTRO, SHALL BF RROMEGO IN ACCORDANCE WITH CULTURARY CHINAL OF TRATIFY COLORISATION COLORISATION CONTROL ALL MET TO PORTE A LICENSE OF TRATIFY CONTROL ALL MET TO PORTE A LICENSE OF TRATIFY CONTROL ALL MET TO WARRE TO CONTROL & IN ACCOUNTED TO THE COLORISATION CONTROL AND ALL OF ACTUR MORE ACTURINES STREET, AND ACCOUNTED AT ACCOUNTED AT STREET, AND ACCOUNTED AT ACC

popular na compregnence was uniquestic transcription consistent of the properties of compression of the properties of th

The Control of the Co

HE CONTROLLED SHALL BE REPORTED FOR THE CHILD SUFFY AND SUFFY OF DISTRICT OF DISTRICT MEANS. WHEN AS THE LIGHT SEED LONG CONTROLLED THE CONTROLLED SHALL PROJECT ACCOUNT BARRACKET THAT IS CONTROLLED SHORMS, BRACKET AND GUTS IN ACCORDINGS WITH ALL MATERIAL SUFFY SHESS AND LOSA, SUFFY OCCUMENTS. CONTRACTOR WILL BE SOURLY AND COUNT FILV RESTONABLE FEDW WORKING CONTRINS ON THE YOAR STEE INSTITUTIONS SAFETY OF LEBSONAL AND REMOVERS TO DELINES STEED TO WORKING THE WORKING THE WORKING THE THIS SEE STEED TO WORKING WORKING THOUSE THIS SEE STEED TO WORKING WORKING THOUSE THIS SEE STEED.

CONTRACTOR IS TO VERRY WORK WITH PRILO AND SHALL SATISTY HELIFIED, ANTO THE ACCIDENCY SHAPE THE WORK RET 19 CONTRACT HIERES PLANED THE WORK WITH THE THE CONTRACT SHAPE THE THE CONTRACTOR SHAPE THE CONTRACTION. SHOULD IT APPEAR THAT THE WORK TO BE DONE. DRAWN MATTER RELATIVE THERETO. IS NOT SULFICIONITY TO TEACHED ON TOWARD ON THESE TANKS, THE CONTRICTION OF MAKES CONTROL TOXI. MAKANGINE HAMMIN COBENIVE ME. AT 1823 133-3000 FOR THATHER DEPARTMENT AS WE'RE ALL NEW AND UPGRADED UTLIFES AND UTLITY SERVICES MICHORAGE BUT NOT LUMTED TO, ELECTRIC TREPRINDE, CARLE TELEMENT CARLE BE PROCEDED THE PROCEDURED TO COMPANIONATE ASSURED SERVICES AND COMPANIONATE OF CARLAND CAMPIENT, COST. UPGRESSIONATE WITHOUT OF CARLAND CAMPIENT, COST. THE CONTRACTOR IS RESPONSIBLE FOR THE LOCATION OF ALL DISSTING UTLITIES. THE COMMUNITION SHALL NOTIFY UNDERGOODING STRIKES, A RESPONSIBLE NOTIFY UNDERGOODING NAMED SHALL RE REST AT THE LOCATE UTLITIES AND REPORT OF THE LOCATE UTLITIES AND REPORT SPEN RESPONSIBLE COUNTE UTLITIES AND REPORT SPEN RESPONSIBLE OF UNDERSTITUTION.

The Author 1957 of september 2011 The September 2011 September 201 ELYMED'S AND COLTON'S BY ALL DISPARATURES WHEN CHRIS THE UNE OF CHRITICITION JOHNER SHE WEST PIT OF CONTINUED FROM ON THE SHE OF ANY CHRISTOPA MENTENDE SAUL BEST THE CONTINUED SHALL SECOND THE SIZE THE MACCHING OF THE STATE TEMPOR DIMENS THE CONTINUED WAS DAVILL SECOND THE SIZE THE MACCHING THE STATE OF SHOWN OF THE SHAWMEST.

THE CONTRACTOR SHALL ASCIETAN THE LOCATION OF ANY AND ALL UTLIFES BOTH HABLE AND BOAKET MAD BODIEGT BAN UTLIFES BY BURBLE ON CHARTESTS BHALL BE BEOUGHT OF MATTERS BY BURBLE BOUGHT OF MATTERS BY BURBLE BEOUGHT OF MATTERS BY BURBLE BEOUGHT OF MATTERS BY BURBLE BOUGHT OF MATTERS BY BURBLE BEOUGHT OF MATTERS BY BURBLE B

THE COMTRACTOR IS RESPONSIBLE FOR COCKREMATING ALL NECESSARY UTLITY CONNECTIONS DISCONSIGNION AND RELOCATION WITH THE APPROPRIATE UTLITY COMPARES. THE CONTRACTOR SHALL BE RESPONSIBLE COORDINATING MSPECTION PERFORMED BY OTHER GOVERNMENTAL ACRINGES. AS PRESCRINGO IN THEIR PERMITS AND APPROVALS.

HAND TURNER INCORCIONG WILL BE REGURDED FOR EXCANATION WORK IN WHICH ENISTING LITTLESS. ARE WITHIN 24" OR LESS VERTICALLY OR HODGORFALLY OF THE TRENCH LINE. PROVOK CLEANOUTS FOR SAMEARY STAFE, STORM DRAIM AND PERFORANTS SURDRAINS TO AMERICAN THE SYSTEMS PER BUILDING CODE REQUIREMENTS.

ALI WATER UNES SHALL HAVE A MINUUM COVER AS DICTATIO BY EAST RAY MANGORI, UTLITY DETRICT (ERMO) STANDADS.

WATER SYSTEM SHALL BE CONSTRUCTED IN STRICT ACCORDANCE WITH THE STANDARD SECTION AND SAME DAMWINGS OF BASE BAY MADERAL UTILATY OSTRICT (BRADE). ALL DOMESTIC WATER UTILS THE RETERF SHALL COMMEY WITH UPCAND UTIL. HIMM BELLYM LEIDHOL ESOLIO TRANS STAVLININ HÄMÄR YTAKTINAS. TJØESON RETURNARA

THE CONTRACTOR AS RESPONSIBLE FOR BATCHING EXCHING STREETS. SURROUNDING LANGEGONS AND OTHER HAMOGRAPHYS WITH A SURCETH TRANSITION IN PAYING CARRIS, CLITTES, SEPRIMAC CARRISTOR CET, AND TO AND LAW ARRIST OF ANY MIGHT DAWGEST DAWGES IN CHARGES OR CROSS SLITTE. LOW SPOTES, GH HAMBOATS CHOOTEDAY.

PRODUK AND SCOMENT CONTROL PLANS REQUIRED FOR WORK CURNIC ROUT SLACKFOR (CLOBES IN TRACEION AND SCOMENT CONTROL MADURATE TO STORM WATER FORTUMEN PRODUKES TO STORM WATER FORTUMEN PROGRESS RECOLUTION SECURIFIED TO STORM WATER FORTUMEN PREPORTED RECOLUTION SECURIFIED TO STORM WATER FORTUMEN PREPORTED RECOLUTIONS SAFETY THAN STORM WATER TO STORM WATER FORTUMEN PREPORTED RECOLUTIONS SAFETY THAN STORM WATER FORTUMEN PREPORTED RECOLUTIONS SAFETY THAN STORM SAFETY THAN STORM SAFETY THAN SA

all backeling of thenches and dycavations besilthig from "hendred free hoot" are; shall be done fire the geotechnicae droneers decollendations. ALL GRADES DEDWA MAR FOR ANNIHED SUBFACES, CONTRACTOR SHALL CONSIDER YORKING. PRINCES IN OUT EXAMINING ROUGH GRADES.

RETAINNE WALLS SUALL US A MUNICULM OF E ABONS BITTARKO TO MICHAELE GLAGES, CONTRACTOR SUALL ALSO ALLUST TOR AND BOTTOM OF WALL ELEVATIONS TO ACCOMMODATE FOOTHICS AND BUADNIS CHISTRICALNESS.

BOTTOM OF RETAINING WALL ELEVATIONS SHOWN ON PLANS ARE FINSH CRUCE. TOP OF FOOI SLEVATION TO BE DETERMINED BY OTHERS.

ALL WALLS THAT EXCEED TEET IN VERTICAL HÜGLICH WILL MEGURE A. BUILDING PERMET, 1958. APPROVAL 19 GOURED PRIOR TO THE INSUMACE OF THE GRADING PODMET. 4), ALL RETAWNO WALLS SHALL BE DESIGNED AND INSPECTED BY OTHERS

PRIOR TO THE ISSUANCE OF A CERTIFICATE OF OCCUPANCY FOR ANY PROPOSED MINIOR HUMBER. WAS ALL LAMING TO DEPRICE SAFETISES AS REFULLED OF CONTROLLONG THE ASSOCIATION WHO ROCKET SALL BRICKARED FOR THE MANAGED TO THE SATURATION OF THE CITY BROWNER.

1), AL CONCRET CURB GUTTER SIGNALK AND WALKHAW REJOYNE, HUST STIEND TO WEARS CONTROL ON SAFES

ROPMARS SHALL BE BETACETED TAMCLITTING ACHOS CCORT MONS, THEN ESMONNS AN INTELLACION TO SHIPTER WORTH TO HES SOMMALD TOKEN A ACCORDING TAKE AND MATCHING DOMEST FOLDOTING A TO WE CONTESS. THE SOMMEST ARE TO BE SOMESD Y WTO THE EDISTINATION OF SEMANNING SISTEMALK AND EPOPETED IN PLACE.

43. ALL UNDERGROUND FACILITIES SYMLE BE INSTALLED PRIOR TO THE CONSTRUCTION OF CURSS AND THAN PREPAGATION OF SURPLANCE.

al, work adjacen to dasting envendy section shall but up to pul disciplos amene fall escence. Pantared section Tables escenced by sections and encountered compare reduciva or additional pantared un Tables escence.

DOMESTICAL CONTRACTOR CONTRACTOR SHALL IMPLIFIER CONTROCT CONTROCT WANGER ON ST MAND HALL ROUNTEE, THE CONTRACTOR SHALL IR RESPONSING IT OR ANY DAMAGE ON OR THE THE CENTER SHALL SHALL OF THE LAKE OF DATE OF THE CONTROL. 49 CONTRACTOR SUBLIT MEMPINE THE EFFECTMENESS OF MODE ATTENUATION MEMORIPIES IN TAKEN MODE MEMOUREMENTS TO THE EXTENT THERE ARE PERDISTENT AND OM-COMPLANTS. 4). CONFRACTOR SHALL INSURE POSITIVE DIRANAGE TO ENSTING ORANAGE FACILITIES FROM PANIMENT SECTIONS, OVERLAY PAVILADERT SECTIONS AND PATCH DOPHESSIONS

TATANAK MILI JAGACIS SAAL BE LOCATED AS IM FROM ADMOETING CETTODA AS POSSOR. MAN DRAIL BE ALTITLES AND EACH DOSO MAINT TRANSPORT PROPAGATE NEGATION MANDES OF FRAST MACHINES TO PART STEET FLABILL.

ALL CONTRICTION FORENETS THALL BE AMOUNDED AND OVERATOR ACCOUNDED TO WALK SAMES WAS AND PROCESSORY OF THE WAS A THROUGH TO WARRED AND TO THROUGH THE CASE OF THE WAS AND THROUGH THROU

OUIDMENT AND TRUCKS UBED FOR INPOLECT CONSTRUCTION DALL UTBLIZE BEST MALABLE HOUSE IONTROL TECHNOLING IS G. IMPROVIDED BUILT LESS FOR IMPOLINGED RECEISEN LESS OF YIMMS TILENDES TOTTIS FRAIDE RECORDINGS, AND ACCOUSTICALLY ATTRIALITING SHIELD OR SHIPLOUS.

COMPACTION FESTS SMILL BE PERFORMED ON ALL TRENCHES AND STREET WORK WITHIN THE PARFORMACTION TO VERIEW THAT COMPACTION CONTOUNS TO CITY STANDARDS. AALO FRACATD ONTO STREETS OR ADJACENT PROTECTIES SAALL RE REJUGNED IMMERIATLY STREETS SHALL BE DWENT AS DIRECTED BY THE CITY NEWFOTTOR.

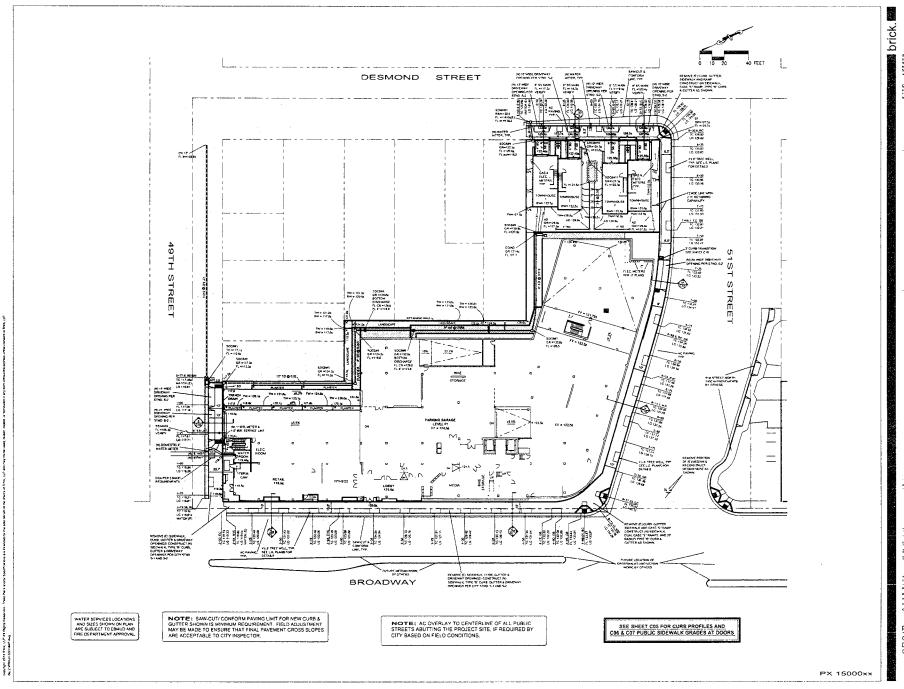
OCOTECHNELA EXPERATION RECORDS OF THE SMT START THAT YABARST DESCRIBE GROUNWART FROM THE PRICE AN EMPERATOR OF A PARKALL AT SHOWN OF SMALL THE FROM THE GROUNWART THE CONTRACTOR SHALL MAY REPORT ALL INCIDENCE PROBLEMS OF SMALL SMALL AND SMALL SM

of there are any editing water wells on this property the development of the development of the development of the second objects of the second of the secon THE CONTRACTOR SHALL NOT DISTLAGE OR DESTROY ANY PERIMAMENT SLARGY TOWNS WITHOUT CONSENT OF THE CONTRACTOR SHALL S

AL EXETTING FOR GRAPHE INFORMATION SHOWN HERETN ARE DASED ON THE FOR SCRUNNES SUIT DATED JANUARY, 2013. PREPAGED BY ERIC (RICK) A. HUMANN P.L.S 545; HUMANN COMPANY, INC DHE PNOMERA ASSUMES NO RESPONSIBILITY FOR FRUIL GRADES OF CONCART UNITESS CHICKED PROFIT OF SOURING.

Company (Alexandrian American Company (Alexandrian American Americ

PX 15000xx

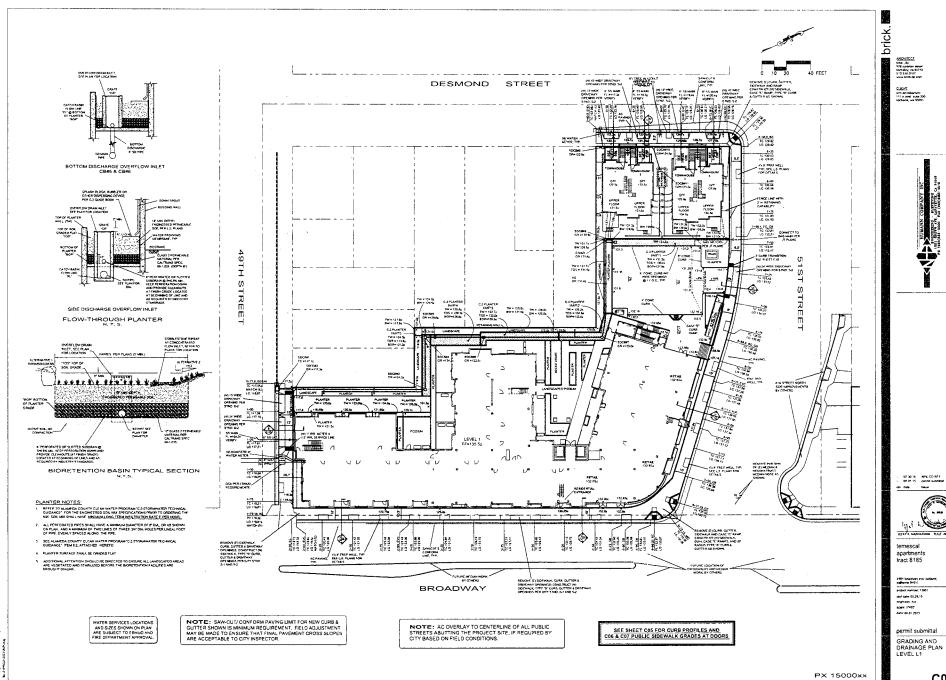




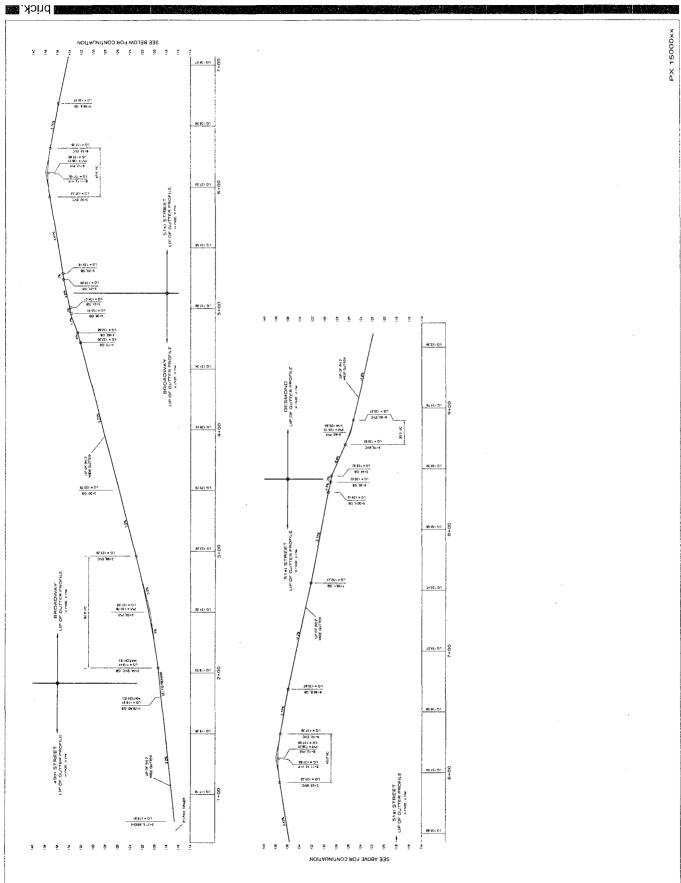
temescal apartments tract 8185

ping data (\$1,28 11 engineer 1,17 ecolor 1900 Calir (\$1,81 2015

permit submittal GRADING AND DRAINAGE PLAN GARAGE LEVEL P1

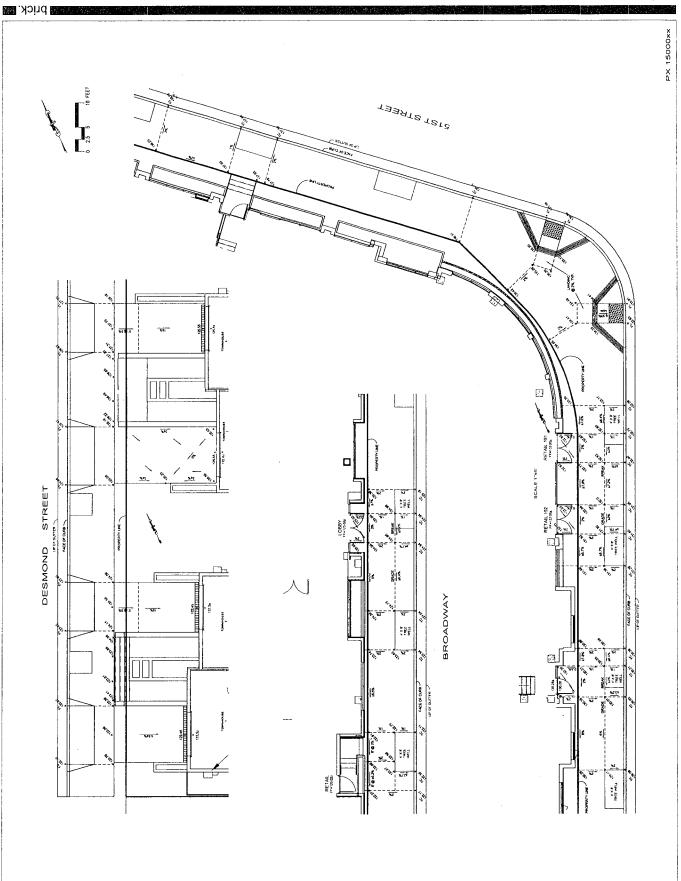


C04



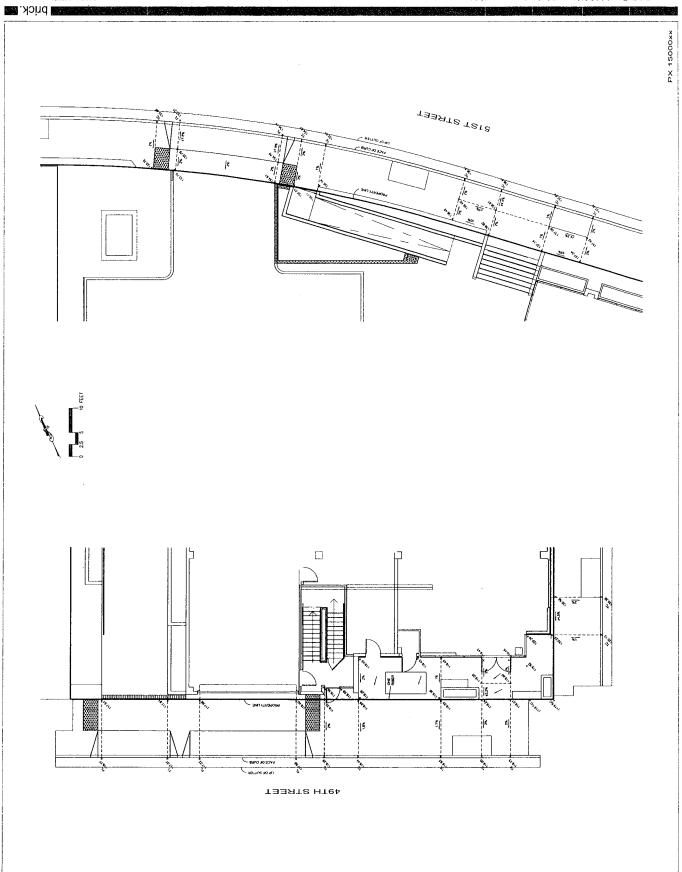
ASCALLECT
TOTAL CONTROL OF THE STATE OF THE



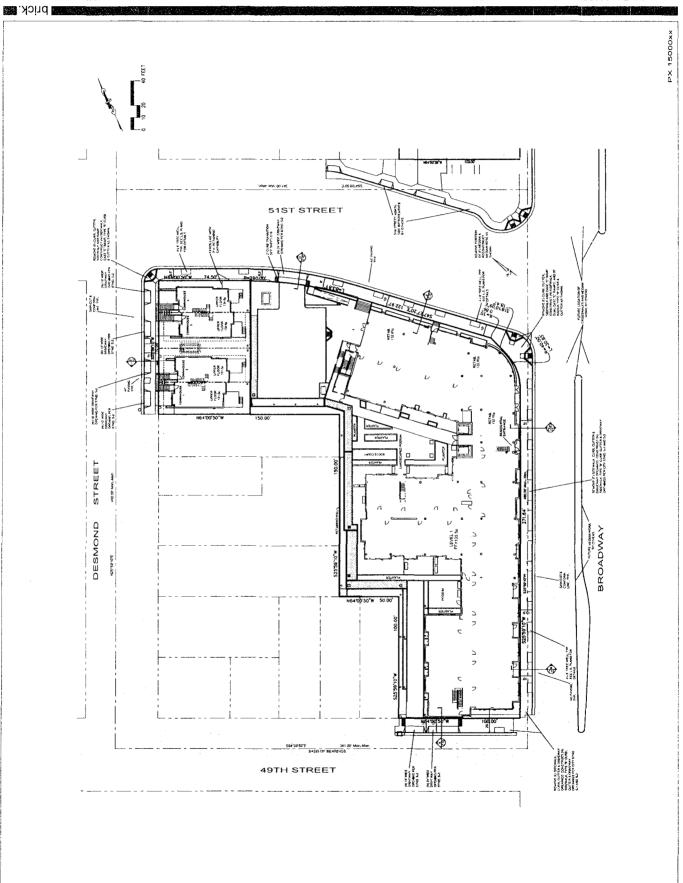





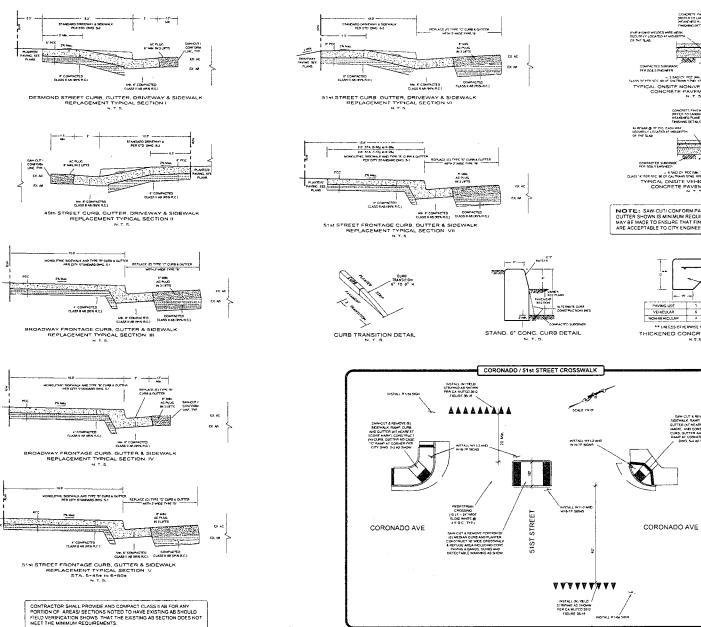




brick. PX 15000xx 51ST STREET ;) 100 MAN PATER TO STANK 7. 3. MAN STREET DESMOND BROADWAY Section of the sectio 49TH STREET







PX 15000xx

C10

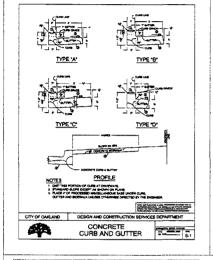
07,30.14 66% CD NET 06,01.15 permit submitte


temescal

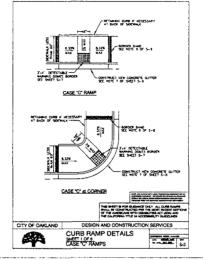
apartments tract 8185

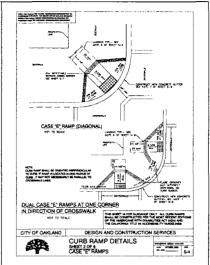
pirm state: 05.28.15

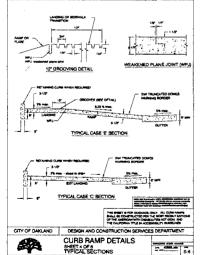
SECTIONS, DETAILS AND CORONADO/51st STREET CROSSWALK

















- D7.05 I6 AAY, CD SET - D9.01 IS permit submitted new state. hasse



temescal apartments tract 8185

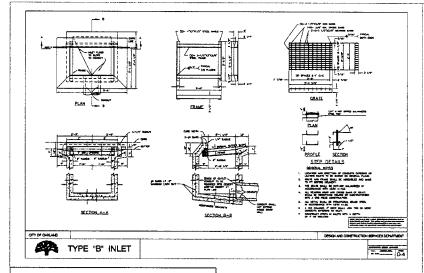
groject number; 13001 gerage: 05,38 r5 ongleser it,n ectis, as noted dete: 06.01,2015

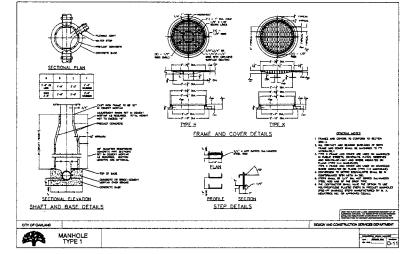
permit submittal
STANDARD DETAILS

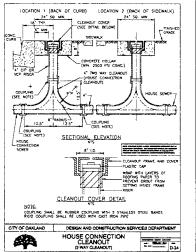


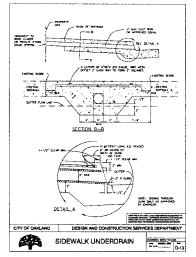
CLIENT sm. developmen htt n pess, succ spekare, we fill

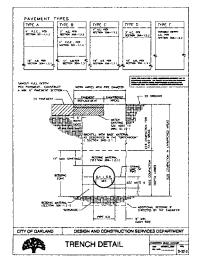















- 07,30,15 AMI CD SFT - 05,03.15 permit synmittel ner dete lasur



temescal apartments tract 8185

4901 broadway ave caldend, called 44411 project number 13001

project number 13001 partition 05,28 15 engineer hin scalar as noted date: 05,01,2015

permit submittal
STANDARD DETAILS

Approved as to Form and Legality

## 2015 SEP 25 AM 9: 04 OAKLAND CITY COUNCIL

RESOLUTION	NO.	C.M.S.
		<b>-</b>

RESOLUTION AUTHORIZING THE CITY ADMINISTRATOR OR DESIGNEE TO ENTER INTO A SUBDIVISION IMPROVEMENT AGREEMENT WITH SRM DEVELOPMENT LLC FOR DEFERRED CONSTRUCTION OF PUBLIC INFRASTRUCTURE IMPROVEMENTS AS A CONDITION TO FINAL MAP APPROVAL FOR TRACT NO. 8185 LOCATED AT 4901 BROADWAY

WHEREAS, SRM Development LLC, a California limited liability company (no. 201515910070) ("Subdivider") is the subdivider of nine (9) parcels identified by the Alameda County Assessor as APNs 013-1136-010, 013-1136-021, 013-1136-022-01, 013-1136-004-02, 013-1136-005-05, 013-1136-008-04, 013-1136-009-02, 013-1136-022-01, and 013-1136-012, and by the Alameda County Clerk-Recorder as Tract No. 8185, and by the City of Oakland as 4901 Broadway; and

WHEREAS, the Subdivider has acquired by purchase for valuable consideration the real property comprising Tract No. 8185 through a grant deed, series no. 2015351644, recorded January 17, 2015, by the Alameda County Clerk-Recorder; and

WHEREAS, said nine (9) parcels are comprised of a portion of Block 12 of the Map entitled "Map of Plot No.13 as per Kellenberger's Map of the Ranchos of Domingo and Vicente Peralta", recorded by the Alameda County Clerk-Recorder on March 24, 1870 in Book 7 of maps, Page 10; and

WHEREAS, the Subdivider applied to the City of Oakland for a Tentative Tract Map (TTM 8185) to subdivide said platted land, which proposed:

the subdivision of the site into five (5) lots for future construction of four townhouses and a five-story building consisting of 126 residential units with ground-floor commercial space and appurtenant infrastructure; and

WHEREAS, on March 18, 2015, the City Planning Commission approved the Tentative Tract Map for Tract No. 8185 and the land use entitlements (PLN14248), and affirmed staff's environmental determination that the project is exempt from CEQA pursuant to Sections 15183 (projects consistent with a community plan, general plan, or zoning), 15301 (existing facilities), and 15332 (infill projects) of the CEQA Guidelines; and

WHEREAS, the Secretary of the Planning Commission of the City of Oakland has certified that the Planning Commission approved the Tentative Map for Tract No. 8185, upon which said Final Map is based; and

WHEREAS, the City Engineer of the City of Oakland has determined that

- the Final Map for Tract No. 8185, delineated diagrammatically in *Exhibit A* attached hereto and incorporated herein, is substantially the same as the Tentative Map approved by the Planning Commission; and
- the Final Map for Tract No. 8185 complies in all manners with the provisions of the California Government Code (Section 66410, et seq. Subdivision Map Act) and the City of Oakland's local ordinance (Municipal Code Title 16 Subdivisions); and

WHEREAS, pursuant to California Business and Professions Code section 6731, the City Engineer has further determined that the Final Map is technically correct and accurately delineates the proposed metes and bounds of the property boundaries separating the proposed five (5) lots the limits of which have been established by a field boundary survey performed by a competent civil engineer, who is licensed by the State of California to practice land surveying, and can be re-established from the monuments, property corners, radii, bearings, and distances shown on the Final Map for Tract No. 8185; and

**WHEREAS**, the Subdivider has employed a competent design professional, who is licensed by the State of California to practice civil engineering, to prepare plans and specifications for the construction of required surface and subsurface public infrastructure improvements in the public right of way; and

**WHEREAS**, the City Engineer has approved infrastructure permit no. PX1500014 and the Subdivider's plans and specifications for construction of the required public infrastructure improvements, attached hereto as *Exhibit B* and incorporated herein; and

**WHEREAS**, pursuant to Government Code section 66462 and Oakland Municipal Code section 16.20.100, as a condition precedent to approval of the Final Map for Tract No. 8185, the Subdivider has executed a Subdivision Improvement Agreement, attached hereto as *Exhibit C* and incorporated herein, assuring the timely construction, unconditional warrantee, and prescribed maintenance of all required public infrastructure improvements; and

WHEREAS, pursuant to Government Code section 66499 et seq. and Oakland Municipal Code section 16.20.100, and as required by the Subdivision Improvement Agreement, the Subdivider has deposited adequate security in the form of surety bonds to secure the Subdivider's performance of the deferred public infrastructure improvements identified in the Subdivision Improvement Agreement; and

**WHEREAS**, the requirements of the California Environmental Quality Act (CEQA), the Guidelines as prescribed by the Secretary of Resources, and the provisions of the Statement of Objectives, Criteria and Procedures for Implementation of the California Environmental Quality Act: City of Oakland, have been satisfied by the certification by the Planning Commission that

the project is exempt from CEQA pursuant to Sections 15183 (projects consistent with a community plan, general plan, or zoning), 15301 (existing facilities), and 15332 (infill projects) of the CEQA Guidelines; now, therefore, be it

**RESOLVED**: That the City Administrator or designee is hereby authorized to enter into a Subdivision Improvement Agreement with SRM Development LLC for deferred construction of public infrastructure improvements as a condition to final map approval for Tract No. 8185; and be it

**FURTHER RESOLVED:** That all documents related to this Resolution shall be reviewed and approved by the City Attorney's prior to execution; and be it

**FURTHER RESOLVED:** That the City Engineer is authorized to cause the fully executed Subdivision Improvement Agreement to be filed concurrently with the fully endorsed Final Map for Tract No. 8185 for recordation by the Alameda County Clerk-Recorder; and be it

**FURTHER RESOLVED**: That this Resolution shall be effective upon its adoption by a sufficient affirmative votes of the elected members of Council of the City of Oakland, as provided in the Charter of the City of Oakland.

IN COUNCIL, OAKLAND, CALIFORNIA,	
PASSED BY THE FOLLOWING VOTE:	
AYES - BROOKS, CAMPBELL WASHINGTON, GALLO, GUILI PRESIDENT GIBSON McELHANEY	LEN, KALB, KAPLAN, REID AND
NOES -	
ABSENT –	
ABSTENTION -	
ATT	LaTonda Simmons City Clerk and Clerk of the Council of the City of Oakland, California

## Exhibit A

**TRACT 8185** 

#### OWNERS' STATEMENT

THE UNDERSIGNED HEREBY STATE THAT THEY ARE THE ONLY PARTIES HAVING A RECORD TITLE INTEREST IN THE LANDS DELINEATED AND EMBRACED WITHIN THE EXTERIOR BOUNDARY, LINES OF THE HEREIN EMBODIED TRACT MAP ENTITLED TRACT 8185, OAKLAND, ALAMEDA COUNTY, CALIFORNIA" CONSISTING 0F 3 SHEETS, THIS CERTIFICATE SHEET BEING SHEET ONE (1) THEREOF; AND THAT THEY ARE THE OWNERS OF SAID LAND BY VIRTUE OF THE RECORDS OF ALAMEDA COUNTY, CALIFORNIA; THAT THEY CONSENT TO THE PREPARATION AND FILING OF THIS

THE AREAS DESIGNATED AS "PRIVATE STORM DRAIN EASEMENT" OR "PSDE" ARE NOT DEDICATED FOR PUBLIC USE BY THE GENERAL PUBLIC BUT HEREBY RESERVED FOR THE USE OF THE HOMEOWNERS AND ASSIGNS OF LOTS 1, 2, 3 4 OF TRACT 8185 (AS SHOWN ON THE MAP) FOR USE FOR STORM AND SURFACE WATER DRAINAGE PURPOSES, INCLUDING ACCESS AND MAINTENANCE OF WORKS, MPROVEMENTS AND STRUCTURES, WHETHER COVERED OR OPEN, OR THE CLEARING OF OBSTRUCTIONS OR VEGETATION. SAID EASEMENT SHALL BE MAINTAINED MUTUALLY BY THE LOT OWNERS OF LOTS 1, 2, 3 & 4 OF TRACT 8185, THEIR SUCCESSORS AND ASSIGNS.

THE CITY OF OAKLAND IS AN INTENDED THIRD PARTY BENEFICIARY OF THIS EASEMENT AGREEMENT WITH THE RIGHT TO ENFORCE THE RIGHTS AND OBLIGATIONS SET FORTH HERE, AT ITS SOLE DISCRETION, THIS EASEMENT AGREEMENT MAY NOT BE MODIFIED OR TERMINATED WITHOUT THE WRITTEN CONSENT OF THE CITY OF OAKLAND. NO BUILDING OR STRUCTURE MAY BE LACED ON SAID EASEMENT WITHOUT THE CONSENT OF THE CITY OF OAKLAND.

#### OWNER:

SRM DEVELOPMENT, LLC

BY:

#### OWNER'S ACKNOWLEDGMENT

A NOTARY PUBLIC OR OTHER OFFICER COMPLETING THIS CERTIFICATION VERIFIES ONLY THE IDENTITY OF THE INDIVIDUAL WHO SIGNED THE DOCUMENT TO WHICH THIS CERTIFICATE IS ATTACHED, BY AND NOT THE TRUTHFULNESS, ACCURACY, OR VALIDITY OF THAT DOCUMENT.

STATE OF CA	LIFORNIA		}
ON		, BEFORE ME,	
	DATE	-	HERE INSERT NAME AND TITLE OF THE OFFICER
PERSONALLY	APPEARED		
		NAME(S) OF	SIGNER(S)

WHO PROVED TO ME ON THE BASIS OF SATISFACTORY EVIDENCE TO BE THE PERSON(S) WHOSE NAME(S) IS/ARE SUBSCRIBED TO THE WITHIN INSTRUMENT AND ACKNOWLEDGED TO ME THAT HE/SHE/THEY EXECUTED THE SAME IN HIS/HE/RITER AUTHORIZED CAPACITY(IES) AND THAT BY HIS/HE/RITER SIGNATURE(S) ON THE INSTRUMENT THE PERSON(S), OR THE ENTITY UPON BEHALF OF WHICH THE PERSON(S) ACTED, EXECUTED THE INSTRUMENT.

I CERTIFY UNDER PENALTY OF PERJURY UNDER THE LAWS OF THE STATE OF CALIFORNIA THAT THE FOREGOING PARAGRAPH IS TRUE AND CORRECT.


WITNESS MY HAND,

SIGNATURE:
PRINT NAME:
MY COMMISSION NUMBER:
MY COMMISSION EXPIRES:
PRINCIPAL COUNTY OF BUSINESS:

#### **TRACT 8185**

BEING A PORTION OF BLOCK 12 AS SHOWN ON THE MAP ENTITLEO "MAP OF PLOT NO. 13, AS PER KELLERSBERGER'S MAP OF THE RANCHO OF V. AND D. PERALTA" FILED MARCH 24, 1870 IN BOOK 7 OF MAPS, PAGE 10, ALAMEDA COUNTY RECORDS (ALSO BEING A MERGER OF ALL THE PARCELS SHOWN WITHIN THE PERIMETER OF THE PROPERTY)

OAKLAND, ALAMEDA COUNTY, CALIFORNIA AUGUST 2015





#### SURVEYOR'S STATEMENT

THIS TRACT MAP WAS PREPARED BY ME OR UNDER MY DIRECTION AND IS BASED UPON FIELD SURVEY IN CONFORMANCE WITH THE REQUIREMENTS OF THE SUBDIVISION MAP ACT AND LOCAL ORDINANCE AT THE REQUEST OF SRM DEVELOPMENT, LLC IN JANUARY, 2013, it HEREBY STATE THAT THIS TRACT MAP SUBSTANTIALLY CONFORMS TO THE APPROVED OR CONDITIONALLY APPROVED TENTATIVE TRACT MAP, IF ANY, I HEREBY STATE THAT THE MONUMENTS ARE OF THE CHARACTER AND OCCUPY POSITIONS INDICATED, AND THAT THE MONUMENTS ARE SUFFICIENT TO ENABLE THE SURVEY TO BE RETRACED.

RETRACED.		1110	-
DATED:		ASSO LA HOL	
	//	3/4	# 3
ERIC (RICK) A. HUMANN,	P.L.S. 5452	No 5457	

#### BENEFICIARY'S' STATEMENT

THE UNDERSIGNED,	, AS BENEFICIARY BY VIRIUE OF
DEED OF TRUST RECORDED	OF OFFICIAL RECORDS OF
ALAMEDA COUNTY, CALIFORNIA, DOES HER	REBY CONSENT TO THE PREPARATION
AND RECORDATION OF THE HEREIN EMBOR	DIED MAP OF TRACT 8185.
IN WITNESS THEREOF, THE UNDERSIGNED, HAVE/HAS EXECUTED THIS STATEMENT THI	
BY:	BY:
NAME.	NAME:
TITLE:	TITLE:

#### BENEFICIARY'S ACKNOWLEDGMENT

A NOTARY PUBLIC OR OTHER OFFICER COMPLETING THIS CERTIFICATION VERIFIES ONLY THE
DENTITY OF THE INDIVIDUAL WHO SIGNED THE DOCUMENT TO WHICH THIS CERTIFICATE IS
ATTACHED, AND NOT THE TRUTHFULNESS, ACCURACY, OR VALIDITY OF THAT DOCUMENT.

STATE OF CALIFORNIA COUNTY OF		}
ON	, BEFORE ME.	HERE INSERT NAME AND TITLE OF THE OFFICER
PERSONALLY APPEARED _		
	NAME(S) O	F SIGNER(S)

WHO PROVED TO ME ON THE BASIS OF SATISFACTORY EVIDENCE TO BE THE PERSON(S) WHOSE NAME(S) IS/ARE SUBSCRIBED TO THE WITHIN INSTRUMENT AND ACKNOWLEDGED TO ME THAT HE/SHE/THEY EXCLUTED THE SAME IN HIS/HER/THEIR AUTHORIZED CAPACITY(IES) AND THAT BY HIS/HER/THEIR SIGNATURE(S) ON THE INSTRUMENT THE PERSON(S). OR THE ENTITY UPON BEHALF OF WHICH THE PERSON(S) ACTED, EXECUTED THE INSTRUMENT I

WITNESS MY HAND

SIGNATURE;	
PRINT NAME:	
MY COMMISSION NUMBER:	
MY COMMISSION EXPIRES:	
PRINCIPAL COUNTY OF BUSINESS:	

#### RECORDER'S STATEMENT

THIS MAP IS BEING FILED AT THE REQUEST OF COMMONWEALTH LAND TITLE COMPANY

FILED AT	.M. ON THE	DAY O	F		2015
IN BOOK	OF MAI	S AT PAGE		N	TH
OFFICE OF TH	HE COUNTY REC	ORDER OF THE	COUNTY	OF ALAM	MEDA
STATE OF CAL	JFORNIA.				


STEVE MANNING
COUNTY RECORDER, ALAMEDA COUNTY
STATE OF CALIFORNIA

BY:		
	DEPUTY COUNTY RECORDER	

## **TRACT 8185**

BEING A PORTION OF BLOCK 12 AS SHOWN ON THE MAP ENTITLED "MAP OF PLOT No. 13, AS PER KELLERSBERGER'S MAP OF THE RANCHO OF V. AND D. PERALTA" FILED MARCH 24, 1870 IN BOOK 7 OF MAPS, PAGE 10, ALAMEDA COUNTY RECORDS (ALSO BEING A MERGER OF ALL THE PARCELS SHOWN WITHIN THE PERMETER OF THE PROPERTY)

OAKLAND, ALAMEDA COUNTY, CALIFORNIA AUGUST 2015

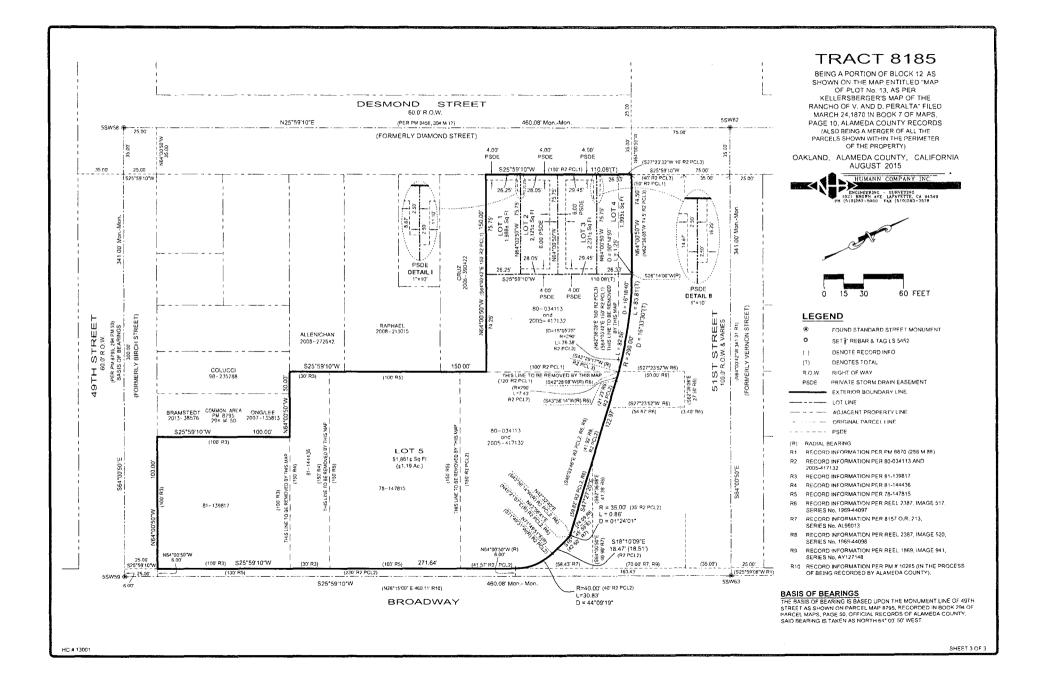


	PH (510)283-5000 FAX (510)283-3578
CITY SURVEYOR'S STATEMENT  I, GILBERT E. HAYES, CITY SURVEYOR, HAVING BEEN AUTHORIZED TO PERFORM THE FUNCTIONS OF THE CITY SURVEYOR OF THE CITY OF OAKLAND, COUNTY OF ALAMEDA, STATE OF CALIFORNIA.  DO HERBEY CERTIEY THAT I HAVE EXAMINED THE HEREIN EMBODIED MAP ENTITLED TRACT 8185', AND AM SATISFIED THAT SAID MAP IS TECHNICALLY CORRECT.  IN WITNESS WHEREOF, I HAVE HEREUNTO SET MY HAND THIS DAY OF 2015.	
GILBERT E. HAYES CITY SURVEYOR, CITY OF OAKLAND ALAMEDA COUNTY, STATE OF CALIFORNIA P.L.S. NO. 4700 LICENSE EXPIRES: 09/30/15	CLERK OF THE BOARD OF SUPERVISORS CERTIFICATE  1, ANIKA CAMPBELL-BELTON, CLERK OF THE BOARD OF SUPERVISORS OF THE COUNTY OF ALAMEDA, STATE OF CALIFORNIA, DO HEREBY STATE THAT CERTIFICATES HAVE BEEN FILED AND DEPOSITS HAVE BEEN MADE IN CONFORMANCE WITH THE REQUIREMENTS OF SECTION 86492 AND 86493 OF THE GOVERNMENT CODE OF THE STATE OF CALIFORNIA.  DATED
CITY ENGINEER'S STATEMENT  I, MICHAEL J. NEARY, CITY ENGINEER, HAVING BEEN AUTHORIZED TO PERFORM THE FUNCTIONS OF THE CITY ENGINEER OF THE CITY OF OAKLAND, DO HEREBY CERTIFY THAT I HAVE EXAMINED THE HEREIN EMBODIED SUBDIVISION MAP ENTITLED 'TRACT 8185, OAKLAND, ALAMEDA COUNTY, CALIFORNIA", THAT THE SUBDIVISION AS SHOWN UPON SAID TRACT MAP IS IN SUBSTANTIALLY THE SAME AS THAT APPEARING ON THE TENTATIVE TRACT MAP AND ANY APPROVED ALTERATION THEREOF; THAT SAID TRACT MAP COMPUES WITH ALL PROVISIONS OF THE SUBDIVISION MAP ACT OF THE GOVERNMENT CODE AND THE LOCAL ORDINANCES APPLICABLE AT THE TIME OF APPROVAL OF THE TENTATIVE TRACT MAP.  IN WITNESS WHEREOF, I HAVE HEREUNTO SET MY HAND THIS	ANIKA CAMPBELL-BELTON CLERK OF THE BOARD OF SUPERVISORS COUNTY OF ALAMBOA STATE OF CALIFORNIA BY: DEPUTY CLERK

	+
	ROBERT MERKAMP SECRETARY OF THE PLANNING COMMISSION CITY OF OAKLAND, ALAMEDA COUNTY, STATE OF CALIFORNIA
CITY CLERK'S STATEMENT	
OAKLAND, COUNTY OF ALAMEDA, S' THAT THE HEREIN EMBODIED TRAC OF THREE (3) SHEETS, THIS STATEM PRESENTED TO THE CITY COUNCIL,	
	EMENTS AND SURETY AS REQUIRED BY LAW MAP HAVE BEEN APPROVED BY THE COUNCIL ON FILE IN MY OFFICE.
IN WITNESS WHEREOF I HAVE HERE	UNTO SET MY HAND THISDAY

CITY PLANNING COMMISSION'S STATEMENT

CITY ENGINEER, CITY OF OAKLAND ALAMEDA COUNTY, STATE OF CALIFORNIA R.C.E. NO. 38547 EXPIRATION DATE: MARCH 31, 2017



## Exhibit B

TEMESCAL APARTMENTS

Tract 8185

4901 Broadway

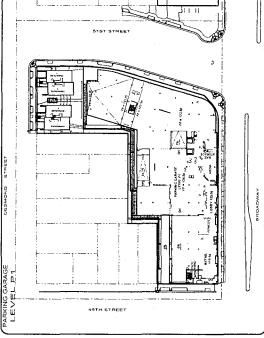
Oakland, California

Winderschaft (Erwiner Angeler) (Erwiner Park) (Erwiner Park) (Erwiner Strauch)
(Erkiner Frank) (Erwiner Schaff (Erwiner Park) (Erwiner Strauch)
(Erwiner Erwiner Frank) (Erwiner Schaff (Erwiner Strauch)
(Erwiner Erwiner Frank) (Erwiner Schaff (Erwiner Strauch)
(Erwiner Erwiner Erwiner Strauch)
(Erwiner Erwiner Erwiner Erwiner Erwiner Erwiner Erwiner
(Erwiner Erwiner Erwiner Erwiner Erwiner Erwiner Erwiner Erwiner
(Erwiner Erwiner Erwiner Erwiner Erwiner
(Erwiner Erwiner Erwiner Erwiner
(Erwiner Erwiner Erwiner
(Erwiner Erwiner
(Erwiner Erwiner
(Erwiner
(Er

CONSTRUCTION SHALL DINEY TAKE PLACE BETWEEN TO B. A. JAND TOD P. JA. DIN JOHNAN HEROSLOGH STRUCKHAN CONSTRUCTION SHALL OCCUR ON SATUROAN'S UNESSS PRICH PLOUGEST IS SUBMENTED BY THE CONTROLECTOR. AND APPRIOR DE PCTY OF OMELAND. NO CONSTRUCTIONS SHALL OCCUR ON SUBMENY SO BEFORE JAH. POLICIAN'S

. MINAMUM COVER OVER THE US JEETT IN EASEMENTS AND 3 STEET IN STREE STHERWISE CONCRETE BEDDING OR CLASS II DUCTILE IRON PIPE IS AR QUIRED

CALIFORNIA TRACT 8185 4901 BROADWAY



CONTINUES CONTIN

. ALL GRADES SHOWN, ARE FOR FINISHED SCRINGES, CONTRACTOR SHALL, CONSIDER URFACE FINISHES IN DEFERMANING ROUGH CRADES,

SUBDRAINS MAY BE REQUIRED. REFER TO PLANS BY C

SEE SHEET COLFOR ADDITIONAL HOTES

EARTH QUANTITES

BRITHOLANTINESTOBEVERINGS BY COM

CUT 18,000 CU. 776.

FRI 17,000 CU 705.

A. THE CONTRACTOR IS RESPONDENCE FOR THE LOCATION OF ALL UNDERGOQUIND URLINGS THE CONTRACTOR SHALL NOTBY UNDERGOOKNO SERVICE ALERT, IRRO) 727-7400. AS HOURS OFF TO ANY EXCAVATION THE US A. ALTHORIZATION NUMBER SHALL BE KEPT AT THE USB SHE.

ALL WORK SHALL BP DONE IN CONFORMANCE WITH THE SOUS PERSON ALLWORK SHALL BE DONE IN CONFORMANCE WITH THE CITY OF DAM. SPECIFICATIONS AND ITS WODEFICATIONS.

ALL GRADES & CONTOURS ARE BASED ON CITY OF GARLAND DATUM.

GRADING NOTES.

 EXISTING UTILITÉS SHOWN HEREON ABE FOR INFORMATION PURPOSES ONLY AND VAN THE INFORMATION PURPOSES ONLY AND VAN THE INFORMATION IS RESONAISIEL ÉTOR NALIMEU US, A MOLLOGATINA, ALLESSING UTILITÉS, CONTRACTOR SUAL VERPIY CANCOCATION OF ALL ENSTING UTILITÉS.
 LOCATION OF ALL ENSTING UTILITÉS. 7 BOUNDARY GLOSURE CALCULATIONS HAVE REFERRED SEPARATELY, AND WERE GIVEN TO THE OWNER OR ARCHITECT TO SUBMIT WITH THE PERMIT APPLICATION.

. NO WORK ON NEIGHBORING PROPERTY WITHOUT A PRIOR NEIGHBORS PERMISSIO

L. CASTING CUBB AND SIDEWALK WITHAN THE PROJECT LUMIS THAT ARP GANACED. INSIDEMENT STRANGED OF STRANGED CONTROLLEGIS FERHALDER OF SERVICE IN SERVICE SERVILL TO CANACE OF USEFUACE WENT COCCURRED PROJECT OF ANY WORK FERFORMED BY THE COMMAGINE.

THE CONTRICTION OF THE CONTRICTION OF THE STATE OF THE ST

	BROADWAY	
PARKING GARAGE	DESMOND STREET	
LEVEL P2	L P2	
~ -		
		-

49TH STREET

SALE, SLAVISTICS; GOOGS SHE ABEA FYSHING MINEMOUS SHEAGE AREA = 140,035 SF \* 146,785 Comptrant Apers (com 10 from Invertigate Apers (new Replace) = 149,695 107a invertigate Siberaei Apers (new Replace) = 149,6915

BERUCHWARR REVAILORS SHOWN REPONDE BASED BON OTF OF DANIARD DATUR, SPECIFICALY THESE FROM OTF OF DAKAND SHENTEN SEWER MANNOGE HAREN LOCATION AT THE WITH SECTION OF BROWNERS AND MASS PERES. AS SAD MANNOGE IN MASS IS SHOWN HE OTF OF DAKANDS SHENTEN SEWER BASED HAS SHOWN HAS THE STORY OF MANNOS SHOWN IN THE SECTION OF THE STORY OF THE SECTION OF THE SE

BASIS OF BEARINGS THE BASS OF REAMOR BASED UPON THE MONUMENT WE OF 49TH STREEL AS SHE OF MARKE, WHEN SHOW COUNTY, SAD REAMOR BY TAKEN AS WORTHAM. RECORDS OF ALAWEN COUNTY, SAD REAMOR BY TAKEN AS MOSTHER WE WENTY.

TOTAL OF CONTROL OF CO

The Author Prop. (The Author September 2014)

TEMESCAL APARTMENTS

CLIENT Lem development 111 in post, sufe 200 speakers, we 19201

M brick.



				<u>u</u>											
	DESCRIPTION	PROPERTY LIME	CLARA, CLITTER	SANTARY SEWER & MANHOLE	STORN DRIVIN A MADRICILE	STORM ORAN CATOL BASIN	FIRE HYDRAN'	STREET LICHT	WATCH MAIN	WATER VALVE	CALLINE	ş	FINISH GRADE ELEVATION UNI PSS NOTED OTHERWISE	TRAFFIC SIGNAL BOX	Contract and
0	EXISTING PPOPOSED DESCRIPTION			ļ	ا م		×	c	-	œ		ł	ê,		
LEGEND	EXISTING														

	-0.000		Aftern The rate.
2	ALCONOLOGY BOOK	,	ACMINING MANAGEMENT
,	DISHOO I TOMOSE	2	Union cuttion
9	AMEA DITABLE	5	COWINCHI
A PROPERTY.	Antidipolism (C	2	
2	REGISTRATE OF CURVE	ł	MANNED, T.
Į.	REGIN OF COMPONED CURVE	400	MCMUNECH!
-	BACKEL DW PREVENTOR	F 1.4	MOLIO SCALE
3	NEW COLONIA	204	FORTLAND CRUENT CONCILL IL
ž	BECOM VENTIONS CLARKE	HOS	PLYS ORALED SUBDINAN
į Įž	BOTTOM OF WALL FLEVATION	¥	FORT OF REVERSE CURVE
12	NOTTON	1	POW
15	CATCH TASSN	ž	PUBLIC UTLUTY GASCAINS
J	CENTERINE	2	POLYMAN, CALORDS
18	CLEANOUT	Ē	POINT OF WARREN MICHAEL MICHAEL
3	CONCRETE	a	SUCON.
ļ	DRAWINGE!	ğ	PLMCORCED CONCRETE PRS
9	COLUMN CHECK OF PERTON	2	BIM BLEVATION
Į.	Department	44	MEDICCO PRESSURE
	CIECINE		HCH
2	END OF CURVE	ASS.	PICHT OF WAY
	CATRY FINSH FLOOR	9	STORM DRAW
N.	CONTRA	177	STREET LIGHT
5	LOCE OF PAYENENT	2	SANTARY SEWER
SAS	(NOVIRION CURVI	355	SANTANT SEWEN LASCULAT
į	EXISTING	ľ	S CPROCE
9	PACE OF CUMB	314	SIANON
e	FLOOR DRAW	31.6	STANDARD
	PRESENT OF LOOP SLEVATION	Į Įž	SIDCWALK
c	FRESHED GRADE	L	TURPHONE
Ļ	FILE PODRIANT	22	104 OF CUMP
į	den (mo) +	5	TEMPORANT
	545	2	20.01
5	CRADE BIRKK	ž	נסנ מו שאלו לולאצוומא
5	CHAT	44	TOPICAL.
3	GATE VALVE	NO'D	UNICES ODM, NAMES HOTED
ü	HANDICAD	š	VERNICAL CLIRING
ge	HIGH POSKT	*	WATER UM.
24	PAVERT	š	WATER WANT
-			

07.30 tb. 4694.00 tcfr
 06.01 t5 perrit scheddel
 ner data tener

lemescal apartments tract 8185

PX 15000xx

PX 15000xx

CILENT frm development 111 n post, subs 200 spokene, se 70701

THE CONTRACTOR SHALL ENSURE THAT A WATER VERGUE FOR DUST CONTROL OF RATONS IS GEN READLY AVALABLE AT ALL TIMES DURING CONSTRUCTION AT THE CITY ENCINEERS (RINCCTION ANY DEVIATION FROM APPROVED PLAN RECURRES APPRIQUAL FROM THE CITY OF CANLAND, PRIOR TO ANY CHANGES OCCUMENCIEN THE FIRED

ENCROACHURINT PERMIT IS REQUIRED FOR ALL WORK WITHIN ANY PURIL STREET RICHT OF WAY.

SENERAL NOTES:

- GÜNGING PLAN "HALL IIĞ REVIEWED BY SÖLEŞ ENGINFER FOR ÇANDANG PADAMITIFREŞ PARIR 10 ANY WODY BENG PERGENAFIN APPROVAL OF THESE PLANS DOES NOT RELIGING DRIVILIBRIES OF THE INESPONSABILITY SOR THE CORRECTION OF MISTARES, ERRORG OR CMISSIONS
- A AGMINICT THOUGH DOCUR CHIMNO CONSTRUCTION THAT INQUIRES A GLAMACY, WAT SHOW, IN THE STATE OF T
  - CONTRIBUTION OF THE CONTRI
- PETARONG MALS SHALL BE A MININIUM OF EFATINGED EMEMED GRADI'S COMPRAÇION SHALL NEGO ADJUST TOP AND BOTTOM OF WALL REPAIRONS TO ACCOMMODATE COSTINGS AND RELEDING SARATHOLIUMES.
  - BOTTOW OF RETAINING WALL ELEVATIONS SHOWN ON PLANS ARE FINSH CRASH CRASH ELEVATION TO BE OFFICIAL END OTHERS
- 40 ALL RETAINING WALLS SHALL DE DESIGNED AND INSPECTED BY OTHERS
- MRIGHT D. THE INSULACE OF A CERTIFICANT OF OCCUMANTY FOR ANY MODIFICAL MATERIALISMS, ANY MOD ALT HAMISTON OF PRINCE STORTERS AS THE OFFO OCCUMENT OF A ATTEMPT ACCOCATED WITH HIGH CALCEL FIRST, BE EDYNALD OF LATE ANTENNEY THE OTH FROME TO FROME TO.
  - A), ALL CONCRETE CURR, SUTTER, SIDEWALK AND WALKWAY REMOVAL MUST EXTENS CONTROL OF EXPANSION JOHN.
- BOTWALKS SHALL HE REPLACED BY SAW CUTHICA A CHG SCOBE WARK, THEY HEWANN, AND PPRACADON OF PURPACHED STATEMENT AND DOWNELS OF ELANGERS, AND DETAILENT AND DOWNELS OF ELANGERS, THE COMMELS AND REPLACED TO THE EXCENSE.

  WHO FRANCHING STORMAL AND REPURSE THE COMPLISATE TO BE CHALLED THIS OTHER EXCENSE.
- MI, MUNKADJAGDNI TO EXISTING PAVEWENI SECTION BINAL RUTT UP TO FULL EXETING SECTION. WHERE EXITING TO THE EXETING SECTION. WHERE EXITING TIONS AND PACEMENT PATEMENT DATE TO FOLK SECTION SECT
  - CONTRACTOR WHALL INSURE PROSTINE DRAWINGE TO ENSTING DRAWNOF TACILITIES PROMAIN PAYENEME SECTIONS, OVERLAY PAYENEME SECTIONS, AND PAYEN PROSPEESSORS.
- DURNIC CRADING OPPRATION CONTRACTOR SHALL HANGEN TO CLOCK CONTRACE WAS UNDER THE WASHINGS ON SHIT WASHINGS ON SHIT OF STATE OF THE CHARLES ON NOT CHARLES ON THE OFFICE SHALL SHALL

was the projection of programming the programming of the projection of the projectio

INTELLIGENCE, SAUL RENOWN'S PRACONDANCE WITH CALIBORY WANGE, WANGE, OF THE CONTRIBUTION OF THE CONTRIBUTIO

IN FORTIBLE DE SANT INCHE, A SOSTATION OF THE ALLEMEN DO FOLKE AND INDIANG (ON PROPERTY IN THE WASHEST OF THE WORK OF THE WASHEST OF THE WASH

THE CONTRACTOR SHALL BY RESPONSIBLE FOR THE THAKE SHETTY AND SHETTY OF DOSTHON MICE. WHEN THE SHELL THE CONSTRUCTION THE CONTRACTOR SHALL PRODUCE RECOURT. BRANCLOSES, MOST OF CONTRACTOR SHALL PRODUCE SHACK DESCRIPTION OF THE SHELL SHE SHELL SHE SHELL SHE CONTRACTOR SHALL NATIONAL SHETTY SPECES AND LOCAL SHELL FOR SHOWARD.

- ALL CONSTRUCTOR EQUIDMENT SHALL BE ANAMANIO AND OPPORATED ACCORDERS TO SECURITY EXPERTMENT EXPERIENCE NO TECCHANIST ENERGY TO MININZE MOSE AND EXPLANTS ENERGY PARTICULARLY INFOCCEN OTICING.
- uwaliwa Sundend su disera dalamanda "Kalikota", hang dalamanda dalamanda dalamanda dalamanda dalamanda "Kalikota", hanga dalamanda dalamanda sunda kalenda "Kalikota dalamanda dalamanda dalamanda kalenda dalamanda kalenda dalamanda sunda dalamanda dalamanda

CONTRACTOR IS TO VEREY WORK IN THE CREED AND SHALL BATSCY MANSES AS TO THE ADDIBACY RETURNER THE WORK SET OFFICE HOUR TO HEST EXCENSES AND THE WORK SHEET BY CREED MUSICES SHALL IS REQUEST FOR FORE THE PROPERTY OF SHALL IS SHALL IN THE CHARGES TO THE ATTRACTOR OF THE PROPERTY OF SHALL IN THE CHARGES TO THE ATTRACTOR OF THE PROPERTY OF SHALL IN THE CHARGES TO THE ATTRACTOR OF THE THOUSAND THE CHARGES TO THE ATTRACTOR OF THE PROPERTY OF SHALL IN THE CHARGES THE

TO TOTATING THE TOTAL WILLIAM TO THE FIRST WAS TOWNING FOR WISHING CONCINCTIONS ON THE TOTAL WILLIAM TO THE WILLIAM WITHOUT TO THE WILLIAM WITHOUT TO THE WILLIAM WITHOUT TO THE WILLIAM WITHOUT TO THE WILLIAM TO THE WILLIA

- and commentaries and an accommentaries and accommen

All Needle Cofficies undergroups in LTRE 4 feet Sections and The ALL ARTISTS ACCOUNTS TO THE ALL ARTISTS ACCOUNTS TO THE ALL ARTISTS ACCOUNTS TO THE ALL ARTISTS ACCOUNTS ACCO

THE CONTRICIDE SHALLAKEERINA THE LOCATION OF ANY AND ALL UTRIES (BOTH PARIE). AND STRUKTE, AND STRUKTE, SHO OF GOTHET, SHALL HE BEOUGHT TO THAK ATTENDED OF THE CHOMISE.

FIRE CONTRACTOR IS RESIDENSIBLE FOR COORDINATING ALL NECESSARY UTLITY CONNECTIONS, DISCONNECTION AND RELOCATION WITH THE APPROPRIENTE UTLITY COMPARES. THE CONTRACTOR SHALL MERCENONSRIE CONDINATING NEBECTION PERFORMED BY OTHER CONTRACTOR AGENCIES, AS PRESCRIBED IN THEIR PERMIS AND APPROVALS. HAND TOWNSTHINGDOOMS WILL BY REQUIRED FOR DICANAISM WORK REWICH DISSTRICUTATINGS ARE WITHIN 21" OR LESS, VERTICALLY OR HORIZONTALLY OF THE TRENCH LINE

THE CONTACTOR IS RESPONDENCY FOR THE LOCATION OF ALL EXCENSE UTILITIES. THE CONTRACTOR PIVAL NOTIFY UNDER REDUND STRINGER, A FER (60) 373-300, AINOUGH STRINGER AL FOR THE CONTRACTOR AND FOR AND THE STRINGER SHALL BY KETT AT THE LOS STELL CONTRUTTED AND THE STRINGER STRINGE

ALI MEWAND URRUNDED UTLITIES AND UTLITY SERVICES NOCLUCING. NUT NOT LUMIED TO, ELCOTRIC TELEPONE, LONG ITLEURUSIAN AND ALL OTHER COMMUNICATIONS SERVICES ENEM, REPROVIED UNDERGOODS TO ALL BILLIDHCE IN ALCORDANCE WITH DITY OF OAKLAND MARTINAL FOOC.

STORAGE OF ANY TRANSPORT OF THE STORAGE OF ANY WASTER OF ALL ANY STORAGE OF ANY S

- ar shere, are any existing waster wells on this property. The deviced shall counted to contact the supersist sweet counters is sweet as sweet as well as the contact which the counters is sweet counters. It is also the things the same supersist is the supersist to the supersist that is supersist to the supersist that is supersist to the supersist that th
- ali Casting topografing bitorijation shown hersta are based da tropografias supor Dated January, 2012, prepared by Eric Hersta a mumara els sastadara company, ing

WATER SYSTEM SHALL BE CONSTRUCTED IN STRICT ACCORDANCE WITH THE STANDARD DOMESTIC. OF CHICKENING AND DOMESTIC. STREAM HIS ALL DOMESTIC. WATER UPING STITE STATEM SHALL COMMEY OF THE WATER UPING STITE STATEM SHALL COMMEY WATER UPING STITEM SHALL COMMEY WATER UPING STATEM STATEM SHALL COMMEY WITH UPING AND USET.

ALI WATER LIVES SHALL MAYE A MENINDIA GOVER AS DISTATED BY EAST RAY MAHISINA, UTHETY DISTRICT (FIBALD) STANDARDS. PROVIDE DJEANDJI'S FOR SANITADY STARR, STORN DRAIN AND REPEOBATED SAGLERAN'S TO WARMAN THE SYSTIDAS POP RUIDING COOF REQUIRE WENT.

STORAGE OF CONSTRUCTION MATERIAS, PORTIABE TOLETS AND CEBIGE MUST BE STORED AND CONSTRUCTION OF THE TOPERD AND CONSTRUCTION TO AND THE TOPERD AND CONSTRUCTION MATERIALS AND CONSTRUCTION MATERIALS AND THE PROPERTY AND CONTOUR ANY POWN TO AND THE PROPERTY AND CONTOUR ANY POWN TOWN CONSTRUCTION MATERIALS AND TO PERMIT CONTOUR ANY TOWN TO PERMIT CONTOUR AND THE PROPERTY OF THE THE PROPER

- THE CONTRACTOR OF REPORTING FEW DAYS HER DESCRIPED AS STREET, SERVINGUIS AND CONTRACTORY OF CONT
- inforces was professed to the practice practices for some control may assure accessing the inforces and processed to the control may be inforced to the con ALL INCOPTICING OF THENSELFS AND EXCAVATIONS RESILETING FROM INTURNED TREE ROOTS AREA. SHALL REDONE PART SECONSELF FROMERERS S RECOMMENDATIONS.
  - ALL GRADES SHOWN ARE FOR THISHED SURPACES CONTRACTOR SHALL CONSIDER SURFACE FRIGHES IN DETERMINING POUCH GRADES

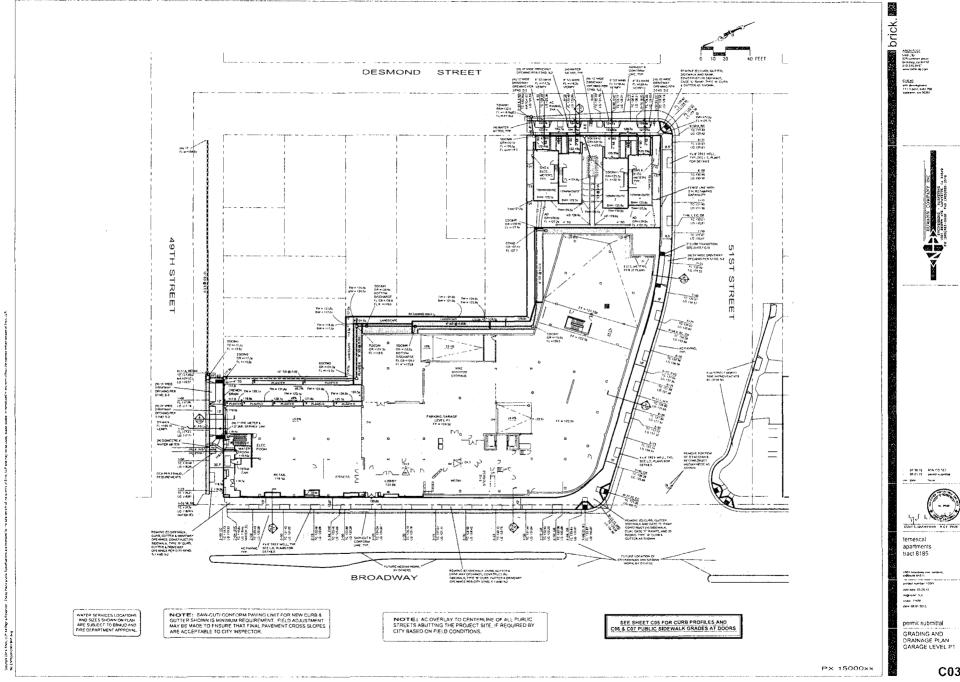
- all walls that excepd treet w vertical height will require a birddag perwit hera? Approval regulaçõ poign to the essuance of the gradong permit

The control of the co

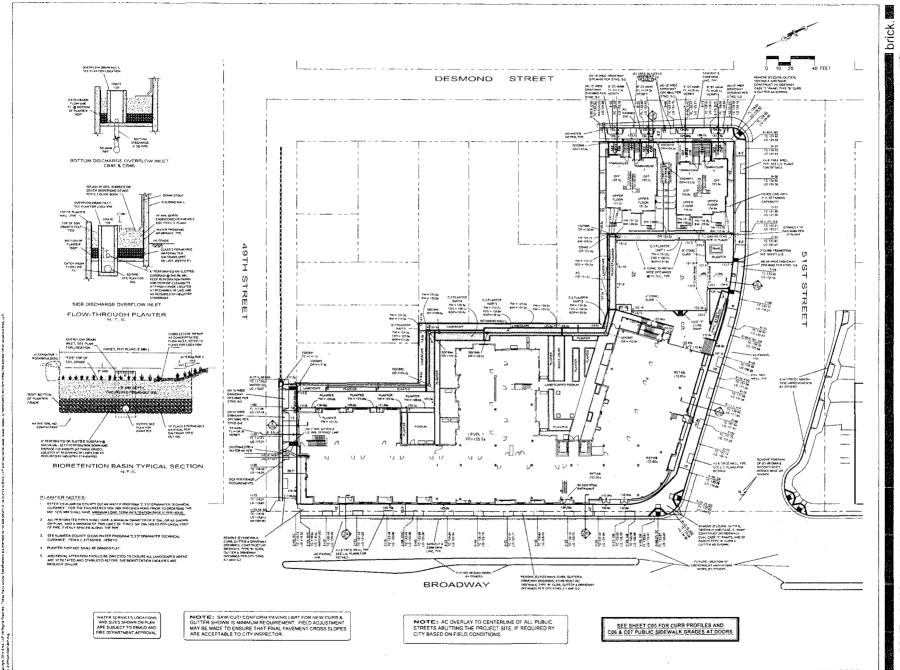
THE STANDARD BY CONTAINED WHENTY WE THE WORK COMES LINGED THE ADMISSIONED OF AWAY OF THE WORK COMES LINGED TO SAME OF THE WORK SERVICE THE ACTIVICES. WE THE PROPERTY OF SAME OF THE WORK AS SECURIOR TO WORK

WOOK SHALL HYS REFALLENT, ADEQUATE TEURTRAIN NATHER, FINGER, ELACTRIZON, WOOK SHALL HYS REFALLENT ACTORING SHALL WHITE QUERTE, ADEQUATE SHALL WHITE QUERTE, AND WASHING AT ALL HAITS.

- 45, ALLUNDERGROUND FACILITYS CHALL DE INSTALTED PRIOR TO THE CONSTRUCTION OF CURTINAL PREPARATION OF SURGODADE.
- GONTRACTOR SHALL MONTOR THE EFFECTNEMESS OF NOSE ATTENUATION MCASURES BY TAXINGS MCASURES BY TAXINGS MCASURENENTS TO THE EXTENT THERE ARE PRESIDENT AND QUARGENG COMPLANTS.
- STATIONAPY NOSE SOURCET, SHALL RE LOCATO AS FAFROA MOLKENT RECEMBES AS POSSA NO SHALL RE MATERIO PARE INCOME WITHOUT PROPOSARY SHEDS, MODINICIAL HOULATON BARRIERS, OR CHIEF MAZAGUES TO THE DITTAT FASOEL.
- The control of the co
- COMPACTION TESTS SHALL BE PLRICIBLED ON ALL TRENCHES AND STREET WORK WITHIN THE PAR PIGHT-OF-WAY TO VIRBLY THAT COMPACTION CONFORMS TO CITY STANDARDS.
- The control of the co MUD TRACKED ONTO STREETS OR AGLACENT PROMYDTES SHALL BE REMOVED NAKENETS: STREETS WHALLEE SWEPT AS DIRECTED BY THE CITY NOWICTOR.
  - odotoweck, phodustromecomo, of his art state bush hadat practice, one proprietation of the state of the proprietation of the proprietation of the such act; he combine to exact, have the retending to the soon monitors in windows to such act; he combined to exact, have the retending to the soon monitors in owner and such proprietation of the such temperature and the proprietation of the such uncartow and, return from proprietation of the such temperature and the proprietation of the such act of the return of the such act of the such
- THE CONTRACTOR SWALL NOT DISTURB OR DESTROY ANY PROMADN'T SUTFOR POINTS WITHOUT TO CONTRACT POINTS WITHOUT TO CONTRACT TO THE CITY EMEMBER. ANY PERMANENT HIS BROAT POINTS GO WARNAMENT ENTRACTOR TO CONTRACT SAVE HE REFLACED BY A LEEF-MSQ.D. (MACHEL OR DELIGIOUS CONTRACTORS SAVERBACE).
- THE ENGINE RASSIMES NO RESPONSIBILITY FOR FINAL CANDES OF CONCRETE INVESSIONINS ARE CHECKED PRICE OF DOURING.



C03



- 97:30:15 #5% (\*0.50) - 05:01:15 permit submitte



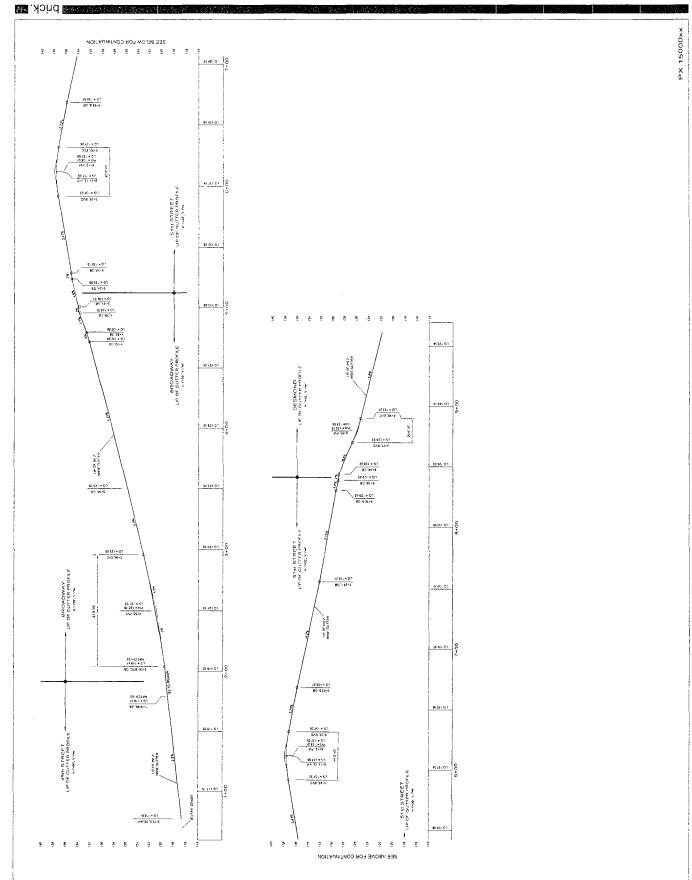
temescal apartments tract 8185

490's broadway area madigard, collisor to BAST 3 project mirroder 1 100's plant state 90',28' 15' neighbor from sealer 1 100's sealer 1 100's data of the 20's to 20's

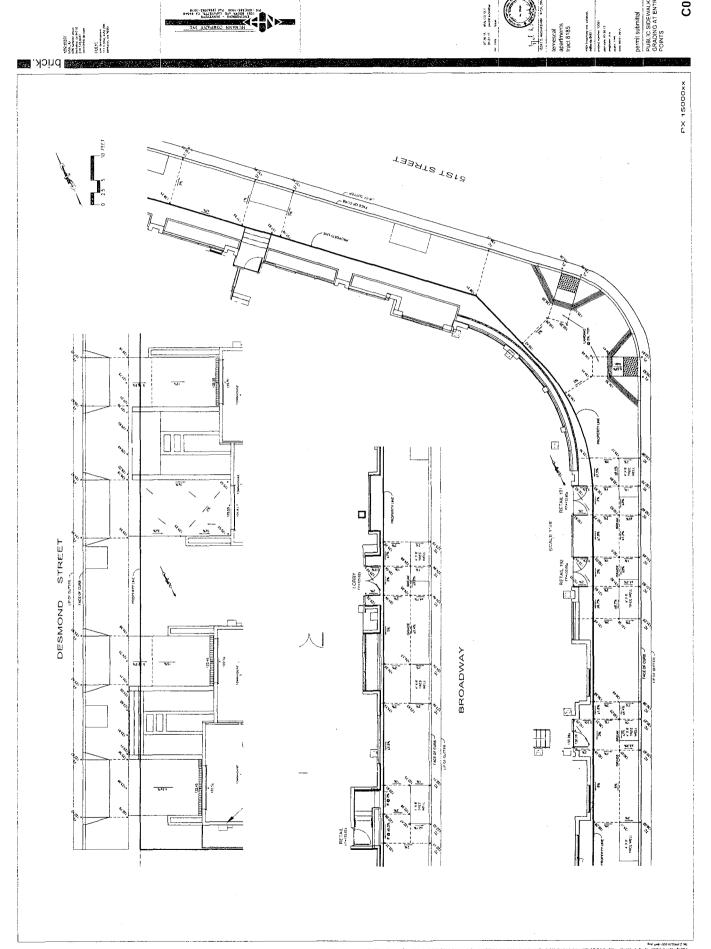
permit submittal GRADING AND DRAINAGE PLAN LEVEL L1

PX 15000×x

C04

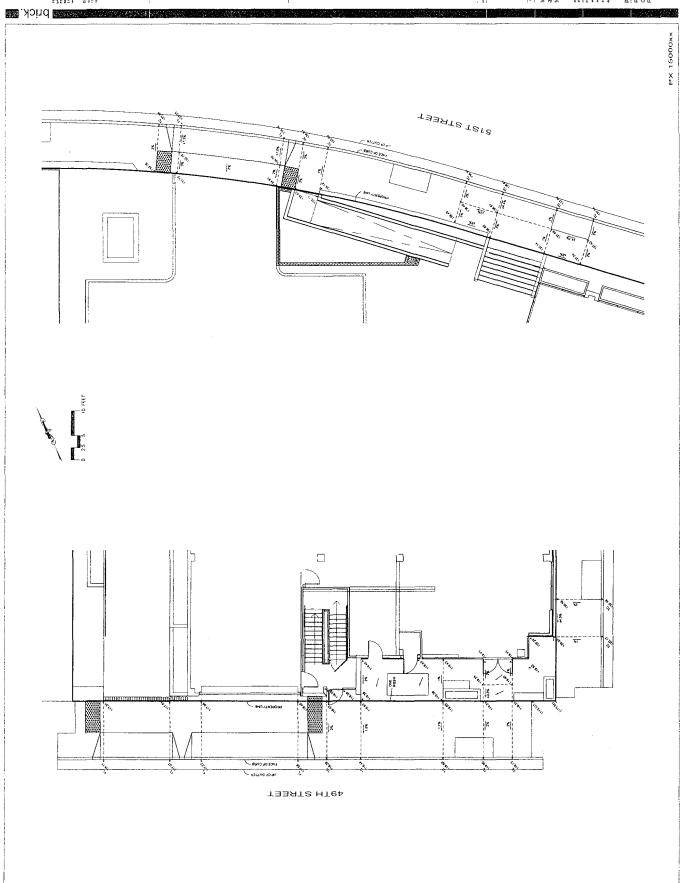












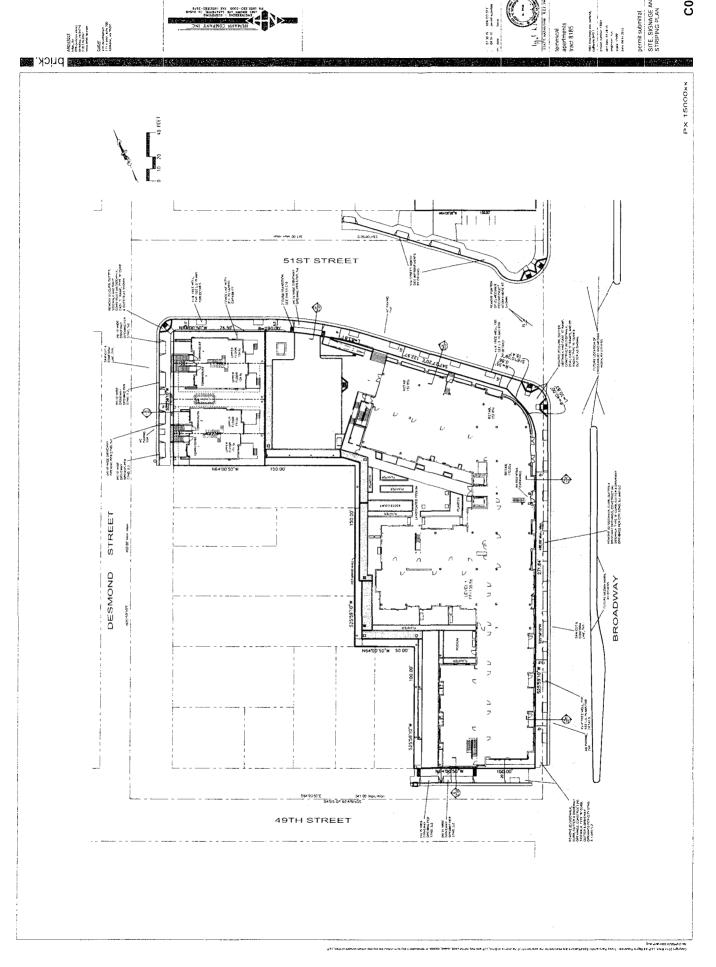
prick.

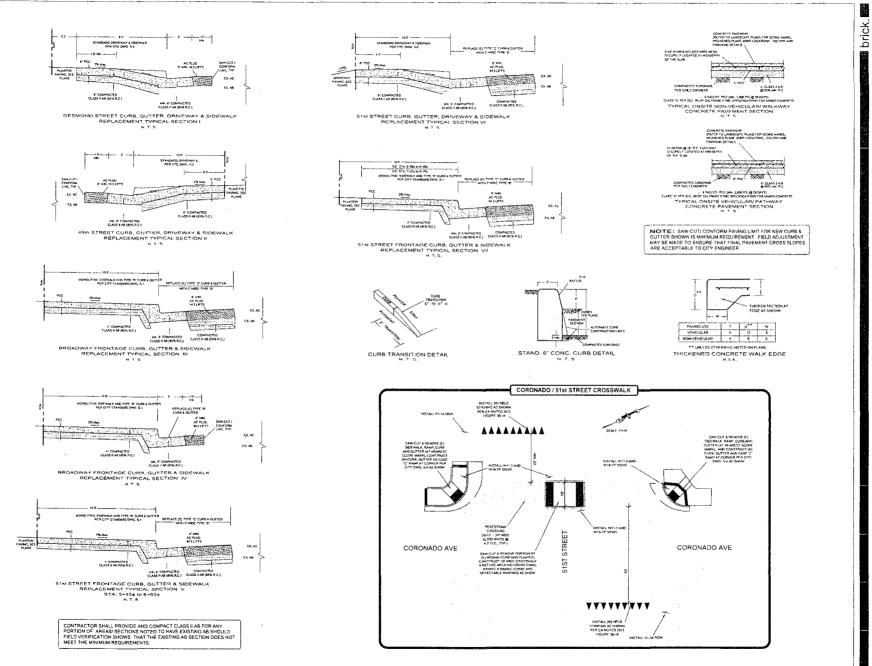
PX 15000xx STORM DRAIN NOTES

1. DRESS OPPOWER WITH ALL PRINT STORM DANN PRESSMENCES SOOT MOTHER CORPUSATES PRESSMENCES PRESSMENTED PRESSMENT PRESS RETER TO THE PROJECT GEOTECHNICAL REPORT AND STRUCTURAL PLANS ANY ADDITIONAL SUBJEMBIN (OCATORS), INFORMATION AND DEFAUS PROVIDE CLEANDLES FOR STORM DRAIN AND PERFORATED S MANTAINTHE SYSTEMS PER BUILDING CODE REQUIREMENTS STORM DRAIN SCHEDULE 51ST STREET <u>;</u>) 15 MARK 17 - 12 MARK A 55 40 M INVANCE MITTER, TOP P. 22 UAN R. 11 U.S. A SE ABOY PLASSODY VCRIPY 88.5 80. STREET DESMOND BROADWAY TOCOM OR TOCOM DOLLOWOO IL CO-1244 IL CO-1244 \$64'00'50'E 341.00 Mon.-Won BASIS OF BEARINGS

SS MACE A make 51 VP MPT







Cilization of the Control of the Con

HUMANN COHFANY INC.

THOMSON COHFANY INC.

of 50.15 InSN CONE - 06.01,15 permit submittee revidate listen

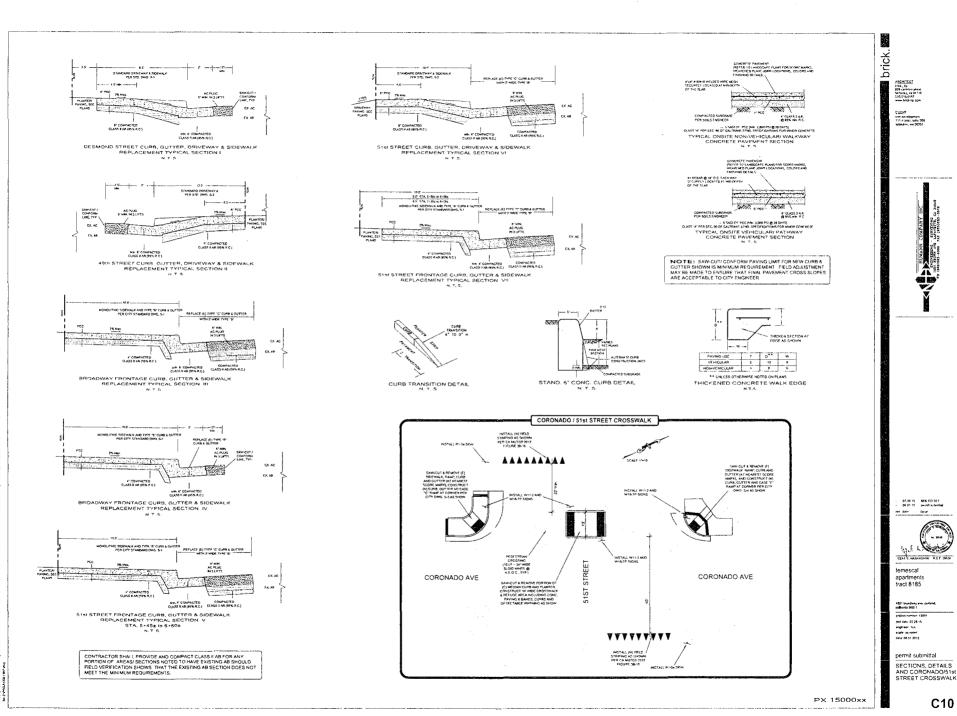


temescal apartments tract 8185

#801 broadway ave, calterd, callends 04611 project number 13005 plot date: 00.24.13

permit submittal

SECTIONS, DETAILS AND CORONADO/51st STREET CROSSWALK



C10





IZZAT S. HASHASHIBI P.C.E. 29624 temescal

apartments tract B185

ole) data 05.76 (5

permit submittal STANDARD DETAILS





THE REAL PROPERTY.

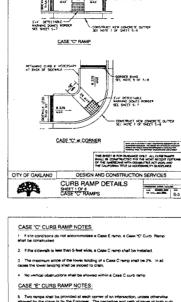
DESIGN AND CONSTRUCTION SERVICES


-----

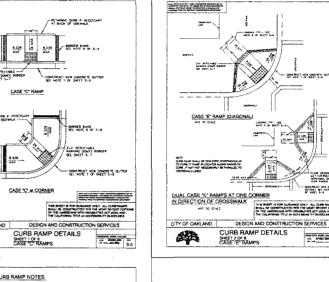
CURB RAMP DETAILS SHEET 5 OF 8 DETECTABLE WARNINGS

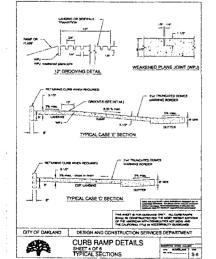
O\_DETECTABLE WARRING DETAIL

CITY OF OAKLAND









PROFILE

CITY OF OAKLAND DESIGN AND CONSTRUCTION SERVICES DEPARTMENT

CONCRETE

CURB AND GUTTER

TYPE "C"

TYPE "8"

TYPE "D"

F.== 8,



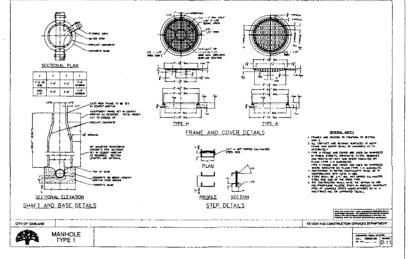
PX 15000xx

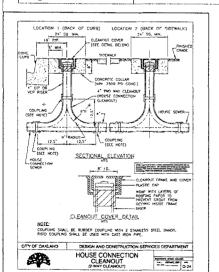


ABCHITECT bidd., Rp 128 carleton shrint bertolog, ca bi710 510,515,0167 show hitch its com









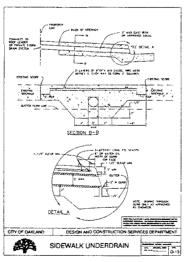
\*\* SEET FLOOR TO SLOPE TO GENOUT

SECTION A-A

TYPE "B" INLET

- Ut - CON

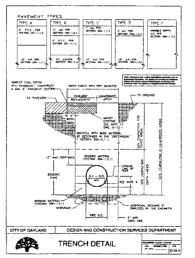
SECTION 8-8



STEP DETAILS

MALE REASON BANK AND CHOSE BANK OF CHARLE BANK OF PRICE CONSTRUCTION. THE CONTRACT IS SEEN AFTER THE LIKE ON THE PARTY OF THE P

GRAIE ELAN





temescal apartments tract 8185

project number 12001 part date: 00:28:15 regineer; hus scale: ps roled

permit submittal STANDARD DETAILS

# Exhibit C

## SUBDIVISION IMPROVEMENT AGREEMENT

4901 Broadway

Final Map No. 8185

# RECORDING REQUESTED BY AND WHEN RECORDED MAIL TO:

City of Oakland Public Works Department Dalziel Administration Building 250 Frank H. Ogawa Plaza – 4th Floor Oakland, CA 94612

Attention: City Engineer

This document is exempt from payment of a recording fee pursuant to California Government Code section 27383.

SPACE ABOVE FOR RECORDER'S USE

#### SUBDIVISION IMPROVEMENT AGREEMENT

#### **Deferred Construction of Public Infrastructure Improvements**

#### 4901 Broadway

## Final Map No. 8185

This SUBDIVISION IMPROVEMENT AGREEMENT ("Agreement"), dated as of \_\_\_\_\_\_\_\_, 2015 ("Effective Date"), is entered into by and between the City of Oakland, a California municipal corporation ("CITY"), and SRM Development LLC, a California limited liability company (no. 201515910070) ("SUBDIVIDER"), with reference to the following facts and circumstances:

#### RECITALS

- A. SUBDIVIDER is the owner in fee title and subdivider of nine (9) lots located within the corporate limits of the CITY, which are identified by the Alameda County Assessor as parcel numbers 013-1136-010, 013-1136-021, 013-1136-022-01, 013-1136-004-02, 013-1136-005-05, 013-1136-008-04, 013-1136-009-02, 013-1136-022-01, and 013-1136-012, and by the CITY as 4901 Broadway.
- B. SUBDIVIDER has presented a proposed Final Map to the City, identified as Final Map No. 8185, which proposes a subdivision of previously subdivided lots of this platted land into five (5) developable lots ("Final Map").
- C. As a condition precedent to the CITY's approval of the proposed Final Map, the CITY requires the construction of public infrastructure improvements off-site in the CITY right-of-way that customarily include, but are not limited to, grading, paving, striping and lettering, curbs, gutters and sidewalks, trees, landscaping and irrigation, retaining walls, storm drains and sanitary sewers, street name and public transportation signs, survey monuments, electricity, communication, water, and natural gas utility mains and branch

piping and wiring, fire hydrants, street light electroliers, traffic control and curb parking signs, signals and meters, and all appurtenances thereto ("Public Infrastructure Improvements").

- D. SUBDIVIDER has asked the CITY and local public utility companies to accept the permanent maintenance of the required Public Infrastructure Improvements shown on the construction plans accompanying permit number PX1500014 and included in *Exhibit A*, attached hereto and incorporated herein.
- E. Construction of the required Public Infrastructure Improvements, however, has not commenced nor has it been accepted by the CITY. Consequently and in consideration of the approval of the proposed Parcel Map and acceptance of the irrevocable offers of dedication of public right-of-way and easements and acceptance of the permanent maintenance of the required Public Infrastructure Improvements, the parties desire to establish an Agreement binding the SUBDIVIDER to complete the required improvements pursuant to the terms and conditions set forth herein.

#### **AGREEMENT**

**ACCORDINGLY,** for good and valuable consideration, the receipt and adequacy of which are hereby acknowledged, the CITY and SUBDIVIDER agree as follows:

## 1. Approval of Final Map No. 8185

Approval of Final Map No. 8185 by the CITY shall be conditioned upon recordation of this Agreement with the Alameda County Recorder, as well as SUBDIVIDER's satisfactory performance of its obligations specified in this Agreement, as determined by the CITY.

## 2. Construction of Public Infrastructure Improvements

SUBDIVIDER shall construct all required off-site and on-site Public Infrastructure Improvements in strict accordance with all permits, specifications, plans and applicable CITY standards and performance criteria as specified in *Exhibit A* and set forth below in Section 3, Special Conditions.

#### 3. Special Conditions

SUBDIVIDER shall comply with the special conditions as follows:

- A. The Public Infrastructure Improvements shall conform to the performance criteria specified in Oakland Municipal Code Chapter 16.16 Design Standards and in Standard Details for Public Works Construction and Standard Specifications for Public Works Construction, current editions.
- **B.** The time duration for the completion of required Public Infrastructure Improvements, as set forth in Section 4 below, shall include allowance for construction workday delays attributable to consecutive and intermittent inclement weather, as has been recorded by the United States Weather Bureau for the CITY and surrounding area and seasonally averaged

for the previous ten years.

- C. Hours, days, and months of operation and control of public nuisance conditions for the construction of required Public Infrastructure Improvements shall conform to the requirements of all CITY Conditions of Approval for the project and the Oakland Municipal Code, including section 15.04.780 and subsections 3304.6 and 3304.11. No work shall be performed on Saturdays or Sundays or holidays nor commence before 8:00 am local time nor be performed after 5:00 pm local time without the written authorization of the City Engineer.
- **D.** Performance standards for the construction of required public infrastructure improvements shall comply with the requirements of Oakland Municipal Code chapter 17.120 and with regional, state, and federal regulations for "Best Management Practices" for erosion and sedimentation control, including a California Construction General Permit with a Storm Water Pollution Prevention Plan (SWPPP "C6") provided by a Qualified SWPPP Developer (QSD) and monitored by a Qualified SWPPP Practitioner (QSP).
- E. In order to safeguard life, public and private property, and to ensure that the work will be carried out in an orderly manner in conformance with all regulations and without creating a public nuisance, the City Engineer may add to, remove, or change these Special Conditions from time to time during the duration of the permit as he or she deems reasonably necessary.

## 4. <u>Completion of Public Infrastructure Improvements</u>

- A. All construction of required Public Infrastructure Improvements shall be completed by SUBDIVIDER within one (1) year of the Effective Date of this Agreement, except those required improvements for which another completion date is stated in *Exhibit A* or set forth above in Section 3, Special Conditions. Construction shall not be deemed complete until the public infrastructure permit has received a final inspection sign-off by the city inspector, an unconditional Letter of Completion, signed and stamped by the SUBDIVIDER's engineer, has been received by the CITY, and an unconditional Letter of Completion has been issued by the City Engineer.
- **B.** The City Engineer may extend the time for completion of the required public infrastructure improvements upon demonstration of good cause. The City Engineer shall be the sole and final judge as to whether or not good cause has been shown to entitle SUBDIVIDER to an extension under this Section 4B.
- C. An extension may be granted without notice to SUBDIVIDER's surety, and extensions so granted shall not relieve the surety's liability on any of the bonds required by this Agreement.
- **D**. In the event that an extension is granted, SUBDIVIDER agrees to promptly extend the term of all surety bonds securing its performance under this Agreement, and/or provide additional bonds or other surety acceptable to the CITY. All such bonds and/or other surety are subject to review and approval by the City Attorney for legal sufficiency, and if no bonds or other surety acceptable to the City Attorney are provided to secure SUBDIVIDER's performance, the extension shall be void.

## 5. Acceptance of Dedications and Ownership of Public Infrastructure Improvements

Upon final approval of the public infrastructure improvement permit and unconditional issuance of a Certificate of Completion, and all improvements required by this Agreement shall become the sole property of the CITY. The CITY will subsequently accept the permanent maintenance of these improvements as set forth below in Sections 7, Maintenance of Public Infrastructure Improvements, and 8, Guarantee of Workmanship and Warranty of Equipment, Materials, and Expertise.

#### 6. Responsibility for Dedications and Public Infrastructure Improvements

Until the Certificate of Completion is unconditionally issued, SUBDIVIDER shall give good and adequate warning to the public of each and every defective or dangerous condition existing or arising within all public right-of-way and public easements offered for dedication and shall adequately protect the public from said unsafe conditions. Warning to and protection of the public shall remain the sole responsibility and expense of SUBDIVIDER until such time as the Certificate of Completion is unconditionally issued.

### 7. Maintenance of Public Infrastructure Improvements

Until one (1) year has elapsed following unconditional issuance of the Certificate of Completion, SUBDIVIDER shall maintain the construction of the required public infrastructure improvements and shall immediately perform or cause to be performed at its sole expense all necessary repairs, replacements, additions, or other corrective actions.

## 8. Guarantee of Workmanship and Warranty of Equipment, Materials, and Expertise

Until one (1) year has elapsed following the unconditional issuance of the Certificate of Completion, SUBDIVIDER warrants that the required public infrastructure improvements, including the equipment and materials provided for the required improvements, are and will be free from defects and guarantees that the construction of the required improvements is and will be free from deficiencies and that the required improvements will perform satisfactorily in accordance with the specifications, plans and applicable CITY standards and performance criteria as specified in *Exhibit A* and set forth above in Section 3, Special Conditions. SUBDIVIDER further warrants that its design professionals are competent, that their analyses are adequate, and that their designs will meet or exceed the applicable CITY standards and performance criteria as specified in *Exhibit A* and set forth above in Section 3, Special Conditions.

If at any time before the expiration of the guarantee and warranty period specified herein said designs prove to be inadequate in any respect, as determined by the City Engineer, SUBDIVIDER shall make changes at its sole expense necessary to assure conformance with said standards and criteria.

#### 9. Inspection of Construction

Inspection of the construction and equipment and materials, or approval of the construction and equipment and materials inspected, or statement by any officer, agent, or employee of the CITY

indicating the construction and equipment and materials, or any part thereof, comply with the requirements and conditions of this Agreement, or acceptance of the whole or any part of the construction and materials, or payments thereof, or any combinations, or any combination, or all of these acts shall not relieve SUBDIVIDER of its obligation to fulfill this Agreement as prescribed herein; nor shall the CITY be thereby estopped from bringing any action for damages arising from the failure of SUBDIVIDER to comply with any of the requirements and conditions of this Agreement.

## 10. Payment of Fees and Penalties and Accrued Interest

Prior to issuance of the Certificate of Completion and prior to acceptance by the CITY of the onsite and off-site required public infrastructure improvements for permanent maintenance, SUBDIVIDER shall pay all fees and penalties and accrued interest to the CITY and other Public Agencies that remain unpaid. Interest on amounts owed to the CITY shall accrue at the rates set forth in its Master Fee Schedule and from the date that the fees and penalties are assessed and shall continue until full payment is received, whether or not any conditions of this Agreement are extended or modified.

#### 11. Reversion to Acreage

If SUBDIVIDER fails to perform its obligations under this Agreement, SUBDIVIDER consents to the reversion to acreage of the land which is the subject of this Agreement pursuant to Government Code section 66499.16 and to bear all applicable costs.

#### 12. Property Acquisition

If SUBDIVIDER is unable to acquire property required for the construction of required improvements, SUBDIVIDER agrees to execute the standard CITY Contract for Real Property Acquisition to provide for acquisition through eminent domain.

## 13. Security

SUBDIVIDER shall present to the CITY surety bonds, in a form satisfactory to the City Attorney, issued by a corporate surety authorized to issue said security in the State of California as follows:

- **A**. Before execution of this Agreement, the following securities shall be presented:
- 1. Faithful Performance Bond in a face amount not less than Two Hundred Sixty Five thousand Dollars (\$265,000), which is the full amount (one-hundred percent) of the City Engineer's total estimated cost for constructing the required on-site and off-site public infrastructure improvements, to secure faithful performance of this Agreement by SUBDIVIDER; and
- 2. Labor and Materials Bond in a face amount not less than One Hundred Thirty Two Thousand and Five Hundred Dollars (\$132,500), which is one-half (fifty percent) of the full amount of the City Engineer's total estimated cost for constructing the required on-site and off-site public infrastructure improvements, to secure payment by SUBDIVIDER to its

contractor, subcontractors, laborers and material suppliers furnishing supervision, labor, materials and equipment engaged in the construction pursuant to this Agreement, and further to secure payment as required by the Unemployment Insurance Act.

The Faithful Performance Bond and the Labor and Materials Bond shall not be limited in duration nor stipulate a date of expiration and shall remain in effect until the unconditional issuance of the Certificate of Completion of the required public infrastructure improvements.

**B**. Before final approval of the public infrastructure permit, the following security shall be presented:

Maintenance Bond in a face amount not less than Sixty Six Thousand and Two Hundred Fifty (\$66,250), which is one-quarter (twenty-five percent) of the full amount of the City Engineer's total estimated cost for constructing the required on-site and off-site public infrastructure improvements, to secure faithful performance of Sections 7, Maintenance of Public Infrastructure Improvements, and 8, Guarantee of Workmanship and Warranty of Equipment, Materials, and Expertise, above. This Maintenance Bond shall remain in effect for not less than one year after the date of the unconditional issuance of the Certificate of Completion of the required public infrastructure improvements.

- C. Pursuant to Government Code section 66499.4, the obligation guaranteed by each bond shall include costs and reasonable expenses and fees, including reasonable attorney fees and expert witness fees, incurred by the CITY in successfully enforcing said obligations and shall be in addition to the face amount of each bond.
- **D**. All such bonds and/or other surety are subject to review and approval by the City Attorney for legal sufficiency, and if no bonds or other surety acceptable to the City Attorney are provided, this Agreement shall be void.

#### 14. Alternative Security

In lieu of the bonds required above in Section 13, Security, alternative securities may be substituted by SUBDIVIDER in a form provided by Government Code Section 66499.3 and subject to review and approval by the City Attorney.

#### 15. Defense, Indemnity, and Hold Harmless

A. To the maximum extent permitted by law, SUBDIVIDER shall defend (with counsel acceptable to the CITY), hold harmless, and indemnify the CITY, the Oakland City Council, and its respective officials, officers, employees, agents, representatives, and volunteers from any and all liability, claims, demands, losses (direct or indirect), lawsuits, actions, causes of action, proceeding and judgments for injury and/or damages of any kind and nature whatsoever (including legal costs, attorneys' fees, expert witness or consultant fees, City Attorney or staff time, expenses or costs) (collectively called "Action") arising out of, related to or caused by performance of this Agreement, including without limitation the design, construction and/or maintenance (for a period of one year following unconditional issuance of the Certificate of Completion) of the required on-site and off-site public infrastructure improvements and regardless of responsibility for negligence. The CITY may elect, in its sole and absolute discretion, to

participate in the defense of said Action, and SUBDIVIDER shall reimburse the CITY for its reasonable legal costs and attorneys' fees. Not in limitation of the foregoing, SUBDIVIDER further agrees to defend and protect the CITY, the Oakland City Council, and its respective officials, officers, employees, agents, representatives, and volunteers from all liability or claims because of, or arising out of the use of any patent or patented articles in the construction of said improvements. SUBDIVIDER waives all claims and recourse against the CITY, including, without limitation, the right of contribution for loss or damage to persons or property, arising from, growing out of, or in any way connected with or incident to the work performed or failed to be performed under this Agreement. This Defense, Indemnity, and Hold Harmless section shall survive the termination of this Agreement.

**B**. Within ten (10) calendar days of the filing of any Action as specified in subsection A above, SUBDIVIDER shall execute a Joint Defense Letter Agreement with the CITY, acceptable to the City Attorney, which memorializes the above obligations. These obligations and the Joint Defense Letter of Agreement shall survive termination, extinguishment or invalidation of this Agreement. Failure to timely execute the Joint Defense Letter Agreement does not relieve SUBDIVIDER of any of the obligations contained in this Agreement or other requirements that may be imposed by the CITY.

### 16. Insurance Required

SUBDIVIDER shall procure and maintain for the duration of the Agreement sufficient insurance against claims for injuries to persons or damages to property that may arise from or in connection with the performance of the work hereunder by SUBDIVIDER and his agents, representatives, employees or subcontractors.

## A. Minimum Scope of Insurance

Coverage shall be at least as broad as:

- 1. Insurance Services Office Commercial General Liability coverage ("occurrence" form CG 0001).
- **2.** Insurance Services Office form number CA 0001 covering Automobile Liability, code 1 "any auto."
- **3**. Workers' Compensation insurance as required by the Labor Code of the State of California and Employers Liability insurance.

## B. Minimum Limits of Insurance

1. Commercial General Liability insurance, including but not limited to, Bodily Injury, Broad Form Property Damage, Contractual Liability, Operations, Products and Completed Operations, Owners and Contractors Protective Liability, and/or XCU coverage, when applicable, with limits not less than \$2,000,000.00 combined single limit per occurrence for bodily damage, personal injury and property damage. The limits of insurance shall apply separately to this project or location. The policy shall contain a severability of interest clause or cross liability clause or the equivalent thereof.

- 2. Automobile Liability with limits not less than \$2,000,000.00 combined single limit per accident for bodily injury and property damage.
- 3. Worker's Compensation insurance as required by the laws of the State of California with limits not less than \$1,000,000.00. Statutory coverage may include Employers Liability coverage. SUBDIVIDER certifies that he/she is aware of the provisions of section 3700 of the California Labor Code, which requires every employer to provide Workers' Compensation coverage, or to undertake self-insurance in accordance with the provisions of that Code. SUBDIVIDER shall comply with the provisions of section 3700 of the California Labor Code before commencing performance of the work under this Agreement and thereafter as required by that code.
- 4. **Professional Liability/Errors/Omissions** insurance with limits not less than \$1,000,000.00.
- 5. Builders' Risk/Course of Construction insurance covering all risks of loss with limits not less than the completed value of the project with no coinsurance penalty provisions. The CITY shall be named as loss payee under this policy. The insurer shall waive all rights of subrogation against the CITY.

#### C. Deductibles and Self-Insured Retentions

Any deductibles or self-insured retentions must be declared to and approved by the CITY. At the option of the CITY, either:

- 1. the insurer shall reduce or eliminate such deductibles or self-insured retentions with respect to the CITY, the Oakland City Council, and its respective officials, officers, employees, agents, representatives, and volunteers; or
- **2.** SUBDIVIDER shall procure a bond guaranteeing payment of losses and related investigations, claim administration and defense expenses.

#### D. Other Insurance Provisions

The general and automobile liability policies shall contain, or be endorsed to contain, the following provisions:

1. The CITY, the Oakland City Council, and its respective officials, officers, employees, agents, representatives, and volunteers are to be covered as additional insured as respects: liability arising out of activities performed by or on behalf of SUBDIVIDER, products and completed operations of SUBDIVIDER; premises owned, occupied or used by SUBDIVIDER, or automobiles owned, leased, hired or borrowed by SUBDIVIDER. The coverage shall contain no special limitations on the scope of protection afforded to the CITY, the Oakland City Council, and its respective officials, officers, employees, agents, representatives, and volunteers.

- 2. SUBDIVIDER's insurance coverage shall be primary insurance as respects the CITY, the Oakland City Council, and its respective officials, officers, employees, agents, representatives, and volunteers. Any insurance or self-insurance maintained by the CITY, the Oakland City Council, and its respective officials, officers, employees, agents, representatives, and volunteers shall be excess of SUBDIVIDER's insurance and shall not contribute with it.
- 3. Any failure to comply with reporting provisions of the policies required by this clause, including breaches of warranties, shall not affect coverage provided to the CITY, the Oakland City Council, and its respective officials, officers, employees, agents, representatives, and volunteers.
- 4. SUBDIVIDER's insurance shall apply separately to each insured against whom claim is made or suit is brought, except with respect to the limits of the insurer's liability.
- 5. The insurer shall agree to waive all rights of subrogation against the CITY, the Oakland City Council, and its respective officials, officers, employees, agents, representatives, and volunteers for losses arising from work performed by SUBDIVIDER for the CITY.
- 6. Each insurance policy required by this clause shall be endorsed to state that coverage shall not be canceled, except for non-payment of premium, by either party, except after thirty (30) days prior written notice by certified mail, return receipt required, has been given to the CITY. In the event the policy is canceled for non-payment of premium, ten (10) days prior written notice, as stated above, will be given.

### E. Acceptability of Insurers

If the insurance company providing coverage is licensed to do business in the State of California, the company shall have an A.M. Best rating of not less than A:VII. However, if the insurance company is not licensed to do business in California, the A.M. Best rating shall not be less than A+:X. The maximum A.M. Best rating is A++:XV.

## F. Verification of Coverage

SUBDIVIDER shall furnish the CITY with certificates of insurance and with original endorsements effecting coverage required by this clause. The certificates and endorsements for each insurance policy are to be signed by a person authorized by that insurer to bind coverage on its behalf. The Commercial General Liability endorsement shall be a form CG 20 10 (or proprietary equivalent), attached to this form. The Commercial Automobile Liability endorsement shall be a form CA 20 48, attached to this document. All certificates and endorsements are to be received and approved by the CITY before work commences. The CITY reserves the right to require complete, certified copies of all required insurance policies, at any time. A STATEMENT OF ADDITIONAL INSURED ENDORSEMENT ON THE ACORD INSURANCE CERTIFICATE FORM IS INSUFFICIENT AND WILL BE REJECTED AS PROOF OF THE ADDITIONAL INSURED REQUIREMENT.

#### G. Subcontractors

SUBDIVIDER shall include all subcontractors as insured under its policies or shall furnish separate certificates and endorsements for each subcontractor. All coverage for subcontractors shall be subject to all of the requirements stated herein.

## 17. Participation in Benefit Districts

SUBDIVIDER shall participate in all Benefit Districts formed by the CITY prior to the execution of this Agreement and shall pay the prorated fee due the CITY under the terms of Benefit District or Districts as applied to the real property covered by this Agreement.

## 18. Actions to Enforce

If any action at law or in equity, including an action for declaratory relief, is brought to enforce or interpret the provisions of this Agreement, the prevailing party shall be entitled to costs and reasonable expenses and fees, including reasonable attorneys' fees and expert witness fees, in addition to any other relief to which they may be entitled.

## 19. Beneficiaries, Heirs, Assigns, and Successors In Interest

This Agreement pertains to and runs with the real property included within Final Map No. 8185, which land is expressly agreed to benefit from the privileges granted to SUBDIVIDER under this Agreement, and binds the beneficiaries, heirs, assigns, and successors in interest of SUBDIVIDER.

## 20. Attachments

The following documents are incorporated into this Agreement by reference:

CITY Permits:	Public Infrastructure – PX1500014
	Planning – PLN14248, PUDF06
	Creek Protection – N/A
	Building – B1502747
	Grading – N/A
	Encroachment – ENM15159

CITY Resolution	n:
Subdivision: F	inal Map No. 8185
City Engineer's	Estimate of the Cost of Improvements
Insurer: Surety:	

## 21. Constructive Notice

This Agreement shall be filed for recordation in the Official Records of Alameda County within five (5) calendar days following execution by the CITY.

## 22. Effective Date

This Agreement shall be effective on the Effective Date.

## 22. Miscellaneous

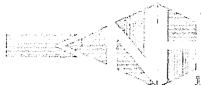
- A. Counterparts. This Agreement may be executed in any number of counterparts (including by fax, PDF or other electronic means), each of which shall be deemed an original, but all of which shall constitute one and the same instrument.
- **B.** Governing Law; Venue. This Agreement shall be governed by and construed in accordance with the laws of the State of California. The parties agree that all actions or proceedings arising directly or indirectly under this Agreement shall be litigated in courts within the County of Alameda, State of California.
- C. Integration. This Agreement contains the entire agreement between the parties with respect to the subject matter of this Agreement. Any prior correspondence, memoranda, agreements, warranties or representations relating to such subject matter are superseded in total by this Agreement. No prior drafts of this Agreement or changes from those drafts to the executed version of this Agreement shall be introduced as evidence in any litigation or other dispute resolution proceeding by either party or any other person, and no court or other body shall consider those drafts in interpreting this Agreement.
- **D. Further Assurances.** The CITY and SUBDIVIDER shall execute and deliver all documents, amendments, agreements and instruments reasonably necessary or reasonably required in furtherance of this Agreement.

[ REMAINDER OF PAGE INTENTIONALLY LEFT BLANK ]

## Agreement to be duly executed on its behalf as of the Effective Date. Authorized by City Resolution No. **CITY**: C.M.S., adopted \_\_\_\_\_ CITY OF OAKLAND, a municipal corporation APPROVED AS TO FORM: By: Michael J. Neary, P.E. OFFICE OF THE CITY ATTORNEY Assistant Director/City Engineer **SUBDIVIDER\*:** SRM Development, LLC, a California limited liability company By: \_\_\_\_\_ Name: Title:

IN WITNESS WHEREOF, the CITY and SUBDIVIDER have each caused this

\*Notarized acknowledgment required.



## HUMANN COMPANY INC

engineering - surveying 1021 Brown Ave. Lafayette. Ca 94549 PH (925)283-5000 FAX (925)283-3578

ITEM	DESCRIPTION	QUANTITY		UNIT PRICE	COST
17	Signage and Striping	1	LS	2,000.00	2,000.00
18	Landscaping	1	LS	5,000.00	5,000.00
19	Street Trees	19 subtotal	EA	500.00	9,500.00 <b>240,170.00</b>
		10%		Engineering	24,017.00
		Grand Total			264,187.00
		Estimated Tota	ı .		265,000.00

