Introduced by

FILED OFFICE OF THE CITY CLERK OAKLAND

2014 JUL -2 PM 12: 17

Councilmember

Approved as to Form and Legality Office of the City Attorney

# OAKLAND CITY COUNCIL Resolution No. 85091 C.M.S.

### A RESOLUTION CONDITIONALLY APPROVING A FINAL MAP FOR TRACT NO. 8138 LOCATED AT 2301-2345 BROADWAY, 421 24<sup>TH</sup> STREET, 2300-2350 VALLEY STREET AND 2380-2396 VALLEY STREET FOR A SEVEN LOT SUBDIVISION FOR THE HIVE DEVELOPMENT GROUP, LLC

WHEREAS, The Hive Development Group, LLC, a California limited liability company (no. 201307810317) ("Subdivider"), is the developer of a mixed use project and the subdivider of five (5) parcels identified by the Alameda County Assessor as 008-0739-002, 008-0739-004, 008-0739-005, 008-0739-006, and 008-0739-007, and by the Alameda County Clerk-Recorder as Tract No. 8138, and by the City of Oakland as 2301-2345 Broadway, 421 24<sup>th</sup> Street, 2300-2350 Valley Street and 2380-2396 Valley Street; and

WHEREAS, the Subdivider has acquired by purchase for valuable consideration the real property comprising Tract No. 8138 through grant deeds, series no. 2013106468 and 2103106472, recorded March 22, 2013, and grant deed, series no. 2013279668, recorded August 15, 2013, by the Alameda County Clerk-Recorder; and

WHEREAS, said five parcels are comprised of a re-subdivision of Lots 1 & 3 in Certification for Parcel Map Waiver, series no. 2013-156650, New Lot 2 & New Lot 4 described in Certification for Parcel Map Waiver, series no. 2014-045516, and "Parcel B" of the Lands described in grant deed, series no. 2013-106468; and

WHEREAS, the Subdivider applied to the City of Oakland for a Vesting Tentative Tract Map (VTTM 8138) to subdivide said platted land, which proposed:

- the subdivision of five (5) lots and the establishment through a Final Map of seven (7) lots comprising Tract No. 8138 for future construction of commercial space and 105 residential condominiums by private purchasers; and
- the irrevocable offer of dedication to the City of Oakland of a new emergency vehicle access easement; and

WHEREAS, on August 28, 2013, the City Planning Commission approved the Vesting Tentative Tract Map No. 8138, Addendum #3 to the Broadway-West Grand Environmental Impact Report (ER 030022), and revisions to land use entitlements (PUD03552 and

PUDF03553) and other approvals for the project, subject to various conditions of approval, including the Standard Conditions of Approval and Mitigation Monitoring and Reporting Program ("SCAMMRP"); and

WHEREAS, the City Engineer of the City of Oakland has determined that

- the Final Map for Tract No. 8138, described schematically in *Exhibit A* attached hereto and incorporated herein, and delineated diagrammatically in *Exhibit B* attached hereto and incorporated herein, is substantially the same as the Vesting Tentative Tract Map approved by the City Planning Commission; and
- the Final Map for Tract No. 8138 complies in all manners with the provisions of California Government Code sections 66410 et seq. (Subdivision Map Act), and the City of Oakland's local subdivision ordinance (Oakland Municipal Code, Title 16 - Subdivisions); and

WHEREAS, pursuant to California Business and Professions Code section 6731, the City Surveyor has determined that the Final Map is technically correct and accurately delineates the proposed metes and bounds of the property boundaries separating the proposed seven (7) lots and the proposed dedicated emergency vehicle access easement, the limits of which have been established by a field boundary survey performed by a competent surveyor, who is licensed by the State of California to practice land surveying, and can be re-established from the monuments, property corners, radii, bearings, and distances shown on the Final Map for Tract No. 8138; and

WHEREAS, the Subdivider has employed a competent design professional, who is licensed by the State of California to practice civil engineering, to prepare plans and specifications for the construction of required surface and subsurface public infrastructure improvements within the proposed on-site emergency vehicle access easement; and

WHEREAS, the City Engineer has approved infrastructure permit no. PX1300111 and the Subdivider's plans and specifications for construction of the required public infrastructure improvements, attached hereto as *Exhibit C* and incorporated herein; and

WHEREAS, through a separate companion Resolution, staff is seeking authorization to enter into a Subdivision Improvement Agreement pursuant to Government Code section 66462 and Municipal Code section 16.20.100, as a condition precedent to approval of the Final Map for Tract No. 8138 to assure the timely construction, unconditional warrantee, and prescribed maintenance of all required public infrastructure improvements; and

WHEREAS, in accordance with Government Code section 66499 and Oakland Municipal Code section 16.20.100, and as required in the Subdivision Improvement Agreement, the Subdivider has deposited adequate security in the form of a performance bond and a labor and materials bond to secure the Subdivider's performance of the deferred public infrastructure improvements identified in the Subdivision Improvement Agreement; and

WHEREAS, the City's approval of a final subdivision map is a ministerial action that is exempt from the requirements of CEQA pursuant to Public Resources Code section 21080(b)(1) and CEQA Guidelines section 15268; now, therefore, be it

**RESOLVED**: That the Final Map for Tract No. 8138 conforms to all the requirements in Government Code sections 66410 et seq. (Subdivision Map Act) and Title 16 of the Oakland Municipal Code and is hereby conditionally approved; and be it

**FURTHER RESOLVED**: That the dedication of a new emergency vehicle access easement as delineated on the Final Map is hereby conditionally accepted; and be it

**FURTHER RESOLVED**: That the approval of the Final Map and the acceptance of said dedication are conditioned upon completion to the satisfaction of the City Engineer of public infrastructure improvements as described in *Exhibit C* and required by the Subdivision Improvement Agreement; and be it

**FURTHER RESOLVED**: That the Subdivider shall be responsible until the expiration of the warrantee period as set forth in *Exhibit C* for the installation, maintenance, repair, and removal of all infrastructure improvements within said emergency vehicle access easement as delineated on the Final Map, including but not limited to roadway pavement, sidewalks, curbs, gutters, trees and landscaping, irrigation, electrical lighting, sanitary sewer piping, and storm water piping, but excepting from said responsibility infrastructure improvements that are otherwise regulated by California Public Utilities Commission; and be it

**FURTHER RESOLVED:** That the hereinabove conditions shall be binding upon the Subdivider and its successors or assigns, affiliated companies or corporations, parent companies or corporations, or partners; and be it

**FURTHER RESOLVED**: That the successive owners, both individually as purchasers of real property and collectively as a homeowners association, of said lots as delineated on the Final Map shall be responsible for the maintenance in perpetuity of all infrastructure improvements within said emergency vehicle access easement, excepting from said responsibility infrastructure improvements that are otherwise regulated by California Public Utilities Commission; and be it

**FURTHER RESOLVED**: That failure by the Subdivider to comply in all aspects with the Subdivision Improvement Agreement shall void approval of the Final Map and void acceptance of said dedication of an emergency vehicle access easement and shall revert the original parcels comprising Tract No. 8138 to acreage; and be it

**FURTHER RESOLVED**: That the City Engineer is hereby authorized to endorse the Final Map for Tract No. 8138; and be it

**FURTHER RESOLVED**: That the City Clerk of the City of Oakland is hereby authorized to endorse the Final Map for Tract No. 8138, upon its execution by the City Engineer; and be it

**FURTHER RESOLVED**: That the City Engineer is hereby authorized to cause the fully executed Final Map for Tract No. 8138 to be filed with the Alameda County Clerk-Recorder for recordation; and be it

**FURTHER RESOLVED**: That this Resolution shall be effective upon its adoption by sufficient affirmative votes of the elected members of Council of the City of Oakland, as provided in the Charter of the City of Oakland.

IN COUNCIL, OAKLAND, CALIFORNIA, JUL 15 2014

PASSED BY THE FOLLOWING VOTE:

AYES - BROOKS, GALLO, KALB, KAPLAN, GIBSON McELHANEY, REID, SCHAAF, AND PRESIDENT KERNIGHAN  $-\infty$ 

NOES - Ø ABSENT - Ø ABSTENTION -Ø

for ATTEST:

City Clerk and Clerk of the Council of the City of Oakland, California

#### OWNER'S STATEMENT

WINCER 5 STATE THAT WE ARE THE OWNERS OF, OR HAVE SOME RIGHT, TITLE OR INTEREST IN AND TO THE REAL PROPERTY INCLUDED WITHIN THE SUBDIVISION SHOWN ON THE MAP; THAT WE ARE THE ONLY PERSONS WHOSE CONSENT IS NECESSARY TO PASS A CLEAR TITLE TO SAID REAL PROPERTY; AND THAT WE HEREBY CONSENT TO THE MAKING OF SAID MAP AND SUBDIVISION AS WITHIN THE DISTINCTIVE BORDER LINE.

WE ALSO HEREBY DEDICATE TO PUBLIC USE AN EASEMENT FOR EMERGENCY VEHICLE ACCESS DESIGNATED HEREON AS "E.V.A.E." (EMERGENCY VEHICLE ACCESS EASEMENT). SAID E.V.A.E. IS TO BE KEPT OPEN AND FREE OF PARKED VEHICLES, BUILDINGS AND STRUCTURES OF ANY KIND (WHETHER SUCH STRUCTURES BE PERMANENT OR TEMPORARY IN NATURE, AND WHETHER OR NOT SAID STRUCTURES REQUIRE A BUILDING PERMIT), THE CITY OF OAKLAND IS AN INTENDED THIRD PARTY BENEFICIARY OF THIS EASEMENT WITH THE RIGHT TO ENFORCE THE RIGHTS AND OBLIGATIONS SET FORTH HEREIN AT ITS SOLE DISCRETION.


WE ALSO HEREBY RESERVE A BLANKET NO-BUILD EASEMENT OVER ALL OF LOT E AND A 20' NO-BUILD EASEMENT OVER A PORTION OF LOT A, AS SHOWN HEREON, IN ORDER TO ENSURE THE REQUIRED SEPARATION BETWEEN IMPROVEMENTS.

AS OWNER: HIVE DEVELOPMENT GROUP, LLC, A CALIFORNIA LIMITED LIABILITY COMPANY



#### BENEFICIARY'S STATEMENT

WE CITY NATIONAL BANK, A NATIONAL BANKING ASSOCIATION (TOGETHER WITH ITS SUCCESSORS AND ASSIGNS, AS BEREFICARY UNDER THOSE CERTAIN FEEDS OF TRUST RECORDED AS DOCUMENT NUMBER 2013/76/15, DOCUMENT NUMBER 2013/76/21, DOCUMENT NUMBER 2014049605, AND DOCUMENT NUMBER 2014139345, OFFICIAL RECORDS OF ALAMEDA COUNTY, ENCLMMERING THE LAND HEREIN SHOWN, CONSENT TO THE MAKING AND FILING OF THIS WAP. BY: WWW.R.Mary



#### SURVEYOR'S STATEMENT

SURVETUR'S STATEMENT THIS MAP WAS PREPARED BY ME OR UNDER MY DIRECTION AND IS BASED UPON A FIELD SURVEY IN CONFORMANCE WITH THE REQUIREMENTS OF THE SUBDIVISION MAP ACT AND LOAL ORDINANCE AT THE REQUEST OF HIVE DEVELOPMENT GROUP IN NOVEMBER 2013. I HEREBY STATE THAT ALL THE MONUMENTS ARE OF THE CHARACTER AND OCCUPY THE POSITIONS INDICATED OR THAT THEY WILL BE SET IN THOSE POSITIONS BEFORE NOVEMBER 2015, AND THAT THE MONUMENTS ARE, OR WILL BE, SUFFICIENT TO ENABLE THE SURVEY TO BE RETRACED, AND THAT THIS FINAL, MAP SUBSTANTIALLY CONFORMS TO THE APPROVED OR CONDITIONALLY APPROVED TENTATIVE MAP.



#### CITY SURVEYOR'S STATEMENT

I, GLBERT E. HAYES, GITY SURVEYOR, HAVING BEEN AUTHORIZED TO PERFORM THE FUNCTIONS OF THE CITY SURVEYOR OF THE CITY OF OAKLAND, COUNTY OF ALAMEDA, STATE OF CALIFORNIA, DO HEREBY CERTIFY THAT I HAVE EXAMINED THE HEREIN EMBODIED FINAL MAP ENTITLED "TRACT MAP NO. 8138. CITY OF DAKLAND, COUNTY OF ALAMEDA, STATE OF CALIFORNIA", I AM SATISFIED THAT THIS FINAL MAP IS TECHNICALLY CORRECT.

DATE

IT WITNESS WHEREOF, I HAVE HEREUNTO SET MY HAND THIS





#### CITY CLERK'S STATEMENT STATE OF CALIFORNIA COUNTY OF ALAMEDA

I, LATONDA D. SIMMONS, CITY CLERK AND CLERK OF THE CITY COUNCIL OF THE CITY OF OAKLAND, STATE OF CALIFORNIA, DO HEREBY CERTIFY THAT THE HEREIN EMBODIED MAP ENTITLED TRACT MAP NO. 8138" WAS PRESENTED TO THE COUNCIL OF THE CITY OF

OAKLAND AT A REGULAR MEETING HELD ON THE \_\_\_\_ OF 2014 AND

THAT SAID COUNCIL DID THEREUPON BY RESOLUTION NO. \_\_\_\_ APPROVE SAID

I HEREBY ACCEPT ON BEHALF OF THE CITY OF OAKLAND THE BLANKET NO BUILD EASEMENT OVER LOT E AND THE 20' NO BUILD EASEMENT ON LOT A. I ALSO HEREBY ACCEPT ON BEHALF OF THE CITY OF OAKLAND THE E.V.A.E. (EMERGENCY VEHICLE ACCESS EASEMENT) AS HEREIN DEDICATED IN ACCORDANCE WITH SECTION 16.24,130 OF THE OAKLAND MUNICIPAL CODE.

I FURTHER CERTIFY THAT ALL BONDS AS REQUIRED BY LAW TO ACCOMPANY THE WITHIN MAP HAVE BEEN APPROVED BY THE CITY COUNCIL OF OAKLAND AND FILED IN MY OFFICI

IN WITNESS WHEREOF I HAVE HEREUNTO SET MY HAND THIS \_\_\_\_ DAY OF \_ 2014

LATONDA D. SIMMONS CITY CLERK AND CLERK OF THE CITY COUNCIL, CITY OF OAKLAND, COUNT OF ALAMEDA, STATE OF CALIFORNIA

CLERK OF THE BOARD OF SUPERVISORS STATEMENT STATE OF CALIFORNIA COUNTY OF ALAMEDA

I, CHERYL PERKINS, ASSISTANT CLERK OF THE BOARD OF SUPERVISORS FOR OF ALAMEDA, STATE OF CALIFORNIA, DO HEREBY STATE, AS CHECK BELOW,

( ) AN APPROVED BOND HAS BEEN FILED WITH THE SUPERVISORS OF SAI

AND STATE IN THE AMOUNT OF \$\_ CONDITIONED FOR THE PAYMENT OF ALL TAXES AND SPECIAL ASSESS COLLECTED AS TAXES, APPROVED BY SAID LOCAL BOARD IN SAID AM

ALL TAXES AND SPECIAL ASSESSMENTS COLLECTED AS TAXES HAVE I CERTIFIED BY THE TREASURER-TAX COLLECTOR OF THE COUNTY OF ()

> ANIKA CAMPBELL-BELTON CLERK OF THE BOARD OF SUPERVISORS COUNTY OF ALAMEDA, STATE OF CALIFOR

BY:

IN WITNESS WHEREOF, I HAVE HEREUNTO SET MY HAND THIS \_ DAY

2014

N MY OFFICE.	FILED THIS	DAY OF	2014. AT M.	
	IN BOOK	OF	AT PAGES	100
	AT THE REQUEST O	F HIVE DEVELOPMENT GROUP.	LLC. PATRICK O'CONNELL COUNTY RECORDER	
			BY: DEPUTY COUNTY RECOR	OER
	FEE	SERIE		
	SHEET INDEX			
THE COUNTY THAT: D COUNTY MENTS OUNT.	SHEET 2 A SHEET 3 B SHEET 4 B	THE SHEET CKNOWLEDGEMENTS OUNDARY & EXISTING EASEME OUNDARY & PROPOSED EASEM RACT MAP FOR A MAXIMUM OF 105	NO. 8138	
BEEN PAID AS ALAMEDA.	BEING A RE-SUBDIVISION OF LOTS 1 & 3 DESCRIBED IN DN 2013-156650, NEW LOT 2 & NEW LOT 4 DESCRIBED IN DN 2014-045516, AND "PARCEL B" OF THE LANDS DESCRIBED IN DN 2013-106468, OFFICIAL RECORDS OF ALAMEDA COUNTY. CITY OF OAKLAND ALAMEDA COUNTY CALIFORNIA			
		JUNE 2	014	-
INIA		BKF " 25	F ENGINEERS 5 SHORELINE DRIVE, SUITE 200 REDWOOD CITY, CA 94065 (650) 482-6300	
1			s	HEET I OF 4

## EXHIBIT A (Page 1 of 4

#### CITY ENGINEER'S STATEMENT

MICHAEL J. NEARY, RCE No. 38547

CITY OF OAKLAND, ALAMEDA COUNTY

CITY OF OAKLAND, CALIFORNIA

RECORDER'S STATEMENT

DAY OF

CITY ENGINEER

STATE OF CALIFORNIA LICENSE EXPIRES 03/31/2015

I, MICHAEL J. NEARY, CITY ENGINEER, HAVING BEEN AUTHORIZED TO PERFORM THE FUNCTION OF THE CITY ENGINEER OF THE CITY OF DAKLAND, ALAMEDA COUNTY. CALIFORNIA, DO HEREBY CERTIFY THAT I HAVE EXAMINED THE HEREON EMBODIED FINAL MAP OF "TRACT MAP NO. 8138, CITY OF OAKLAND, COUNTY OF ALAMEDA, STATE OF CALIFORNIA": THAT THE SUBDIVISION SHOWN UPON SAID FINAL MAP IS SUBSTANTIALLY THE SAME AS THAT APPEARING ON THE TENTATIVE MAP AND ANY APPROVED ALTERATIONS THEREOF; THAT SAID FINAL MAP OF "TRACT MAP NO. 8138" COMPLIES WITH ALL PROVISIONS OF THE SUBDIVISION MAP ACT OF THE GOVERNMENT CODE AND THE LOCAL ORDINANCES APPLICABLE AT THE TIME OF THE TENTATIVE FINAL MAP.

3/31/1

CIVII

THIS MAP IS BASED ON A TENTATIVE TRACT MAP NO. 8138 APPROVED BY THE CITY PLANNING

DATE

AND

2014

IN WITNESS WHEREOF, I HAVE HEREUNTO SET MY HAND THIS 2014

SECRETARY OF PLANNING COMMISSION STATEMENT

COMMISSION OF THE CITY OF OAKLAND AT THEIR MEETING ON \_\_

SCOTT MILLER SECRETARY OF THE CITY PLANNING COMMISSION OF THE

WHEN RECORDED THIS MAP BECOMES DATED THIS \_\_\_\_\_ DAY OF \_\_

## OWNER'S ACKNOWLEDGMENT

COUNTY OF ALAMEDA

ON July 1\_ 2014, BEFORE ME, Kathy Kimura-Barnes. A NOTARY PUBLIC,

PERSONALLY APPEARED, MICHAEL CHIELMETTI, WHO PROVED TO ME ON THE BASIS OF SATISFACTORY EVIDENCE TO BE THE PERSON WHOSE NAME IS SUBSCRIBED TO THE WITHIN INSTRUMENT AND ACKNOWLEDGED TO ME THAT HE EVECUTED THE SAME IN HIS AUTHORIZED CAPACITY, AND THAT BY HIS SIGNATURE ON THE INSTRUMENT THE PERSON, OR THE ENTITY UPON BEHALF OF WHICH THE PERSON ACTED, EXECUTED THE INSTRUMENT.

I CERTIFY UNDER PENALTY OF PERJURY UNDER THE LAWS OF THE STATE OF CALIFORNIA THAT THE FOREGOING PARAGRAPH IS TRUE AND CORRECT.

WITNESS MY HAND:

NOTARYS SIGNATURE: Kathy Kumuna-Barne PRINTED NAME: Kathy Kumuna-Barnes PRINTED NAME: Kathy Kumuna-Barnes COMMISSION No.: 2012.191 COMMISSION No.: 2012.191 COMMISSION No.: 2012.191





BENEFICIARY'S ACKNOWLEDGMENT

STATE OF Alamoda California

COUNTY OF Alameda

ON July 2 2014, BEFORE ME, Cindy A LaRose & NOTARY PUBLIC,

PERSONALLY APPEARED <u>DENER MADE SUBJECT</u> ENDERCE TO BE THE PERSON(S) WHO PROVED TO ME ON THE BASIS OF SATISFACTORY EVIDENCE TO BE THE PERSON(S) WHOSE NAME(S) IS/ARE SUBSCRIBED TO THE WITHIN INSTRUMENT AND ACKNOWLEDGET TO ME THAT HE/SHE/THEY EXECUTED THE SAME IN HIS/HER/THER AUTHORIZED CAPACITY(ES). AND THAT BY HIS/HER/THEIR SIGNATURE(S) ON THE INSTRUMENT THE PERSON(S), OR THE ENTITY UPON BEHALF OF WHICH THE PERSON(S) ACTED, EXECUTED THE INSTRUMENT.

I CERTIFY UNDER PENALTY OF PERJURY UNDER THE LAWS OF THE STATE OF CALIFORNIA THAT THE FOREGOING PARAGRAPH IS TRUE AND CORRECT.

WITNESS MY HAND:

NOTARYS SIGNATURE: <u>Circle A. C. Circle A. C. Circle A. C. Circle A. C. Circle A. C. Constanting A. C. Construction Commission No.:</u> <u>1956909</u> COMMISSION No.: <u>1956909</u> COMMISSION NO.: <u>1956909</u>



#### SHEET INDEX

SHEET 1 TITLE SHEET SHEET 2 ACKNOWLEDGEMENTS SHEET 3 BOUNDARY & EXISTING EASEMENTS SHEET 4 BOUNDARY & PROPOSED EASEMENTS

TRACT MAP NO. 8138

FOR A MAXIMUM OF 105 CONDOMINIUM UNITS

BEING A RE-SUBDIVISION OF LOTS 1 & 3 DESCRIBED IN DN 2013-156650, NEW LOT 2 & NEW LOT 4 DESCRIBED IN DN 2014-045516, AND "PARCEL B" OF THE LANDS DESCRIBED IN DN 2013-106468, OFFICIAL RECORDS OF ALAMEDA COUNTY.

CITY OF OAKLAND ALAMEDA COUNTY CALIFORNIA

JUNE 2014

BKF BKF ENGINEERS 255 SHORELINE DRIVE, SUITE 200 REDWOOD CITY, CA 94055 (650) 482-4300

SHEET 2 OF 4

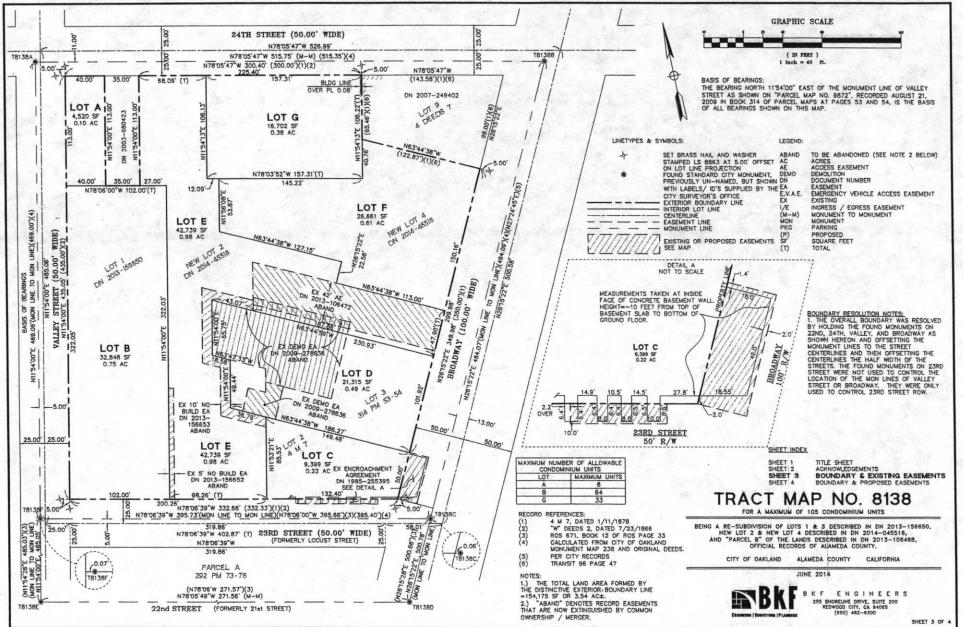


EXHIBIT A (Page 3 of

4

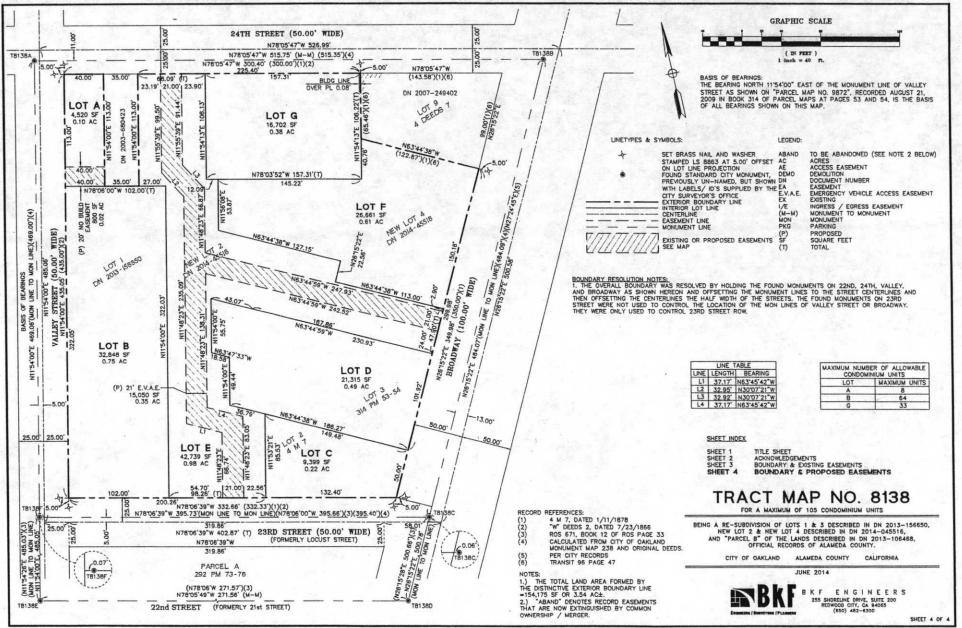
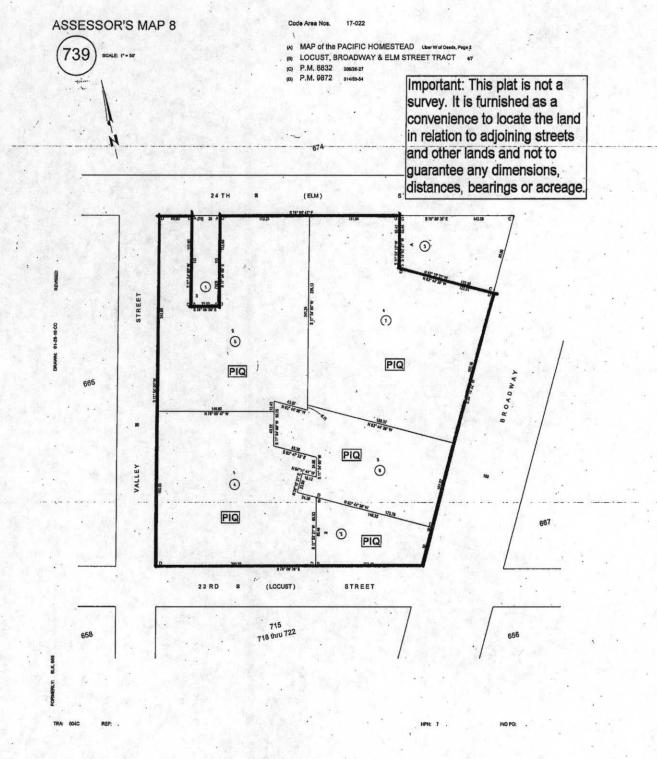
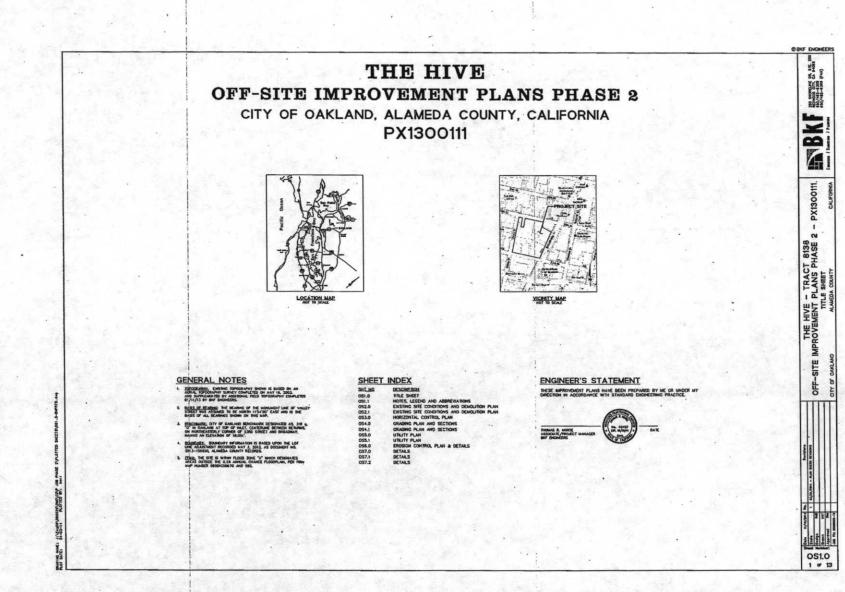


EXHIBIT A (Page 4 of 4)

## EXHIBIT B SCHEMATIC OF TRACT MAP NO. 8138





IMPROVEMENT PLAN COVER SHEET

EXHIBIT C