

AGENDA REPORT

TO:

DEANNA J. SANTANA CITY ADMINISTRATOR FROM: Fred Blackwell

SUBJECT: DDA at Foothill and Seminary

DATE: March 26, 2012

City Administrator
Approval

Date

4 16 12

COUNCIL DISTRICT: #6

RECOMMENDATION

Staff recommends that the City Council adopt the following legislation:

An Ordinance Authorizing A Disposition And Development Agreement With Sunfield Development, LLC, For The Sale Of Property At Foothill Boulevard And Seminary Avenue For \$6,000 For the Development of the Property As A Neighborhood Retail Shopping Center, And Allocating \$150,000 For Remediation of the Site.

EXECUTIVE SUMMARY

The City of Oakland owns eleven contiguous vacant parcels of land on the southwest comer of Foothill Boulevard and Seminary Avenue. Staff is requesting authorization to enter into a Disposition and Development Agreement (DDA) with Sunfield Development, LLC to sell the property for the development of a neighborhood commercial retail shopping center at a purchase price of \$6,000. The DDA will allow the developer to enter into lease agreements with tenants and pursue the development of the property in a timely manner. As part of the DDA authorization, staff is requesting an allocation of \$150,000 to cover the cost of remediating hazardous material contamination on the property.

The new development will generate financial benefits for the City from property taxes, business license taxes, sales taxes, and utility taxes. The project will bring in needed neighborhood retail, help to establish a strong sense of place which will strengthen additional retail demand, and generate both short- and long-term job opportunities for Oakland residents. The property lies at the heart of one of the retail nodes identified in the City-Wide Retail Strategy. This area is also targeted for major streetscape improvements along Foothill Boulevard and Seminary Avenue as well as proposed façade and tenant improvements, all of which will help to revitalize this very important neighborhood retail node. Finally, the development puts an underutilized property to productive economic use and acts as an economic catalyst for this commercial district.

Item:		
CED C	omn	nittee
April	24,	2012

The Central East Oakland area lacks neighborhood retail that provides for daily and general goods and services to the local community. This neighborhood commercial retail shopping center will provide a much needed pharmacy, wellness services, and other neighborhood retail services.

OUTCOME

Authorizing the City Administrator to enter into a Disposition and Development Agreement will allow the developer to move forward with the development of this vacant site and return the property to a productive economic use. This section of East Oakland lacks the basic goods and services needed by residents.

BACKGROUND/LEGISLATIVE HISTORY

The former Redevelopment Agency acquired a total of eleven contiguous parcels of land at the southwest comer of Foothill Boulevard and Seminary Avenue (see *Attachment A*). The property is located approximately six blocks south of Mills College with primary frontage on Foothill Boulevard, Seminary Avenue, and Bancroft Avenue. This effort has extended over a two and a half year period and resulted in the assembly of 1.69 acres (approx. 73,500 square feet) of land which is zoned Neighborhood Center 3. The size and configuration of the property will allow approximately 26,950 square feet of new neighborhood-serving retail uses with 73 off-street parking stalls. This area is also targeted for major streetscape improvements along Foothill Boulevard and Seminary Avenue as well as proposed façade and tenant improvements, all of which will help to revitalize this very important neighborhood retail node.

On September 4, 2009, a Notice of Development Opportunities (NODO) was issued to solicit development proposals for the property. The former Redevelopment Agency received three proposals and formed a selection committee for the purpose of reviewing the proposals and to conduct in-depth interviews with all three respondents. The committee evaluated the overall feasibility for each proposed project, which was based on multiple categories and ranked them accordingly.

Sunfield Development, LLC ranked first in the initial round of evaluations and its submittal of additional information further solidified the Agency's selection of its project. The Agency entered into an Exclusive Negotiating Agreement (ENA) period which allowed the developer to demonstrate financial capacity, financial feasibility, finalize project design, solidify cost estimates, solicit statements of interest from retail operators, and conduct applicable market feasibility studies for the retail components. In addition to performing these tasks, Sunfield utilized the ENA period to complete the California Environmental Quality Act (CEQA) review and was approved by the Planning Commission on October 19, 2011. The property was conveyed by the Redevelopment Agency to the City in January of this year.

Item:		
CED C	omi	nittee
April	24,	2012

Sunfield Development, LLC

Sunfield Development, LLC is a newly formed company. The company grew out of a team of real estate professionals, including the president, Sid Afshar, who has over 30 years of experience in real estate development and architectural design in California. The developer assembled a strong team with substantial experience and an excellent reputation for developing parking and retail projects, including International Parking Design (IPD), the Oakland-based firm Field Paoli Architects, and the Oakland-based contractor C. Overaa & Company.

The Project

The City's vacant property will be developed into a new neighborhood commercial retail center. The proposal includes two new buildings fronting on Foothill Boulevard with a surface parking lot in the rear along with one additional building pad in the middle of the parking lot and one fronting on Bancroft Avenue. The four buildings will include a total of 26,950 square feet of new commercial space and 73 off-street parking stalls. The buildings fronting on Foothill Boulevard would contain a mix of retail sales, food sales, and potentially a financial services activity (retail bank), with the larger retail building containing a drive-thru, but would not be permitted for a fast-food activity (see *Attachment B*).

ANALYSIS

Keyser Marston and Associates, Inc. (KMA) was retained to undertake a Section 33433 Report that was required as part of redevelopment law for the transfer of property. This includes an analysis of the estimated value of interest to be conveyed at the highest and best use permitted under the redevelopment plan and reuse value with the conditions, covenants, and development costs analyzed for the sale of the property. (With the demise of redevelopment and the transfer of the property to the City, a formal 33433 Report is no longer required; however the reuse appraisal is needed to establish the fair reuse value of the property to justify the terms of the City sale.)

KMA used the reuse value of the property to determine the sale price of the property to Sunfield. The reuse value is defined as the highest price in terms of cash or its equivalent which a property or development right is expected to bring for a specified use in a competitive open market, subject to the covenants, conditions, and restrictions imposed by the DDA. The proposed DDA outlines the terms of the Agreement (see *Attachment C*). KMA determined the reuse value of the property based on the anticipated development economics of the proposed project. The private investment supported by the anticipated income is compared with the estimated development costs. Based on the financial feasibility analysis of the proposed project, KMA concluded that the fair reuse value of the property is nominal.

Item: CED Committee
April 24, 2012

Date: March 26, 2012 Page 4

Reuse Value

The reuse land value supported by the project can be estimated as the difference between the total development costs, exclusive of land acquisition, and the private investment supported by the Net Operating Income (NOI). KMA estimated that the private investment supported by the projected rents is approximately \$7,335,000, based on an 8.5% return on cost (ROC). An 8.5% ROC allows for an approximately 10% to 15% profit, depending upon the value at completion of the project. The difference between the private investment supported and total development costs of \$7,329,000 represents the reuse land value for the property which is estimated at \$6,000, as follows:

	Value Rounded
Net Operating Income (NOI)	\$632,512
Return on Cost	8.5%
Private Investment	\$7,335,000
Supported Less: Total	(\$7,329,000)
Development Costs	
Estimated Reuse Value	\$6,000

Agency Costs

The total cost to the Agency for the eleven parcels is \$4.5 million dollars. The \$4.5 million includes land acquisition at fair market value, title reports, environmental reports Phase I and II, haz-mat abatement where applicable and demolition of the buildings. The property will be provided vacant to the developer. The properties were purchased because they were blighted and underutilized, a major source of crime in the area, and were deterring revitalization of the commercial corridor and the surrounding community.

City Subsidy

Yovino and Young were contracted by the Agency to undertake an appraisal of the eleven parcels for the proposed neighborhood shopping center. Yovino and Young concluded that the highest and best use of the site is a neighborhood shopping center. The estimated market value of the site, if entitled for development of a specific project, is \$2,800,000. The City of Oakland has agreed to provide the site clear of hazardous material. The cost to dispose of soil on the site that has hazardous material is estimated to be \$150,000. The property will be sold to the developer at a reuse value of \$6,000. Therefore, the subsidy to the project from the City is \$2,944,000.

Foothill Seminary Development	of Allen
Appraised Value entitled for specific project	\$2,800,000.00
Plus Cost of hazardous soil disposal	\$150,000.00
Minus Sale of property at reuse value	-\$6,000.00
Total City Subsidy	\$2,944,000.00

Item:		
CEL) Con	mittee
Aı	oril 24	l, 2012

Living Wage

The living wage requirements take effect when a "City Financial Assistance Recipient" (CFAR) receives a subsidy in amount of \$100,000 or more in a twelve month period, and employs at least 20 employees for each working day in each of twenty or more calendar weeks in the 12 months after occupying or using such property. Sunfield Development's acceptance of the land write down triggers the living wage requirement for themselves and all tenants of the subsequent development. The living wage requirements are in effect for five years after start of construction.

Walgreens will be the anchor tenant, which will provide much needed entry level jobs and services in the Foothill Seminary area. Walgreens will hire up to 17.5 employees at the site for the first two years of operation, which fall in the 2nd and 3rd year of the living wage requirement. Walgreens may increase the number of employees after the 3rd year and at that point, if they reach at least 20 employees, Walgreens will request a waiver. Sunfield Development and their retail broker have attracted multiple tenants to the project and have secured letters of intent. Of the remaining tenants, none have expectations of hiring more that 10 employees. Neither staff nor the developer anticipate any tenants of the project triggering the living wage ordinance, but will establish monitoring procedures for the term of the living wage requirement.

It is important to note that the Foothill Seminary retail corridor has not seen any major investment for over 20 years and this node was also idenfified in the City of Oakland's Retail Strategy. The Retail Strategy identified the need for "another convenience anchor store such as a drug store to create a stronger customer draw for local residents."

Sunfield Development, LLC will pay prevailing wage during construction of the project.

Anticipated Annual Revenues & Benefits to the Community/City

The benefits to the community include the reuse of a vacant underutilized property to long term economic use. The following list some of the financial benefits to the community and City:

- 1. <u>City Sales Tax</u>: Sales tax is imposed upon every retailer for the privilege of selling tangible personal property at retail. The City receives .0095 of each taxable dollar generated by retailers. The estimated annual sales tax is \$57,753.
- 2. <u>Jobs Generated</u>: 106 total jobs with the breakdown as approximately 52 construction jobs and 54 permanent jobs.
- 3. Permit Fees: apx. \$152,000
- 4. Business License Tax: The annual business license tax is estimated to be \$9,810.
- 5. *Utility Tax*: The annual utility tax is estimated is \$3,348.
- **6.** <u>Property Tax</u>: The property tax estimated to be received annually is \$7,000. This is the tax that is received after the AB1290 and County pass through. The property tax will be based on the improvements to the property and the appraised value of the property.

Item:	
CED Comm	nittee
April 24.	2012

The total revenue to the City in the first year is \$229,911. The net present value over a 20 year period accruing to the City is estimated at \$1,058,833. (see *Attachment D*).

PUBLIC OUTREACH/INTEREST

The property is located in Central East Oakland in the Central City East Redevelopment Project Area in the City of Oakland. The Redevelopment Project Area was established in 2003 after neighborhood groups, including merchants, requested that the City Council include the area in a redevelopment project. Residents were frustrated with deteriorating conditions along the commercial corridors in the central and eastern portions of the City and the impact on the adjacent residential areas. Residents cited deteriorated and vacant buildings, prostitution and drug trafficking as specific problems impacting the Foothill Seminary area. Residents in this area have expressed strong interest in supporting neighborhood commercial uses. The present condition of the Foothill Seminary Boulevard area is blighted and has an overall negative impact on the community and neighborhood. The project was presented and support was provided by the Central City East Project Area Committee.

The proposed development was presented to the Planning Commission and approved on October 19, 2011.

<u>COORDINATION</u>

Staff from the Office of Neighborhood Investment (former CEDA Redevelopment Division) and the Department of Planning, Building, and Neighborhood Preservation have worked with Sunfield for the proposed new commercial center. Real Estate staff participated in the acquisition of the eleven parcels.

COST SUMMARY/IMPLICATIONS

1. AMOUNT OF RECOMMENDATION/COST OF PROJECT (DDA with Sunfield Development, LLC):

Project Delivery (Remediation Allowance) \$150,000
Construction n/a
Contingency n/a
Total Project Costs \$150,000

Item: _____ CED Committee April 24, 2012

2. COST ELEMENTS OF AGREEMENT/CONTRACT (DDA with Sunfield Development, LLC):

Sub Project/Phases	\$150,000
Management	n/a
Equipment	n/a
Software	n/a
Maintenance	n/a
Service	n/a
Labor Rates	n/a
Taxes and Fees	n/a
TOTAL AGREEMENT/CONTRACT AMOUNT	\$150,000

3. SOURCE OF FUNDING:

Funding \$150,000 is available from the Funding Agreement advance from the Central City East project area within the Central City East Capital Fund (5640).

4. FISCAL IMPACT:

The allowance for the removal and disposal of soil from the property is estimated to cost up to \$150,000 but may be less than this amount. The allowance will be placed in an escrow account for the project and released as the work is completed.

FISCAL/POLICY ALIGNMENT

As part of the negotiation and sale of the property to Sunfield Development, LLC, City staff has proposed to deliver the property clear of hazardous materials. A Phase 2 report for one parcel (2521-2541 Seminary Avenue) estimated the soil disposal costs during development based on specific assumptions. The estimate considers the removal of hazardous waste and soil of unpaved and paved portions of the site at approximately \$140,350. City staff is requesting an allowance of \$150,000 which includes a 6% confingency cost for the removal of the soil. The \$150,000 will come from the former Redevelopment Agency under the Funding Agreement advance from the Central City East project area.

SUSTAINABLE OPPORTUNITIES

Economic: The project will replace an underutilized vacant and blighted property with a new commercial neighborhood retail center which will act as a commercial catalyst for this district. The project will create new permanent employment opportunities as well as temporary construction-related jobs. The project will generate sales tax, property taxes, utility taxes, and business license tax.

Item:	
CED C	ommittee
April	24, 2012

Environmental: The project will remove a blighted property from this commercial node and will create an infill neighborhood commercial retail development. The developer will use its good faith efforts to design, develop, and construct the Project to be environmentally sustainable in conformance with the Build it Green commercial checklist.

Social Equity: The project will provide much needed access to retail services for daily goods and services in the Central East Oakland neighborhood and community. The project will bring a pharmacy and health and wellness services and retail to a neighborhood that is lacking and in need of these services. The area currently lacks the basic goods and services that should be available to residents.

CEQA

The project was approved by the Planning Commission on October 19, 2011 with a Notice of Exemption (NOE) based on an in-fill exemption (Section 15332 on the California Environmental Quality Act).

For questions regarding this report, please contact Theresa Navarro-Lopez, Urban Economic Analyst IV at (510) 238-6250.

Respectfully submitted,

Fred Blackwell

Assistant City Administrator

Reviewed by:

Gregory Hunter, Neighborhood Investment Officer Larry Gallegos, Redevelopment Manager

Prepared by:

Theresa Navarro-Lopez, Urban Economic Analyst IV Office of Neighborhood Investment

Attachments

Attachment A. Map of City of Oakland Eleven Properties

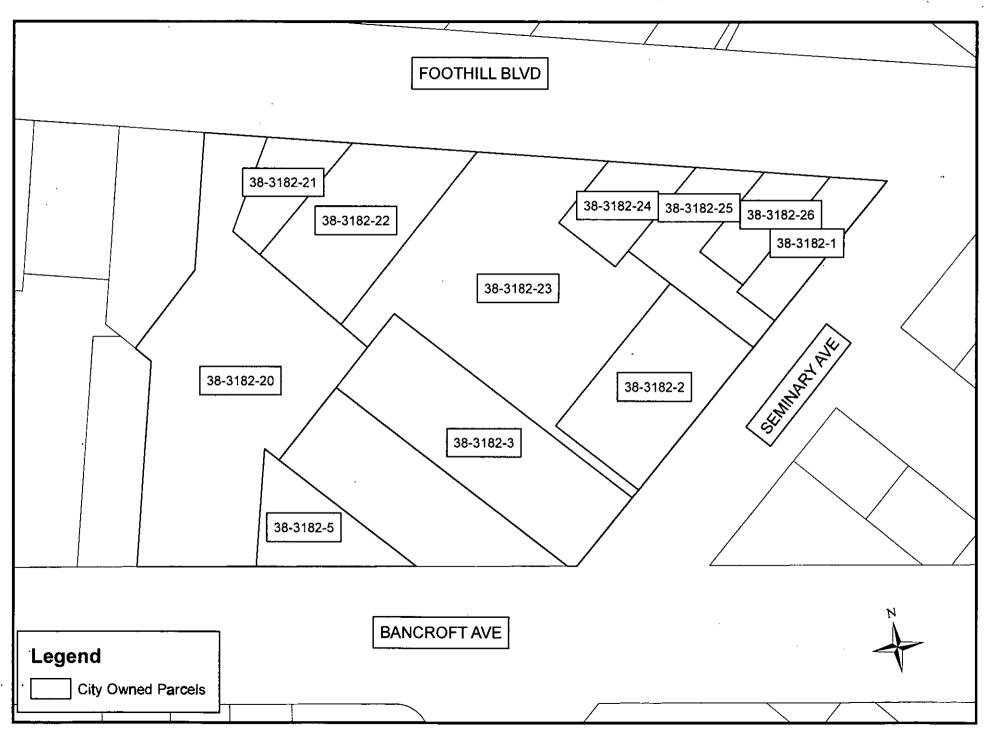
Attachment B. Site Plan of Seminary Foothill Project

Attachment C. Keyser Marston Associates, Inc. Section 33433 Report

Attachment D. Estimated Revenue to the City of Oakland from Foothill Seminary Development

Item: CED Committee
April 24, 2012

Attachment A Foothill Seminary Development Project Parcels



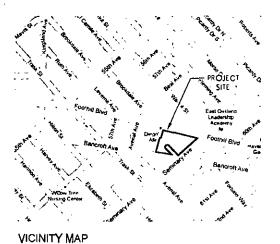


SEMINARY POINT RETAIL DEVELOPMENT

OAKLAND, CALIFORNIA









PROJECT DESCRIPTION:

THE CITY OF CAKLAND IS GOING THRU URBAN HEDEVELOPUENT TO INCREASE VITALITY OF THE CITY. THE SEUMARY & FOOTHILL PROJECT SITE ENCOUPRESSES APPROXIMATELY 70,199 S.F. AND IS BOUNDED BY FOOTHILL BLVD. SEVHARY AVENUE AND BANCROFT AVENUE IN EAST CAKLAND. THE SITE HAS GREAT POTENTIAL OF BEING DEVELOPED AS A NICHOBORNOOD RETAL CENTER. THE SITE WITH ABOUT 30,000 S.F. OF RETAL AT THE CORNER OF FOOTHILL AND SEMINARY WITH A TOTAL OF APPROXIMATELY 105 PARKING SPACES SERVING SHOPS COMMERCIAL BUILDINGS. PARKING COUNT INCLUDES AVAILABLE STREET PARKING.

IN KEEPING WITH THE EXISTING THE SURROUNDING AREA OF ONE AND TWO STORY LOW R.SE BUILDINGS, THE PROPOSED DEVELOPMENT WILL BE CEMPRISED OF ONE STORY BUILDINGS. THE BUILDING ARCHITECTURE WITH STUCCO, CLASS, MASOINTY WITH WOOD AND STEEL ACCENTS WILL NOT ONLY FIT IN WITH THE CONTEXT OF THE AREA, BUT ALSO HELP TO ESTABLISH DESIGN CURDENINES FOR FUTURE EVELOPMENT IN THE AREA. THE FOOTHILL—SEMINARY CORNER ENTRANCE ELEMENT WILL HAVE ATTRACTIVE, ARTICULATED DESIGN FEATURES AND SOLUBEY THE CORNER AS THE ANCHOR TO THE DEVELOPMENT. THE PARKING LOT WILL BE WELL LIT AND LANDSCAPED TO PROVIDE CONVENIENT AND FRIENDLY PARKING FOR THE CUSTOMERS.

ROLET STEEL

PROJECT DESCRIPTION:

11	PROJECT DATA	

ASSESSOR'S MAP SURVEY

A3 EROSION CONTROL

4 LANDSCAPE PLAN

A5 SITE PLAN

A5 FLOOR PLAN - BUILDING 1

FLOOR PLAN - BUILDINGS 2 S 3

AR BUILDING ELEVATIONS

A9 SIGN PLAN

A10 MATERIALS & COLOR BOARD

A11 BUILDING PERSPECTIVE VIEWS

A12 BUILDING PERSPECTIVE VIEWS

A13 SMALL COMMERCIAL GREEN BUILDING CHECKLIST

A14 SMALL COMMERCIAL GREEN

14 SMALL, COMMERCIAL GREE BUILDING CHECKLIST

Drawing Title

PROJECT DATA

SEMINARY

California

Date

10-19-11

RSC/RNN

N T.S

09-520

POINT

RETAIL DEVELOPMENT

Qaidand.

Drawing No.

Date

(PD Job No.

Drawn By

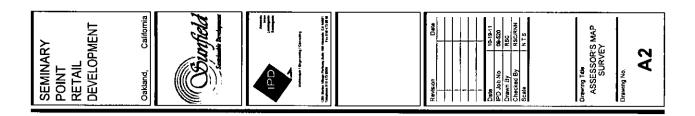
Checked By

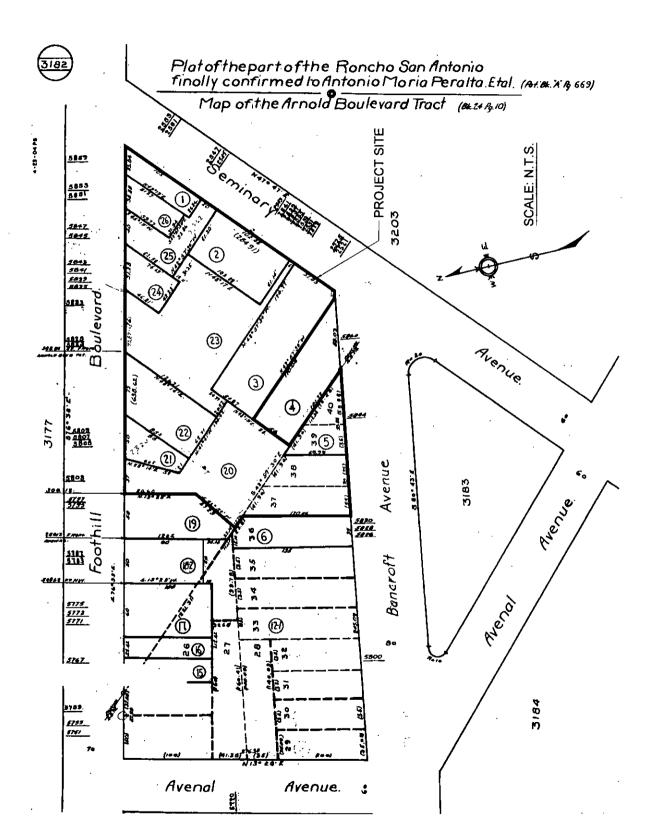
A1

SITE CONTEXT

N.T.S.

N.T.S.







DUST CONTROL MEASURES ARE DESCRIPT IN THE STORM WITH PROCUDING PULM AND SHALL CONFORM WITH THE CITY REQUIREDADITS

DISTING STREET CATCH BASING AFFECTED BY THE CONSTRUCTION SHALL HE PROTECTED USING THE HILLT PROTECTED USING THE HILLT PROTECTED.

100 CORMAN, CORCION NEWS THE STOTUL.


101 CORMAN, CORCION NEWS THE STOTUL.

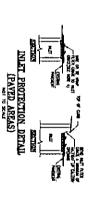
102 CORMAN, CORCION NEWS THE STOTUL.

102 CORMAN, RED TURNMENT STRUCTURES, HAVE SERVICE THE HETCHED PARTECS AND THE CONTRIBUTION DRAWNER AND AND RECLIFIES THE CONTRIBUTION OF T WIT OUT AND TILL SLOPES AND TO BE PROTECTED TO PREVENT THE PLAN HER SECTION ALL THE STANTON THAT WEEK DAMED CONSTRUCTION DUE TO ANYTHING FREJO CONCENSOR, WARRINGS HAVE BE ANOT TO THE PLAN IN THE FEEL, SERVICE TO THE APPROPRIATE OF THE CITY. THE PLAN CONCESS ONLY WE THEN WHITE POLICEMING GROUPS. PLANE AND TO BE RE-SHARITED FIRE CITY APPROAGE POINT ON THE SETTINGTHE TO YOUR SHARICULTY YEAR UNIT, THE SITE MERCHANDING ME ACCUPTED BY THE CITY. SCHOOL WE'R WE TRANSMEN STOCKEDS SHALL ST PROTECTED WITH APPROPRIATE EXCERNIC CONTROL MEMORIATES TO THE SAITS ACTION OF THE CITY EXCERNICE. CHORCAL TACKETON MONORED ALL OUT AND FILL SLOPES WHICH AND STUDEN THAN 25 WITH THE FOLLOWING (ACCUMICS SHOW AND PER ACMED AND PER THE COMMITTER SHALL ALLOS COUNTS DEAM MOCK AS A GAUGED AND MATE OF THE FOLL WITH AND SO LONG AT BLOW DETRINACE TO THE STEE (SEE GETAL, UN THES SHEET). ANY WIND THAN IS TRANCISED CHITS FAMILIES STREETS SHALL HE SHEETED THAT SHEETED AND AS ROCKHED BY THE CITY ASPECTION. * SIZMONT MARKS SHALL BE CALMED OUT MACHEN DWART RECORDS THE SECURED CALMEDIN LIVEL MOCKIND THE REMOKE EROSON CONTROL ACUSANDS SHALL RE MANTHAND (ATT.)
TORRED AREA MAR STABLEDS AND CHARGES TO THIS
SHOW AND REDMENT CONTROL PLAN SHALL RE MACE TO
THE RELD CONCERDES GALL WITH THE APPROVAL OF ON AT
DESCRIPCION OF THE CITY DESCRIPCION. DROSEN CONTROL FACILITIES MUST BE INSPECTED AND MICH FOR DR DAY ON DALY ON THE CONSTRUCTION POWERS. NO THE ENTRE CONSTRUCTION PENCO, ALL PANCO ANLAS LE RECORD CLEAR OF SAFET MATERIAL AND DEBRIS. THE SHALL BE MANAGED TO MARKETE SCHAEMF-LACEN DRAWAGE SYSTEM. 2000 LBS. WOOD CELLULOSE NO TRY IN-19-8

90 FRY WANTED BACKE GLYZZ

90 FRY 18-9-8





MALE PATTY GRATE
TO OCCUPA MALE
TO OCCUPA MALE
TO OCCUPA
MALE
TO OCCUPA
TO O

OR PLATE, SEE NOTE 3]

PRITE: MARC SALL MOT DI-TAMS OF ABAC SPECIFICATIONS.

INLET PROTECTION DETAIL

(ALL AREAS)

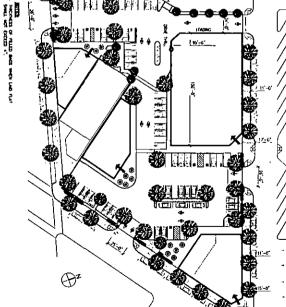
LOT TO SOME

MAET FALTON CHANT SHALL BE WADT OF \$2 BE-MANT, CREEK CHOCKED AT BETTALL BETTAL AT HAMMAN OF THE CHOCKED BOOKING WHEN DONES ONE OF METHOD TO PRESON BOOKING WHEN DONES ONE BY A VEHICLE. ON ATT EDGE BY W. IMMANUM OF 1."

MET PLUS CRUTE SWIL OR TE-MRUPS (BOW) ASSUME EMICENCE PANCHONG OF PATER SYSTOM WAS REPORTED AND APPEAL REPORTS.

AND APPEAR FACE PANCHONG WEEKER WAS REPORTED AND APPEAR AND REPORT OF PATER SYSTOM.





Checked By	Drawn By	IPD Job No.	Date]_	-		Revision	
AS NOTED	RSCICP	09-620	10-19-11				Date	

120 Bato Vilago Februar Bails 187 Alasson, CA 1680 Talgalass 514 675 ESSE (A. 198 675 ESSE		IPD
****** CA 1407	Ì	i,



POINT RETAIL Oakland, DEVELOPMENT SEMINARY California

EROSION CONTROL NOTES:

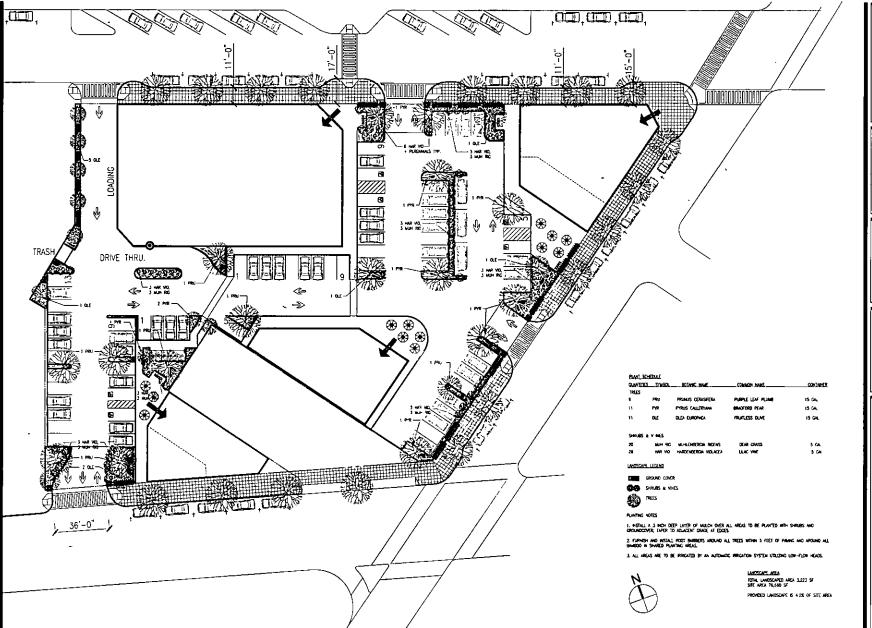
7

Three report

A₃

Drawing No.

EROSION CONTROL



SEMINARY POINT RETAIL DEVELOPMENT

Oakland, California





Constitution of Constitution o

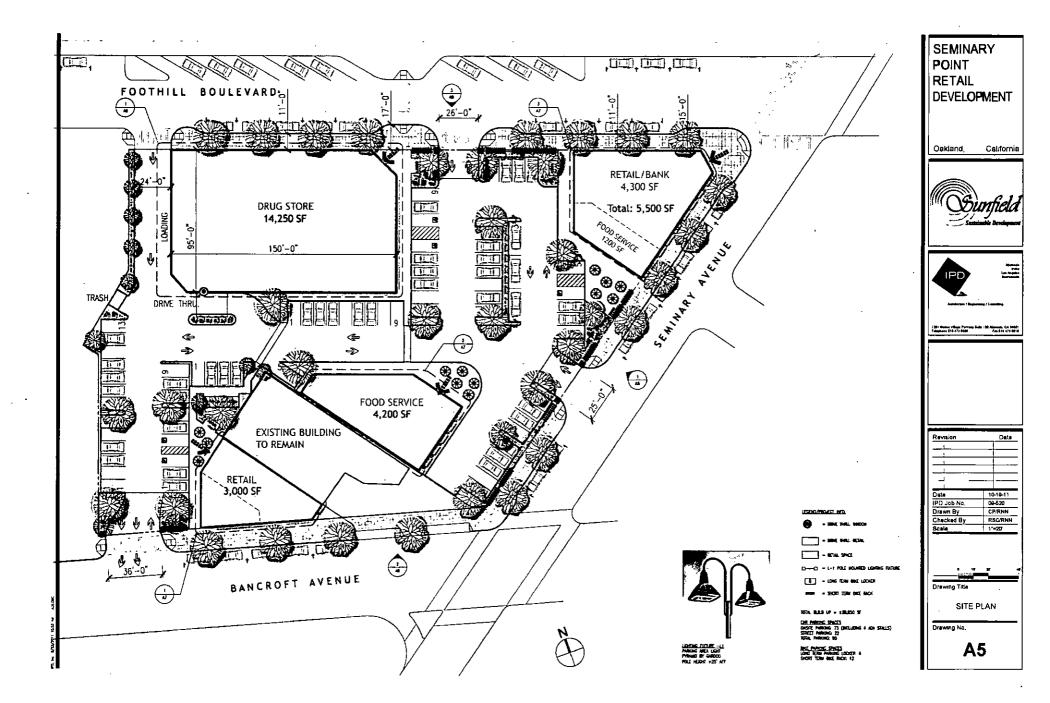
Talagan and S10 +73 0200 Parkers 20th 193 Minimals, CA 94001 Talagan and S10 +73 0200 Parkers S10 473 0210

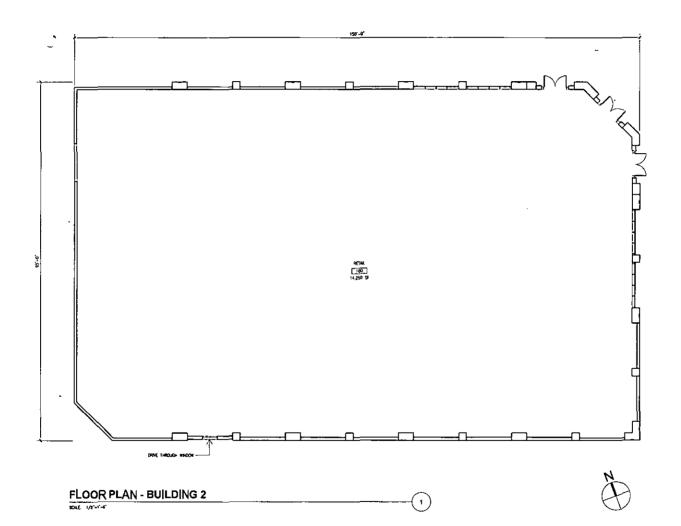
₹ø∨	ision		Date			
_						
_						
ate		10	-19-11			
ΡĎ	Job No.	09-520				
)rev	мп Ву	A4				
)he	cked By	RSC/RNN				
		40-00				

Drawing Title

LANDSCAPE PLAN

Drawing No





SEMINARY POINT RETAIL DEVELOPMENT

Oakland,



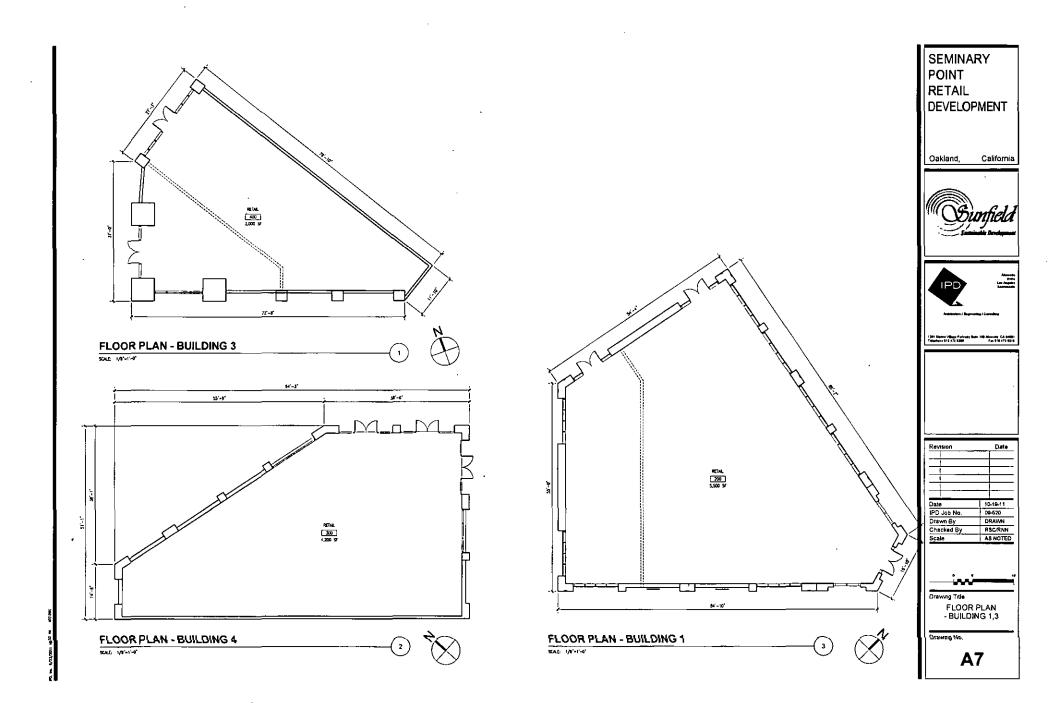
California

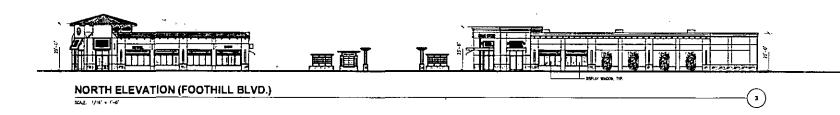


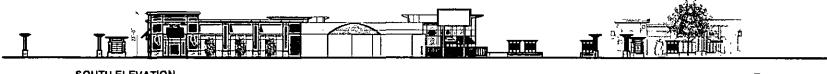
Temphone 219 473 6369 For 149 473 8919

Orawing Title
FLOOR PLANS
- BUILDING 2

Toronto a No.







SOUTH ELEVATION
SAI: 1/14 - 1/-4'



EAST ELEVATION (SEMINARY AVE.)

SCALE: 1/16" = 1"-0"

SEMINARY POINT RETAIL DEVELOPMENT

akland, California

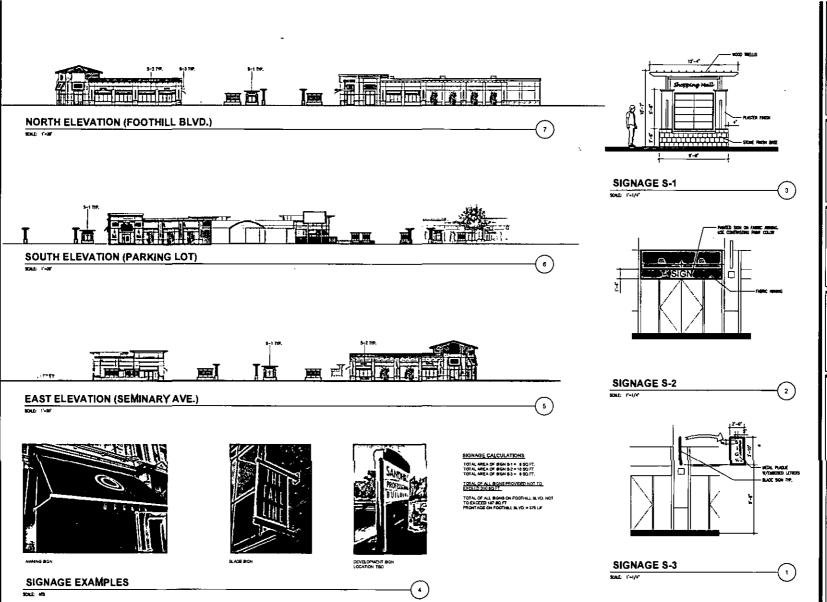




Revision	Date				
					
Date	10-19-11 09-520				
IPD Job No					
Drawn By	DRAWN				
Checked By	RSC/RNN				
Scare	AS WOTED				

Orawing Tale
BUILDING
ELEVATIONS

Drawing No.



SEMINARY POINT RETAIL DEVELOPMENT

Oakland, California





Revision Date

Date 10-19-11

IPD Job No 09-520

 Date
 10-19-11

 IPD Job No
 09-520

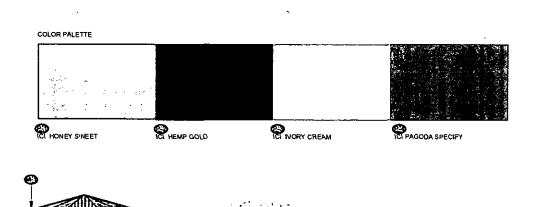
 Drawn By
 DRAWN

 Checked By
 RSC/RNN

 Scale
 AS NOTED

Drawing Tide BUILDING SIGNAGE

Drawing No







WOODEN TRELLIS



FABRIC AWNING + SIGNAGE



TRELLIS SUPPORT COLUMN



PARAPET W/SMOOTH STUCCO FINISH



WIRE TRELLIS



BLUEGREEN STOREFRONT GLASS



TILE CLADDING COLOR BOX.MUD PIEACAMPING OUT



STUCCO FINISH
3 COAT STUCCO W/TEXTURE

SEMINARY POINT RETAIL DEVELOPMENT

Oakland, California







Revision	Date					
Cate	10-19-11					
IPO Job No.	09-520					
Drawn By	CP/RINN					
Checked By	R\$Ç/RNN					
Scale	1"=20"					

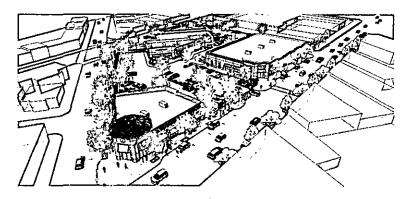
Drawing Title

COLOR BOARD

Drawing No.



VIEW FROM FOOTHILL & SEMINARY CORNER



BIRD'S EYE VIEW

SCA.E: 1/16" = 1"-0"



FOOTHILL ENTRANCE VIEW

SCHE 1/18" = 1"-8"



VIEW FROM SEMINARY AVENUE

SEMINARY POINT RETAIL DEVELOPMENT

Oakland, California





Date IPO Job No Drawn By DRAWN RSC/RNN AS NOTED Checked By

Drawing Title BUILDING PERSPECTIVES



VIEW TO PARKING PLAZA

SCACE: 1/16" = 1'-0"




VIEW FROM SEMINARY AVENUE



VIEW FROM FOOTHILL BLVD. ENTRY

SCALE: 1/16" = 1"-6"



VIEW FROM BANCROFT STREET ENTRY

SEMINARY POINT RETAIL DEVELOPMENT

Oakland, California





Date
10-19-11
09-520
DRAWN
RSC/RNN
AS NOTED

Drawing Title BUILDING PERSPECTIVES

ATTACHMENT C

SUMMARY REPORT PURSUANT TO SECTION 33433 OF THE CALIFORNIA COMMUNITY REDEVELOPMENT LAW ON A

DISPOSITION AND DEVELOPMENT AGREEMENT BY AND BETWEEN THE REDEVELOPMENT AGENCY OF THE CITY OF OAKLAND AND SEMINARY POINT, LLC

The California Health and Safety Code, Section 33433, requires that if a redevelopment agency wishes to sell or lease property to which it holds title and if that property was acquired in whole or in part with property tax increment funds, the agency must first secure approval of the proposed sale or lease agreement from its local legislative body after a public hearing. A copy of the proposed sale or lease agreement and a summary report that describes and contains specific financing elements of the proposed transaction will be available for public inspection prior to the public hearing. As contained in the Code, the following information will be included in the summary report:

- The cost of the agreement to the redevelopment agency, including land acquisition costs, clearance costs, relocation costs, the costs of any improvements to be provided by the Agency, plus the expected interest on any loans or bonds to finance the agreement;
- 2. The estimated value of the interest to be conveyed, determined at the highest and best use permitted under the redevelopment plan;
- 3. The estimated value of the interest to be conveyed in accordance with the uses, covenants, and development costs required under the proposed agreement with the Agency, i.e., the reuse value of the site;
- 4. An explanation of why the sale of the property will assist in the elimination of blight; and
- 5. If the sale price is less than the fair market value of the interest to be conveyed, determined at the highest and best use consistent with the redevelopment plan, then the Agency will provide as part of the summary an explanation of the reasons for the difference.

This report outlines the salient parts of the Disposition and Development Agreement (the "Agreement") entered by and between the Redevelopment Agency of the City of Oakland (the "Agency"), a community redevelopment agency organized and existing under the California Community Redevelopment Law, and Seminary Point, LLC (the "Developer").

The aforementioned Agreement sets forth the terms and conditions under which the Agency will sell the property to the Developer, and by which the Developer will construct certain improvements on the property in conformance with the Central City East Redevelopment Plan. As part of the Agreement the Developer also grants a repurchase option to the Agency to the property as set forth in this Agreement in the event that the Developer does not move forward with the project.

This report is based upon information in the proposed Agreement and is organized in six sections:

- I. Summary of the Proposed Agreement This section includes a description of the site, the proposed development and the proposed major transaction terms of the Agreement.
- II. Cost of the Agreement to the Agency This section outlines the cost of the Agreement to the Agency for costs associated with the Agreement between the Agency and the Developer.
- III. Estimated Value of the Interest to be Conveyed This section summarizes the value of the interest to be conveyed to the Developer.
- IV. Consideration Received and Reasons Therefore This section describes the consideration to be paid by the Developer to the Agency. It also contains a comparison of the consideration and the fair market value at the highest and best use consistent with the redevelopment plan for the interests conveyed.
- V. Elimination of Blight This section includes an explanation of why the sale of the property will assist in the elimination of blight and the supporting facts and materials.
- VI. Conformance with Five-Year Implementation Plan This section describes how the Agreement is in conformance with the Agency's Five-Year Implementation Plan.

I. SUMMARY OF THE PROPOSED AGREEMENT

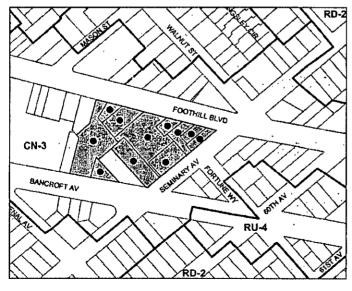
The Redevelopment Agency of the City of Oakland (the "Agency"), a community redevelopment agency organized and existing under the California Community Redevelopment Law, and Seminary Point, LLC (the "Developer") plan to execute a Disposition and Development Agreement (the "Agreement) for the sale of Property (the "Property") currently owned by the Agency. The Property is described in more detail below.

Under the Agreement, the Developer is required to develop a new neighborhood commercial retail shopping center (the "Project") on the Property. The retail Project is described in detail below. As part of the Agreement, the Developer also grants a repurchase option to the Agency to the Property in the event that the Developer does not complete specific milestones of the Project within specific dates.

A. Description of the Property and Project

Property

The Property to be sold to the Developer under the Agreement is an assemblage of eleven (11) contiguous, vacant parcels. These parcels, assembled by the Agency, create a single site of approximately 1.69 acres. As shown in the figure below, the site is located at the south-west corner of the Foothill Boulevard and Seminary Avenue approximately 6 blocks south of Mills College with primary frontage on Foothill Boulevard, Seminary Avenue, and Bancroft Avenue. The Property is located in the Central City East Redevelopment Project Area (the "Project Area".)



Source: Oakland Planning Commission, Staff Report, Oct. 2011.

The Property includes the parcels with the following Assessor's Parcel Numbers (APNs) 038-3182-01, 038-3182-02; 038-3182-03, 038-3182-05, 038-3182-20; 038-3182-21, 038-3182-22, 038-3182-23, 038-3182-24, 038-3182-25, and 038-3182-26. These parcels are in the process of being combined into one single parcel (Parcel Map No. 10030).

Project - Seminary Point

Under the proposed Agreement, the Agency will sell the Property to the Developer, and the Developer is required to construct on the property a neighborhood commercial retail shopping center project in conformance with the Central East Redevelopment Plan. The Developer has already submitted, and the Agency has approved schematic design and outline specifications for the proposed Project which is currently known as "Seminary Point".

The Seminary Point development consists of four new buildings totaling approximately 27,000 square feet of retail space. Building interiors will have a clear ceiling height of 16 feet. Exterior building heights have not yet been finalized. The proposed structure will include a reinforced concrete slab on grade, reinforced wood frame construction, stucco exteriors, sloped flat roof behind a raised parapet. Interior walkways and plaza areas will be concrete and will be separated from the proposed asphalt parking lot by a concrete curb and sloped handicapped ramps were applicable. The depth of the building foundations and parking lot section are pending completion of geotechnical investigation and structural engineering design.

Internal on-site surface parking lot will accommodate 73 off-street parking spaces accessible from four points of access: two from Foothill Boulevard, one from Seminary Avenue, and one from Bancroft Avenue. One of the points of access from Foothill Boulevard will serve as a one-way-in drive thru, which will serve a pharmacy drive thru window for Walgreen's. Another internal drive thru will serve a proposed coffee house. The Internal parking lot will also include foundations for lighting and curbed planter areas.

The proposed Seminary Point development was approved, subject to certain conditions of approval, by the City Planning Commission meeting on November 19, 2011.

B. Agency and Developer Obligations

This section summarizes the salient aspects of the proposed Agreement between the Agency and the Developer.

Agency Responsibilities:

- At close of escrow, the Agency will convey by a grant deed the Property to the Developer for the price of \$6,000.
- At the close of escrow, the Developer and the Agency will pay equally the costs of all escrow, recording, and notary fees, title report costs, City real estate transfer tax, and other costs and expenses of escrow, except for ad valorem taxes and assessments, if any, for any period prior to close of escrow.
- The Agency will be solely responsible for the costs of the County of Alameda real estate transfer tax.

- The Property and all structures on the Property will be conveyed in an "as is" physical condition. The Agency is not in any way responsible for the condition of the Property or any structures on the Property, or for removing, demolishing, or relocating any structures, debris, rubble, demolition material, or subsurface construction on the Property, including structures associated with previous City uses of the Property or any underground utility facilities or improvements.
- If the property is not conveyed to the Developer by the closing date set forth in the Schedule, for any reason other than an Agency default, the Agency may retain the Good Faith Deposit in the Amount to be determined by the Agreement as its liquidated damages.
- The Developer and the Agency waive and release each other from any claims, causes of action, liabilities or costs arising from the presence of or associated with the investigation, monitoring or remediation of any hazardous materials contamination on or near the Property, except as otherwise specifically provided in the Agreement, whether or not such contamination was known as of the date of the Agreement.
- The Agency's retains optional rights to repurchase the property upon a Developer default. If the Agency elects to exercise its option to repurchase the Property, the Agency will, within 60 calendar days of written notice to exercise such option, provide the Developer with written notice of the Agency's determination of fair market value. If the Developer disputes the Agency's determination of the fair market value, the Developer will notify the Agency of its own determination of the fair market value. The Agreement details the procedure for reconciling the differences in opinion about fair market value.
- The Agency may assign any of its optional rights to repurchase the property to any other entity in its sole discretion.

Developer Responsibilities:

- At the close of escrow, the Developer will purchase the Property from the Agency in its as is condition for \$6,000.
- The Developer and the Agency will pay equally the costs of all escrow, recording, and notary fees, title report costs, City real estate transfer tax, and other costs and expenses of escrow, except for ad valorem taxes and assessments, if any, for any period prior to close of escrow.
- The Developer will be solely responsible for the cost of obtaining its title insurance policy.
- The Developer is solely responsible for placing the Property in all respects in a physical condition entirely suitable for the development of the Project (including undertaking any remediation work with respect to hazardous materials); removing or demolishing or otherwise accommodating any structure or improvements on the property; and removing,

- demolishing or relocating any telephone cables, as required by the appropriate governmental or public entity as a condition for vacating.
- The Developer is solely responsible for all costs of investigation, removal, cleanup, treatment, transportation, disposal, and monitoring of any contamination by hazardous materials on or near the Property as required in connection with the Project, whether such contamination occurred prior to or following conveyance of the Property to the Developer.
- The Developer and the Agency waive and release each other from any claims, causes of action, liabilities or costs arising from the presence of or associated with the investigation, monitoring or remediation of any hazardous materials contamination on or near the Property, except as otherwise specifically provided in the Agreement, whether or not such contamination was known as of the date of the Agreement.
- The Developer will construct the Project in accordance with the Schematic Design Plans approved by the Agency. Any subsequent material change to the approved Schematic Design Plans must first be submitted to and approved by the Agency.
- The Developer is responsible for all aspects of the Project, including the quality and suitability of the construction plans, the supervision of construction work, and the qualifications, financial conditions, and performance of all architects, engineers, contractors, subcontractors, suppliers, consultants, and property managers.
- The Developer is also solely responsible, at its own expense, for installing any off-site improvements in connection with the Project.
- The Developer will use its good faith efforts to design, develop, and construct the Project to be environmentally sustainable in conformance with the Build it Green commercial checklist published by the U.S. Green Building Council.
- The Developer will abide by the Agency's and City's employment and contracting requirements including, but not limited to, State Prevailing Wage Requirements.
- The Agreement stipulates dates (or states that the dates will be determined) for various milestones associated with the construction of the Project. Specifically, the agreement requires the Developer to file substantially complete applications for all required governmental land use approvals for the Project, submit a Financial Plan to the Agency for its review and approval, and commence and complete construction of the Project per the timeline in the Agreement.
- As a condition precedent to the close of escrow, the Developer will deposit into escrow a fully executed grant deed reconvening fee title to the Property from the Developer to the Agency if development does not occur within the stipulated periods described above.
- If the Agency elects to exercise its option to repurchase the Property, the Agency will, within 60 calendar days of written notice to exercise such option, provide the Developer with written notice of the Agency's determination of fair market value. If the Developer disputes the Agency's determination of the fair market value, the Developer will notify

- the Agency of its own determination of the fair market value. The Agreement details the procedure for reconciling the differences in opinion about fair market value.
- Upon Agency's exercise of the option; the Developer will deliver title to the Property to the agency free and clear of any such liens, leases, mortgages, or encumbrances, except for those already approved by the Agency.

II. COST OF THE AGREEMENT TO THE AGENCY

This section presents the total cost of the Agreement to the Agency, as well as the "net cost" of the project after consideration of the project revenues. The net cost can either be an actual cost, when expenditures exceed receipts, or a net gain, when revenues created by the implementation of the Agreement exceed expenditures.

A. Estimated Cost to the Agency

The costs to the Agency of acquiring the eleven (11) parcels that comprise the Property are as follows:

The Agency has spent approximately \$4.5**M** to assemble parcels (title reports, appraisals, environments Phase 1 & 2 reports, acquisition, haz-mat abatement for building where applicable, building demolition where applicable, ongoing maintenance e.g. weed abatement & trash removal, parcel map (consolidating all eleven parcels into one parcel).

The Agency's purchases of these parcels were funded using bond proceeds. Interest on \$4.5 million is estimated to be approximately \$4.28 million over 30 years at an assumed interest rate of 5%. Principal and interest will be repaid over a 30-year period.

B. Revenues to the Agency

The consideration to be paid by the Developer to the Agency for the Property is \$6,000.

C. Net Cost to the Agency

The Agency's cost is approximately \$4.5 million, as summarized below:

Estimated Agency Cost (Approx.)	\$4,500,000
(Less) Agency Revenue:	
Sale of Property	(\$6,000)
Net Cost	\$4,494,000

III. ESTIMATED VALUE OF THE INTEREST TO BE CONVEYED AT THE HIGHEST AND BEST USE PERMITED UNDER THE REDEVELOPMENT PLAN AND REUSE VALUE WITH THE CONDITIONS, COVENANTS, AND DEVELOPMENT COSTS REQUIRED BY THE DISPOSITION AND DEVELOPMENT AGREEMENT

A. Highest and Best Use

In December 2011, the Oakland Redevelopment Agency commissioned Yovino-Young, Inc. to conduct an appraisal of the collective parcels for the proposed shopping center property.

The appraisal by Yovino-Young concludes that the highest and best use of the subject site is the future construction of a neighborhood shopping center similar to the proposed project. The estimated market value of the subject site, assuming the site is vacant, assembled and available for development to its highest and best use, but not entitled for development of a specific project, is \$2,250,000 and, if entitled for development of a specific project, \$2,800,000. As noted in the appraisal, the estimated value focuses on recent land transactions to generate a reasonable value indication

B. Reuse Value

Reuse value is defined as the highest price in terms of cash or its equivalent that a property or development right is expected to bring for a specified use in a competitive open market, subject to the covenants, conditions, and restrictions imposed by the Agreement. The Agreement contains specific covenants and conditions designed to ensure that the conveyance of the Property will be carried out in a manner to achieve the City's objectives, standards, and criteria under the Redevelopment Plan.

KMA estimated the reuse value of the Property based on the anticipated development economics of the proposed Project. The private investment supported by the anticipate income is compared with the estimated development costs. The analysis uses the estimated development costs and revenues provided by the Developer and has evaluated the costs and revenues for reasonableness. Based on a financial feasibility analysis of the proposed Project, KMA concludes that the fair reuse value of the Site is \$6,000.

Tables 1 through 3 present KMA's residual value analysis for the proposed Project. There are several important considerations in the analysis, including:

- 1. The specific project described in the Agreement is to be developed. The Developer is required to construct a first class, signature commercial/retail development that incorporates high quality features.
- 2. Development of the Project must occur shortly after conveyance of the Property. Speculation by holding the land and not developing is not allowed.

- 3. The location has a downward impact on the reuse value of the Property as illustrated by:
 - a. The location has a downward impact on rents. The anchor tenant rent (Walgreens) is at \$26 and we are aware of this tenant paying substantially higher rent. The in line shop average annual rent is \$26. We are aware of a similar project within approximately 5 miles of this project and the average annual rent for in line shop space is \$38, or \$12 per sq.ft. higher. The lower achievable rent has a downward impact on the land value supported.
 - b. There are extraordinary security costs that are estimated by the Developer to be approximately \$10,000 per month.

Development Costs

In estimating development costs, KMA reviewed the financial pro forma submitted by the Developer. KMA made various adjustments to the Developer pro forma based on our experience with similarly sized retail projects. As shown in Table 2, the development costs for the Project, excluding land acquisition, are estimated by the Developer to total approximately \$7,329,000. This equates to \$272 per rentable square foot (RSF). These costs include the following:

- Land acquisition related expenses (e.g. legal and closing costs) of \$20,000.
- Site Improvement costs of \$750,000 or \$10 per sq.ft. of land area.
- Direct construction costs, such as builder's overhead and profit, tenant improvements and contingency, are estimated to total approximately \$5,011,000 million. This equates to \$186 per RSF. These costs are inclusive of the requirement to pay prevailing wages during construction as well as compliance with the City of Oakland's Living Wage Ordinance.
- Indirect costs, such as architecture, engineering, public permits and fees, legal and accounting, taxes and insurance, marketing, leasing commissions, developer fee, and contingency, are projected to be \$1,275,000, or approximately 25% of direct costs.
- Financing costs, consisting of loan fees and interest during construction, are estimated to be \$273,000 or 5.6% of direct costs. The estimated construction loan is \$6 million.

Net Operating Income

Table 3 presents the estimate of stabilized net operating income (NOI) estimated by the Developer. KMA reviewed the revenue projection and compared it to other similar projects with which we are familiar.

The KMA pro forma analysis considers the Developer's NOI projection and is based on specific lease negotiations with prospective tenants. The NOI projection of approximately \$569,468 reflects the following assumptions:

- As stated above, the location has a downward impact on rents. The anchor tenant rent (Walgreens) is at \$26 and we are aware of this tenant paying substantially higher rent. The in line shop average annual rent is \$26.10/year (or \$2.18/month) per RSF triple net (NNN). The rent is supported by documentation from the tenants. We are aware of a similar project within approximately 5 miles of this Project and the average annual rent for in line shop space is \$38, or \$12 per sq.ft. higher. The lower achievable rents has a downward impact on the land value supported.
- A vacancy factor of 5% of the in-line shops, excluding the anchor space (Walgreen's).
- Reimbursable expenses and reimbursable revenues from Tenants are included. Reimbursable expenses include common area maintenance (CAM), insurance and property taxes. As part of CAM, there are extraordinary security costs that are estimated by the Developer to be approximately \$10,000 per month.
- Annual unreimbursed operating expenses including management fees at 6% of gross rent after vacancy and \$.15 of non-reimbursable expenses.

The projected annual net operating income (NO!) is \$623,512.

Reuse Value

The reuse land value supported by the Project can be estimated as the difference between the total development costs, exclusive of land acquisition, and the private investment supported by the NOI. As shown in Table 3, KMA estimates that the private investment supported by the projected rents is approximately \$7,335,000, based on an 8.5% return of cost (ROC). An 8.5% ROC allows for an approximately 10% to 15% profit, depending upon the value at completion of the Project. The difference between the private investment supported and total development costs of \$7,329,000 represents the reuse land value for the Property which is estimated at \$6,000, as follows:

Value (Rounded)*

Net Operating Income (NOI)	\$623,512
Return of Cost	8.5%
Private Investment Supported	\$7,335,000
Less: Total Development Costs	(\$7,329,000)
Estimated Reuse Value	\$6,000

^{*}Numbers may not add up due to rounding

In conclusion, the estimated Reuse Value is \$6,000.

IV. CONSIDERATION RECEIVED AND REASON THEREFORE

The consideration being paid to the Agency for the Properties is less than the highest and best use value of up to \$2.8 million.

The Agency has determined that the development of a retail center as stipulated in the Agreement offers the best complementary uses for the Project Area and will best further the overall goals of the Agency's plan for the Neighborhood and to promote the long term vitality of the City. The Agreement between the Agency and the Developer incorporates the following covenants and conditions, which are designed to ensure that the conveyance of the Property will be carried out in a manner to achieve the City's objectives, standards, and criteria under the Redevelopment Plan:

- The Agreement imposes a covenant on the use of the Property so that it can only be used for the development and operation of a retail center.
- The Agreement imposes the obligation on the Developer and its contractors to comply
 with applicable governmental requirements, including (to the extent applicable) the
 payment of state prevailing wages and Living Wages during construction.
- The Developer is required to construct a first class, signature commercial/retail development that incorporates high quality features.
- The Developer is required to adhere to the schedule of performance contained in the Agreement, notwithstanding current market and financing conditions for new commercial/retail development.
- The Agreement includes an option agreement that enables the City the right to take back the Property if the Developer fails to meet the development schedule.

Because of such covenants and conditions, the compensation to the Agency is lower than the fair market value at highest and best use.

V. ELIMINATION OF BLIGHT

The Property is located in the Central City East Redevelopment Project Area ("Project Area") in the City of Oakland. The Project Area was established in 2003 after neighborhood groups, including merchants, requested that the City Council include the area in a redevelopment project. Residents were frustrated with deteriorating conditions along the commercial corridors in the central and eastern portions of the City and the impact on the adjacent residential areas. Residents cited deteriorated and vacant buildings, prostitution and drug trafficking as specific problems impacting the area.

Residents have expressed strong interest in supporting neighborhood commercial uses. However, the present appearance of Foothill Boulevard gives an overall depressed impression

to the entire area. In some areas blight is unchecked. Speeding, reckless drivers and loitering, particularly at liquor stores has created an environment conducive to crime. Local Neighborhood Crime Prevention Councils are vigilant in their efforts to work with law enforcement to maintain a sense of safety on the corridors and in the surrounding residential areas. The Agency has focused resources on improving the safety and appearance of the street by completing an expanded streetscape program along with improvements in existing buildings.

Despite these efforts, the present conditions have proven to deter legitimate retailers and developers, and only a few marginal businesses have attempted to open recently. Furthermore, the large number of inadequately sized parcels in multiple ownerships prevent the development of contemporary facilities.

Implementation of the proposed Agreement can be expected to assist in the alleviation of blighting conditions through the following:

- Achievement of an environment reflecting a high level of concern for architectural, landscape, and urban design and land use principles appropriate to attainment of the objectives of the Redevelopment Plan and capable of attracting new retailers to the area. Starbucks, Walgreens, The UPS Store, and Subway are among the retailers who have expressed interest in locating at Seminary Point.
- Provision for increased revenues to the City, including sales, business license, and other fees, taxes, and revenues to the City.
- Provision for tax increment to provide funds necessary to finance rehabilitation and development programs which cannot be accomplished through existing publicly funded programs or by the private sector acting alone to eliminate blighting influences in the Project Area.
- Creation and development of local job opportunities and the preservation of the area's existing employment base.
- Creating a sense of safety in the Area by attracting a constant flow of customers to the area.

VI. CONFORMACE WITH FIVE-YEAR IMPLEMENTATION PLAN

The Redevelopment Plan for the Central City East Redevelopment Project was adopted in 2003. This "Area Plan" provides the Agency with powers, duties and obligations to implement and further the redevelopment, rehabilitation and revitalization of the Project Area. The goals of the Plan include:

A. Stimulating in-fill development and land assembly opportunities on obsolete, underutilized, and vacant properties in the Project Area that present health and safety hazards.

- B. Attracting new businesses and retain existing businesses in the Project Area, providing job training and employment opportunities for Project Area residents.
- C. Improving transportation, open space, parking, and other public facilities and infrastructure throughout the Project Area.
- D. Revitalizing neighborhood commercial areas and strengthening retail in the Project Area.

These goals are to be accomplished through the following strategies:

- A. Assembling adequate sites for the development and construction of residential, commercial, industrial, or public facilities;
- B. Demolishing or removing buildings and improvements, when necessary;
- C. Conveying sites to redevelopers for the development and construction of residential, commercial, industrial, or public facilities; and
- D. Promoting redevelopment by private redevelopers or other public agencies for uses in accordance with the Plan.

The 2008-2013 Implementation Plan incorporates the goals delineated in the Area Plan and identifies specific programs and activities to execute the strategies discussed. According to the Implementation Plan the Agency will focus its activities in the near-term on eliminating physical and economic blight conditions through the construction of public improvements and utilities, and assisting the private sector in developing vacant and/or underutilized properties. It is hoped that the Implementation Plan as proposed will encourage further private sector investment in both commercial and residential designated areas.

One of the specific programs during the 2008-2013 period of the Redevelopment Plan is a Land Assembly and Relocation Program. The purpose of this program is to assist private, public, and non-profit developers in assembling small, underutilized and/or poorly configured parcels of property into sites suitable for new development. According to the Implementation Plan the Agency may assist in the selective assembly of land through voluntary purchase, negotiated purchase, or eminent domain. By assembling small parcels, the Agency will reduce the number of inadequate sized parcels in multiple ownerships and provide adequate space to develop contemporary facilities. The program may also include site preparation activities such as demolition and clearance, and assistance for environmental remediation.

The Implementation Plan specifically identifies Disposition and Development Agreement (DDAs) as a tool for providing land write downs or to grant or loan money to assist new retail, commercial, or housing development or expansion of existing facilities.

The sale of the Property to Seminary Point, LLC conforms to the goals and programs stated in the Area Plan as well as the Implementation Plan as described above.

ı.	Development Program				
	Site Size	73,616	sq. ft.	1.69	acres
	Retail Building Area	So. Ft.			
	Walgreens	14,250	53%		
	Financial	4,300	16%	•	
	Food Service Starbucks	1,200 1,800	4% 7%		
	Drive Thru	1,200	4%		
	Subway	1,200	4%		
	Restaurant	2,000	7%		
	UPS Store *	1,000	4%		
	Total	26,950	100%		•
	FAR	0.37			
	Parking On-site Parking (surface)	73	spaces	2.71	/1,000 SF
II.	Development Costs				
		<u>PSF</u>		Tota	
	Land	\$1 ************************************		\$20,000	
	Site Improvements Directs, incl. Tenant Improv	\$28 \$186		\$750,000 \$5,011,000	
	Indirects	\$100		\$1,275,000	
	Financing	\$10		\$273,000	
	Total	\$272	-	\$7,329,000	-
III.	Income				
	Gross Rents	\$26.10		\$703,420	
	Reimbursements	\$11.36		\$306,025	
	(Less) Vacancy	(\$1.18)		(\$31,719)	<u> </u>
	Effective Gross Income	\$36.28		\$977,726	
	(Less) Expenses	(\$13.14)		(\$354,213)	<u>-</u>
	NOI	\$23.14		\$623,512	
iV.	Reuse Value				
	Private Investment Supported @	8 5%	ROC	\$7,335,000	
	<less> Development Costs</less>	0.570		(\$7,329,000)	;
	Reuse Value		-	\$6,000	_
				4-10-00	

Table 2 **Development Costs** Seminary Point Shopping Center Oakland, CA

Net Rentable Sq. Ft. Total number of parking spaces Parking Ratio (per 1,000sf) Site Area	26,950 73 2.71 73,616	£/D05	
Land Acquisition		\$/RSF	
Land			\$0
Legal & Other ¹		\$ 1	\$20,000
Total Land Acquisition	_	\$1	\$20,000
Site Improvements	•		
On-Site ¹		\$28	\$750,000
Off-Site			\$0
Total Site Improvements		\$28	\$750,000
Direct Costs			
Hard Costs ¹		\$142	\$3,820,000
Contingency		\$8	\$229,000
Tenant Improvements 1		\$36	\$962,000
Total Directs		\$186	\$5,011,000
Indirect Costs ²			
A&E Fees		\$11	\$288,000
Fees & Permits		\$13	\$346,000
Accounting & Legal		\$2	\$58,000
Property Taxes during Const. 1		\$0	\$11,000
Broker Commissions 1		\$13	\$362,000
Developer Fee		\$6	\$150,000
Soft Cost Contingency		\$2	\$60,000
Total Indirects		\$47	\$1,275,000
Financing			
Construction Loan Int. 1		\$4	\$120,000
Debt Placement Fee 1,2		\$4	\$120,000
Capital Placement Fee 1,2		\$1	\$33,000
Total Financing		\$10	\$273,000
Total Development Costs		\$272	\$7,329,000
Total Development Obsts	=	Ψ=, 2	41,020,000

¹ Based on Developer estimate. Proforma dated 10/19/2011.

Prepared by Keyser Marston Associates, Inc.
T:\17\17019\023\Seminary Point Proforma Summary 1_24_12.xls; Costs Summary; 3/30/12

² Developer's proforma includes Debt and Capital Placement Fees under Indirect Costs.

Table 3 Estimated Reuse Value Seminary Point Shopping Center Oakland, CA

I.	Income 1					
			Sq. Ft		<u>PSF</u>	Annual Income
	Walgreens		14,250	\$	26.32	\$375,060
	Financial	•	4,300	\$	28.00	\$120,400
	Food Service		1,200	\$	25.80	\$30,960
	Starbucks		1,800	\$	33.00	\$59,400
	Drive Thru		1,200	\$	•	\$0
	Subway		1,200	\$	30.00	\$36,000
	Restaurant		2,000	\$	25.80	\$51,600
	UPS Store	_	1,000_	\$	30.00	<u>\$30,00</u> 0
	Gross Rents		26,950		\$26.10	\$703,420
	Reimbursements				\$11.36	\$306,025
	Admin Fee on CAM					\$0
	Total Gross Income	¢			\$37.46	\$1,009,445
	(Less) Vacancy ²	5%			(\$1.18)	(\$31,719)
	Effective Gross Income				\$36.28	\$977,726
II.	Operating Expenses ¹					
	Management & Asset Mgt. Fee				(\$2.47)	(\$44,108)
	Non reimburseable expenses				(\$0.15)	(\$4,080)
	Reimbursable Expenses			(\$11.36)	(\$306,025)
	Total				\$13.14)	(\$354,213)
III.	NOI			_	\$23.14	\$623,512
					V _0.11	Ψ020,0 12
IV.	Reuse Value					
	Private Investment Supported @		8.5% ROC			\$7,335,000
	(Less) Development Costs				•	(\$7,329,000)
	Reuse Value					\$6,000

¹ Based on Developer estimate. Profonna dated 10/19/2011.

² Vacancy estimated, excluding Walgreens and including reimbursements

ATTACHMENT D FOOTHILL SEMINARY DEVELOPMENT .

						*/							,,								
Foottill Seminary D								in Lucius 🙀			STALL AND		o ilijakija			account continue		ได้แม่ในชาติบ	19.2°	Liffe, Kian	(,, ·
Bashbay + t.	Year	\$\$.1 ; *-	1100 2 8eF	\$2.3 € C	ត មារ¥ដែ⊹្	- 34 · 5	6	**. 7	3 and 8 . 1. "	. 9	£2″. 10 ; s	网 11.成	12	13	. Jai 14 350	15 ,	16	区系统17次表示	I 418	Q#19 (#)	20
Rovenue to the City	elenanci.																				,,,
Sales Tax	\$57,753	\$57,753	\$57,753	\$57,753	\$57,753	\$57,753	\$57,753	\$57,753	\$57,753	\$57,753	\$57,753	\$57,753	\$57,753	\$57,753	\$57,753	\$57,753	\$ 57.753	\$ 57,753	\$57,753	\$57,753	\$57,75
Permit Foes	\$152,000		1		-	1				` `	•					,,,,,,,,,,,,,,,,,,,,,,,,,,,,,,,,,,,,,,,	** * * * * * * * * * * * * * * * * * * *	,	, , , , , ,	, , , , , ,	
Business License	1				1						1										
Tax	\$9,810	\$9,810	\$9,810	\$9,810	\$9,810	\$9,810	\$9,810	\$9,810	\$9,810	\$9,810	\$9,610	\$9,810	\$9,810	\$9,810	\$9,810	\$9,810	\$9,810	\$9,810	\$9,810	\$9,810	\$9,810
Utility Tax	\$3,348	\$3,348	\$3,348	\$3,348	\$3,348	\$3,348	\$3,348	\$3,348	\$3,348	\$3,348	\$3,348	\$3,348	\$3,348	\$3,348	\$3,348	\$3,348	\$3,348	\$3,348	\$3,348	\$3,348	\$3,348
Property Tax	\$7,000	\$7,000	\$7,000	\$7,000	\$7,000	\$7,000	\$7,000	\$7,000	\$7,000	\$7,000	\$7,000	\$7,000	\$7,000	\$7,000	\$7,000	\$7,000	\$7,000	\$7,000	\$7,000	\$7,000	\$7,000
Total	\$229,911	\$77,911	\$77,911	\$77,911	\$77,911	\$77,911	\$77,911	\$77,911	\$77,911	\$77,911	\$77,911	\$77,911	\$77,911	\$77,911	\$77.911	\$77.911	\$77.911	\$77.911	\$77,911	\$77.911	\$77,91

Net Present Value \$1,058,833 Discounted Value 4%

Constuction Jobs 52 The formula is development costs of project/S140,000 Permanent Jobs 54 The formula is square feet of retail space/500

Totaf≵ 🗈 . . 406

Sales Tax The formula is + 0.143/square feet Permit Fees

This was provided by building services given the development costs of the project.

Business License Tax

The formula is .34/square feet

Utility Tax The formula is .143/square feet

> The Property tax is 1.17% of \$8,537,218 which is \$99,685. The share to the City is provided after AB1290 20% pass through the

City receives 34.55% of that amount is apx \$7,000.

Property Tax

Assumptions	
Size of Site (Sq Ft)	73,616
Retail Square Feet	26,950
Total Development	
Cost	\$7,329,000
Construction Cost	
(Hard)	\$5,737,218
Land Value of	
Consideration	\$2,800,000

OFFICE OF THE CITY GLERA OAKLAND

2012 APR 17 AM 10: 44

APPROVE	D AS TO	ORM AND LEGALITY
4 _		/ 000
	DEPUTY C	ITY ATTORNEY

OF	RDIN	ANCE	NO.	C.M.S	
----	------	------	-----	-------	--

AN ORDINANCE AUTHORIZING A DISPOSITION AND DEVELOPMENT AGREEMENT WITH SUNFIELD DEVELOPMENT, LLC, FOR THE SALE OF PROPERTY AT FOOTHILL BOULEVARD AND SEMINARY AVENUE FOR \$6,000 FOR DEVELOPMENT AS A RETAIL SHOPPING CENTER, AND ALLOCATING \$150,000 FOR REMEDIATION OF THE SITE

WHEREAS, the City owns eleven contiguous vacant parcels of land located at the southwest comer of Foothill Boulevard and Seminary Avenue (the "Property"), consisting of 1.69 acres, as more particularly described in the staff report accompanying this Ordinance; and

WHEREAS, the City purchased the Property from the Redevelopment Agency of the City of Oakland in 2012 for development purposes; and

WHEREAS, on September 4, 2009, a Notice of Development Opportunities ("NODO") was issued to solicit development proposals for the Property; and

WHEREAS, of the three proposals received in response to the NODO, the City's review panel awarded the highest number of points to the proposal submitted by Sunfield. Development, LLC ("Sunfield"); and

WHEREAS, Sunfield has proposed to develop approximately 26,950 square feet of new neighborhood-serving retail uses with 73 off-street parking stalls; and

WHEREAS, a reuse value analysis undertaken by Keyser Marston Associates, Inc., concludes that, based on a financial feasibility analysis of the proposed project, the fair reuse value of the Property is nominal; and

WHEREAS, staff is recommending that \$150,000 be allocated as an allowance to Sunfield to pay for remediation costs; and

WHEREAS, a Disposition and Development Agreement ("DDA") will set forth the terms and conditions under which the City will sell the Property to Sunfield and by which Sunfield will construct improvements on the Property; and

WHEREAS, the City Council has adopted Ordinance No. 10142 C.M.S., which establishes procedures for the sale and lease of City-owned property which is not surplus; and

WHEREAS, the sale of the Property to Sunfield for development and operation as a neighborhood-serving commercial retail center will further the health, safety, and general welfare of the residents of the City of Oakland by improving access to local goods and services and bringing a pharmacy and wellness services to the East Oakland community; and

WHEREAS, the development of the Property will eliminate physical blight, bring a vacant property to productive economic use, and act as a catalyst for the Foothill Seminary commercial district, and will generate financial benefits for the City from property taxes, business license, sales taxes, and utility taxes; and

WHEREAS, given the financial feasibility of the proposed project and the need to make the project work, the sale of the Property to Sunfield at a nominal cost of \$6,000 is necessary; now, therefore

The Council of the City of Oakland does ordain as follows:

SECTION 1. The City Council hereby authorizes the conveyance of the Property to Sunfield Development, LLC, or an affiliated entity approved by the City Administrator, for the price of \$6,000, in return for an agreement by the developer to develop and operate the Project as a neighborhood-serving commercial retail center.

SECTION 2. The City Council further allocates \$150,000 available from the Funding Agreement advance from the Central City East project area within the Central City East Capital Fund (5640) as an allowance to the developer for environmental remediation of the Property.

SECTION 3. The City Council hereby authorizes the City Administrator or her designee to negotiate and execute a Disposition and Development Agreement with Sunfield Development, LLC, or an affiliated entity approved by the City Administrator, for the sale and development of the Property consistent with the terms of this Ordinance, as well as negotiate and execute grant deeds and any other agreements or documents as necessary to convey the Property to Sunfield upon the satisfaction of any preconveyance conditions imposed by the City Administrator or her designee.

SECTION 4. Pursuant to Sections 1 and 8(c) of Ordinance No. 10142 C.M.S., the City Council hereby finds and determines that it is in the best interest of the City to sell the Property by negotiated sale to Sunfield at its fair reuse value given the need to redevelop the Property for the benefit of the community.

<u>SECTION 5.</u> All agreements associated with the Property and the project shall be reviewed and approved as to form and legality by the Office of the City Attorney prior to execution by the City, and shall be placed on file with the City Clerk.

SECTION 6. The City Council tinds and determines that the sale of the Property and the project are exempt from the California Environmental Quality Act ("CEQA") pursuant to Section 15332 of the CEQA regulations (in-till exemption).

SECTION 7. The City Administrator or her designee is hereby authorized to tile a notice of determination with the Office of the Alameda County Recorder and the State Office of Planning and Research, and to take any other action necessary in furtherance of the Project consistent with this Ordinance and its basic purposes.

SECTION 8. The record before this Council relating to this Ordinance includes, without limitation, the following:

- A. All staff reports, decision letters and other documentation and information produced by or on behalf of the City, including without limitation the Planning Commission Report, and all notices relating to this Ordinance and the DDA;
- B. All oral and written evidence received by City staff and the City Council before and during the consideration of this Ordinance, including without limitation the Planning Commission consideration of general plan conformity;
- C. All matters of common knowledge and all official enactments and acts of the City, such as (1) the General Plan; (2) the Oakland Municipal Code, including, without limitation, the Oakland real estate regulations; (3) the Oakland Planning Code; (4) other applicable City policies and regulations; and (5) all applicable state and federal laws, rules and regulations.

SECTION 9. The custodians and locations of the documents or other materials which constitute the record of proceedings upon which the City Council's decision is based are respectively: (a) the Office of Neighborhood Investment, 250 Frank H. Ogawa Plaza, 5th floor, Oakland CA; (b) Planning and Neighborhood Preservation Department, Planning Division, 250 Frank H. Ogawa Plaza, 3rd floor, Oakland CA; and (c) the Office of the City Clerk, 1 Frank H. Ogawa Plaza, 1st floor, Oakland, CA.

SECTION 10. The City Clerk is authorized and directed to retain a copy of the Final Report in the record of proceedings for this Project, which shall be maintained by the City Clerk.

SECTION 11. The recitals contained in this Ordinance are true and correct and are an integral part of the Council's decision.

SECTION 12. This Ordinance shall be in full force and effect immediately upon its passage as provided by Section 216 of the City Charter if adopted by at least six members of Council, or upon the seventh day after final adoption if adopted by fewer votes.

	••
IN COUNCIL, OAKL	-AND, CALIFORNIA,, 2012
PASSED BY THE F	OLLO W IN G V OTE:
AYES-	BROOKS, BRUNNER, DE LA FUENTE, KAPLAN, KERNI G HAN, NADEL, SCHAAF, AND PRESIDENT REID
NOES-	
ABSENT-	
ABSTENTION-	
G	ATTEST: LATONDA SIMMONS City Clerk and Clerk of the Council of the City of Oakland, California

AN ORDINANCE AUTHORIZING A DISPOSITION AND DEVELOPMENT AGREEMENT WITH SUNFIELD DEVELOPMENT, LLC, FOR THE SALE OF PROPERTY AT FOOTHILL BOULEVARD AND SEMINARY AVENUE FOR \$6,000 FOR DEVELOPMENT AS A RETAIL SHOPPING CENTER, AND ALLOCATING AND APPROPRIATING \$150,000 FOR REMEDIATION OF THE SITE

NOTICE AND DIGEST

This Ordinance authorizes the sale of City-owned real property located at Foothill Boulevard and Seminary Avenue to Sunfield Development, LLC, for \$6,000 for development of a neighborhood commercial retail center on the site. This Ordinance also authorizes the City Administrator to negotiate and enter into a Disposition and Development Agreement with Sunfield Development LLC for this transaction, and makes associated findings with respect to the California Environmental Quality Act (CEQA) and other matters.