

ALAMEDA COUNTY TRANSPORTATION COMMISSION

## East Bay Greenway Multimodal Project

Conceptual Typical Sections Oakland Project Segments

















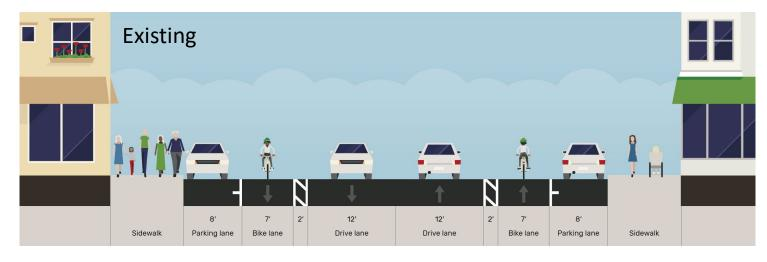


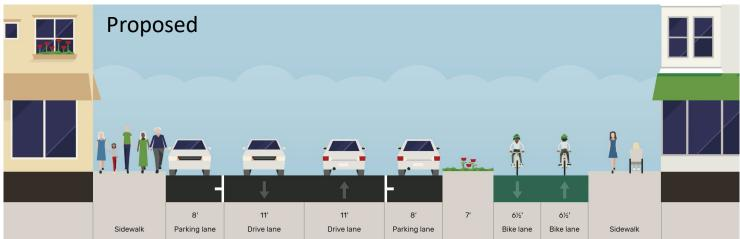






### 1) 10th St – Fallon St to 9th Ave



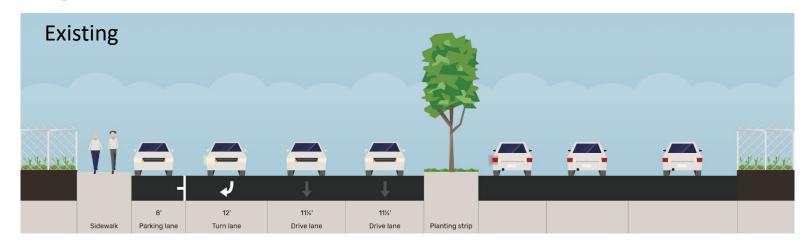




Example Facility – Marina Way, Richmond, CA



### 2) E 8th St - E 10th St to 14th Ave



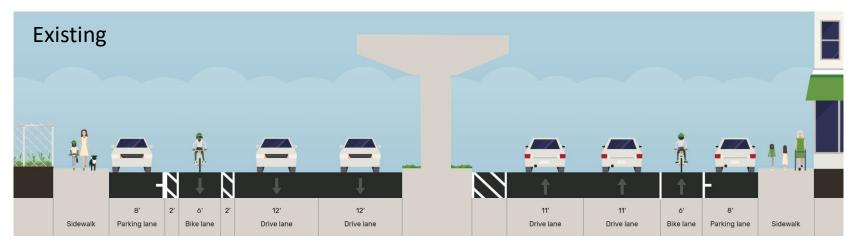


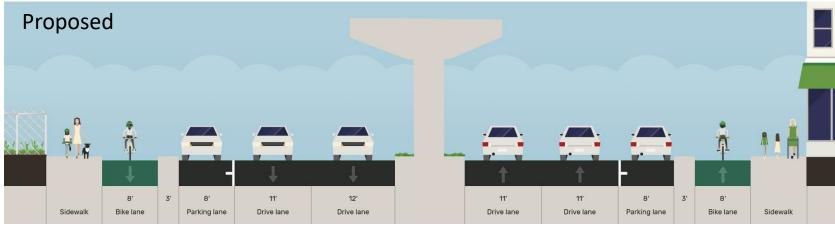


Example Facility – Marina Way, Richmond, CA



3) E 12<sup>th</sup> St – 20<sup>th</sup> Ave to Fruitvale Ave



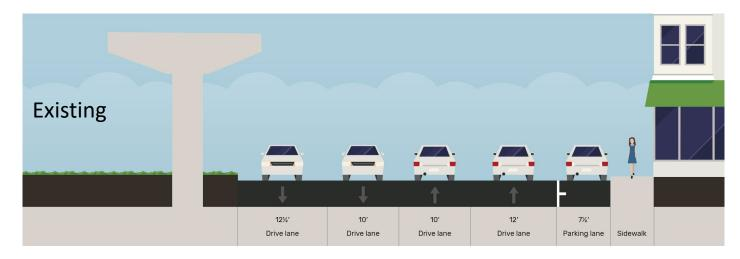


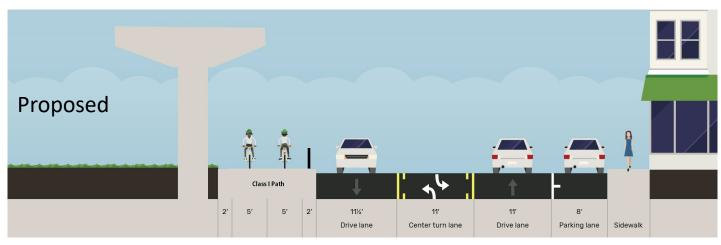


Example Facility – Milwaukee Ave, Chicago, IL



### 4) San Leandro St – 54<sup>th</sup> Ave to Seminary Ave



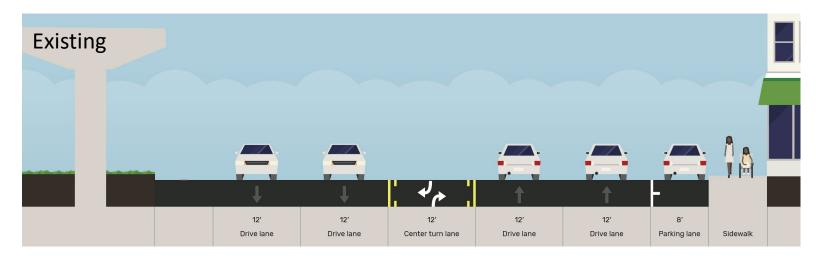


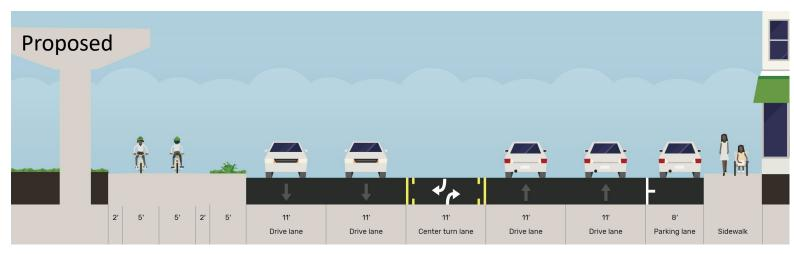


Example Facility – San Leandro St, Oakland, CA



# Conceptual Typical Sections: 5) San Leandro St – 85<sup>th</sup> Ave to 98<sup>th</sup> Ave







Example Facility – Lakeshore Drive, Oakland, CA



## Proposed Alignment Options

#### 6) San Leandro St – 98th Ave to 105th Ave



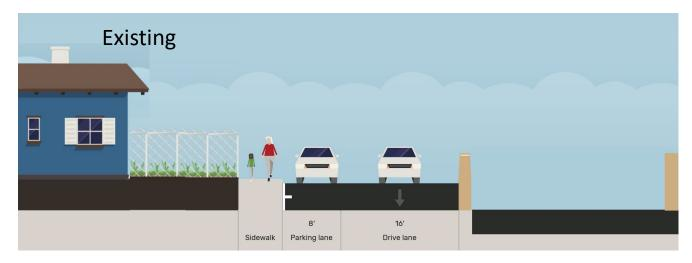


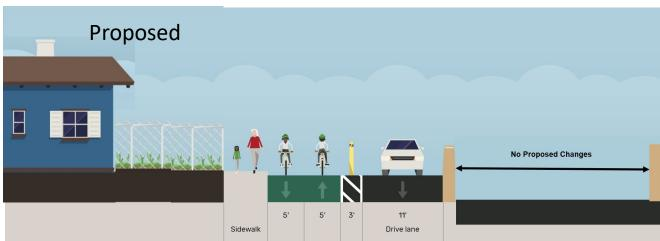
San Leandro Street tunnel at 105<sup>th</sup> Ave

DRAFT FOR DISCUSSION PURPOSES ONLY



### 7) San Leandro St – 105th Ave to Blenheim St



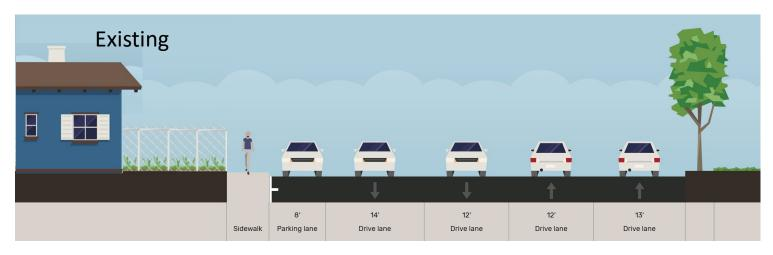


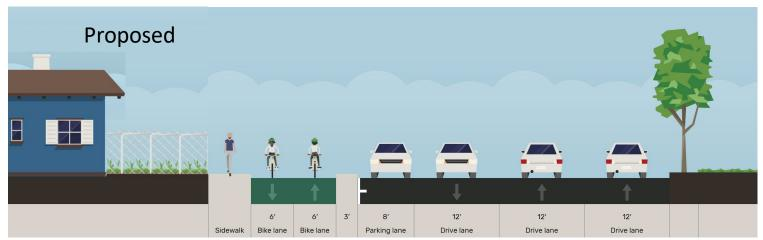


Example Facility – Bluebonnet Way, Austin, TX



### 8) San Leandro St – Moorpark St to W. Broadmoor







Example Facility – Cass St, Tampa FL

