Oakland General Plan Update 2045

Presentation to the Public Safety Committee

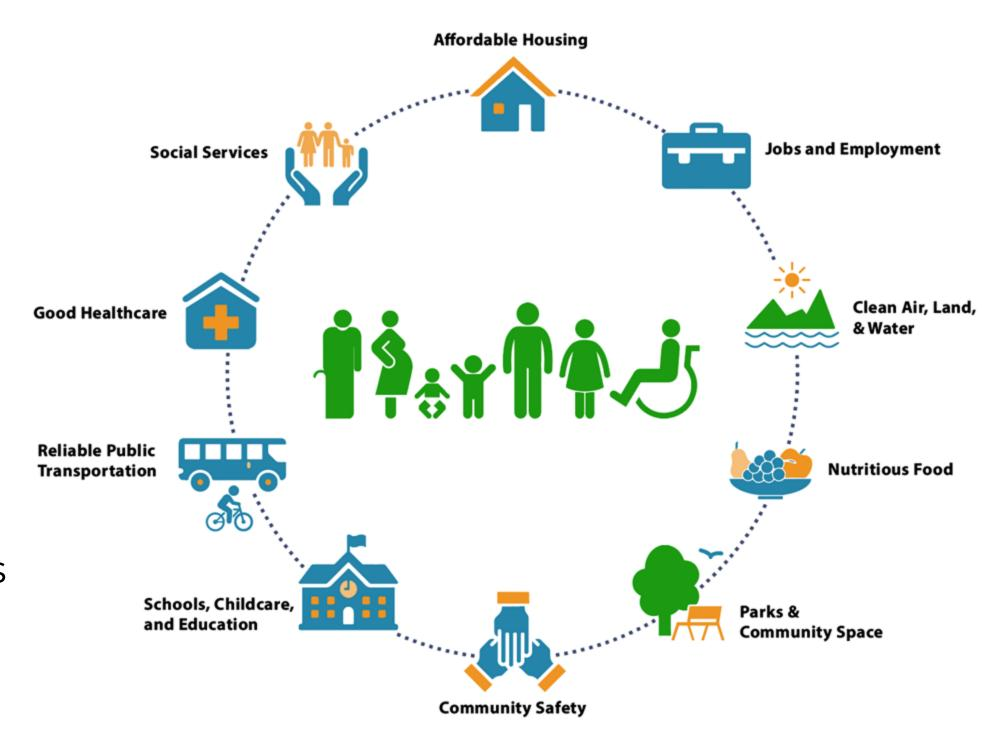
Planning and Building Department October 11, 2022





General Plan Background

- "Constitution" for development and conservation.
- Establishes citywide vision and supporting goals, policies, and implementation measures.
- Minimum Required Elements
 - Land Use, Circulation, Housing, Conservation, Open Space, Noise, Safety, Environmental Justice
 - Other Elements may be added, as needed
- Oakland will approach the General Plan Update in two (2) phases.



Phase 1 – General Plan Update

November 2021 – Spring 2023



HOUSING

Adopted 2014

- Addresses housing needs, at all income levels (2023-2031).
- Protect tenants and keep people in their homes. Preserve existing stock of affordable housing. Produce more affordable housing – lowerincome. Identify appropriate locations for housing.



SAFETY

Adopted 2004

(Last amended 2021)


Identifies natural and human-made hazards (wildfire, earthquake, climate change, flooding, etc.) and ways to reduce and manage impacts



ENVIRONMENTAL JUSTICE

New Requirement

- Addresses needs of most impacted and vulnerable communities
- Includes air quality and pollution; safe and sanitary housing; healthy food access; physical activity; investment prioritization; civic engagement



INDUSTRIAL LANDS Study

 Evaluate feasibility of various industrial sectors, including longevity of the Port of Oakland, and quality of life and environmental justice considerations.

Phase 2 – General Plan Update

Spring 2023 – Mid 2025



OPEN SPACE, CONSERVATION & RECREATION (OSCAR)

Adopted 1996



NOISE Adopted 2005



LAND USE & TRANSPORTATION

Adopted 1998

Includes Estuary
Policy Plan for areas
below Interstate 880



INFRASTRUCTURE & FACILITIES

New Element

- Overarching goals and policies for city infrastructure.
- Reflects capital improvements identified in the LUTE, OSCAR, Safety, and other General Plan elements.

Timeline

SPRING 2022 LAYING THE GROUNDWORK	SUMMER & FALL 2022 REVIEW & CO-DESIGN	WINTER 2022 AND SPRING 2023 EVALUATE, REFINE, & ADOPT
Collect and uplift known issues, key data, proposed solutions, goals and policies from current and past City adopted plans and community-led planning initiatives	Not Starting From Scratch: Review existing EJ and Safety goals and policies: What is working well? Identify Gaps: Where are there gaps? Where is improvement needed? Co-Design: Develop Draft EJ and Safety Goals, Objectives, Policies, and Programs. Develop comprehensive industrial lands study and recommendations for policy development.	Assess Impacts and Tradeoffs Public Draft Release of EJ and Safety Elements in January 2023
Ongoing Engagement for General Plan Update	WORKSHOPS, STAKEHOLDER INTERVIEWS, SURVEYS POP-UPS, & PRESENTATIONS AT NEIGHBORHO	S, CULTURAL EVENTS,

All Community Events and Public Meetings: oaklandca.gov/topics/meetings-and-events

Safety Element Update



Safety Element

- Oakland faces many hazards, including:
 - Environmental: wildfire, earthquakes/seismic hazards, flooding, extreme weather, climate change
 - Humanmade: hazardous materials
 - Certain populations may be more vulnerable to hazards
- SB 379 requires cities to address climate change adaptation and resilience in their general plan safety element
- Safety Element identifies natural and human-made hazards (wildfire, earthquake, climate change, flooding, etc.) and ways to reduce and manage impacts







Pre-existing conditions



Older populations or mobility impairments



Low-income communities



People who work outside



No vehicle/accessible transit

Safety Element Requirements

Topics	Requirements
Seismic and Geologic Hazards	•Slope instability •Policies and mapping related to seismic hazards (surface rupture, ground shaking, ground failure, tsunami, seiche, dam failure, subsidence, liquefaction, etc.)
Emergency Preparedness	 Evacuation routes Peakload water supply requirements Minimum road widths and clearances around structures Essential public facilities and their location Cooperative relationships with relevant public agencies
Flooding	 Mapped flood hazard zones and FEMA maps Appropriate mitigations for new development in hazard areas
Wildland and Urban Fires	 Fire Hazard Severity Zone mapping, historical fire data Avoid and minimize fire risk for new development
Climate Change Adaptation and Resilience (SB 379)	 Cal-Adapt information- risk of climate change, including assets ,resources, and populations Set of adaptation and resilience goals, policies and objectives based on results

Other Topics

Topics	
Hazardous Materials	 Materials spills and transport Cleanup
Public Safety	 Crime Prevention through Environmental Design (CPTED) Other topics cross-referenced with other elements. For example: Collisions and safer streets (EJ and LUTE elements) Community gathering places (LUTE, OSCAR, EJ) Interdepartmental/community collaboration to address community safety

City of Oakland's Hazard Risk Ranking Story Map Tool **Oakland's 2021-2026 LHMP** City of Oakland Hazard Mapper Hazard Mapper Hazard Ranking City of Oakland Risk Ranking Select Planning Area to Filter Bar Chart All Planning Areas (City Total) Select Hazard to See Risk Ranking on the Map Dam Feilure YGNACIÓ VALLEY **Hazard Ranking Dashboard** Walnut Creek The values presented on the Hazard Exposure Ranking Dashboard are the results of the exposure assessment conducted for each hazard scenario identified for the City of Oakland Hazard Mitigation Plan 2021 update. Belvedere Tiburo n The bar graphs display the ranking of all hazards relative to hazard exposure values within each selected planning area. To update the bar graph data, change the planning area selection. To view hazard layers, click on the layer icon on the map. Danville You can find more information about the data source and the specific hazard scenario that was assessed in the hazards sections listed below. Disclaimer: The hazards included on the chart are limited to the risk assessment completed for the 2021 City of Oakland HMP. San Francisco San F Hazard Risk Ranking within the Selected Planning Area Landslide Earthquake 36 Castro Valley Daly City Fire 33 State: Park Hayward Francisco 30 Severe Weather South San Francisco Bureau of Land Management, Esri, HERE, Garmin, USGS, NGA Hazard Dam Failure 24 Sea Level Rise City of Oakland Risk Ranking Flood

Select the planning area of interest on the filter bar on the top right

Initial Findings

Seismic Impacts

- Most of Oakland at risk for violent shaking.
- Aging housing stock and public infrastructure esp. in low-income areas.
 - Approximately 22,000 units with a soft-story condition
- Liquefaction susceptibility highest in the low-lying coastal areas.
 - Lower-income areas and communities of color at risk of liquefaction

Landslide Impacts

- Severe impact to Oakland Hills.
 - Higher-income and white residents at risk of landslides and ground shaking.
 - Vulnerable households are 22% black, 18% hispanic or Latinx, and 40% earn less than \$50,000 AMI

Initial Findings

Flood Impacts

- · High risk in the low-lying areas, e.g., Coliseum and West Oakland
 - Tracts in Downtown, Chinatown and West Oakland have high concentration of people living with a disability

Wildfire Impacts

- Wildfire smoke greatly impacts at-risk populations e.g., unhoused, outdoor workers, children, and residents who live in poorly insulated or ventilated homes.
- Wildfire threats impact to Oakland Hills and some neighborhoods with limited means of ingress and egress

Key Concerns and Policy Priorities

Concerns

- Extreme heat events disproportionately affect unhoused populations, people who live in housing with poor ventilation, and home-bound individuals
- Gaps in the 2021-2026 LHMP regarding city facilities for emergency response support
 - Many facilities do not have air conditioning or high-capacity HVAC air filtering systems or are not located where they are needed
- Need to expand emergency response capacity
- Concern about preemptive emergency response training model that is inclusive and reaches more diverse audiences
- Need to understand unintended consequences of policies

Policy Priorities

- •Maintain an equity lens throughout the entire update process
- •Prioritize collaborating with frontline communities
- Address hazards from wildfire smoke
- •Ensure adequate facilities for relief during wildfire smoke emergencies
- •Make decisions related to disaster risk within a disabilitycentered context - as populations age, people will develop more disabilities and so important to address these challenges in terms of an aging population
- •Consider equitable nature-based adaptation and urban greening that protects against sea level rise, urban flooding, and urban heat
- •Consider requiring new buildings to accommodate increase in sea level rise
- Consider policies that enforce groundwater monitoring
- •Consider policies that take into account the cost of maintenance

Oakland's First Environmental Justice Element

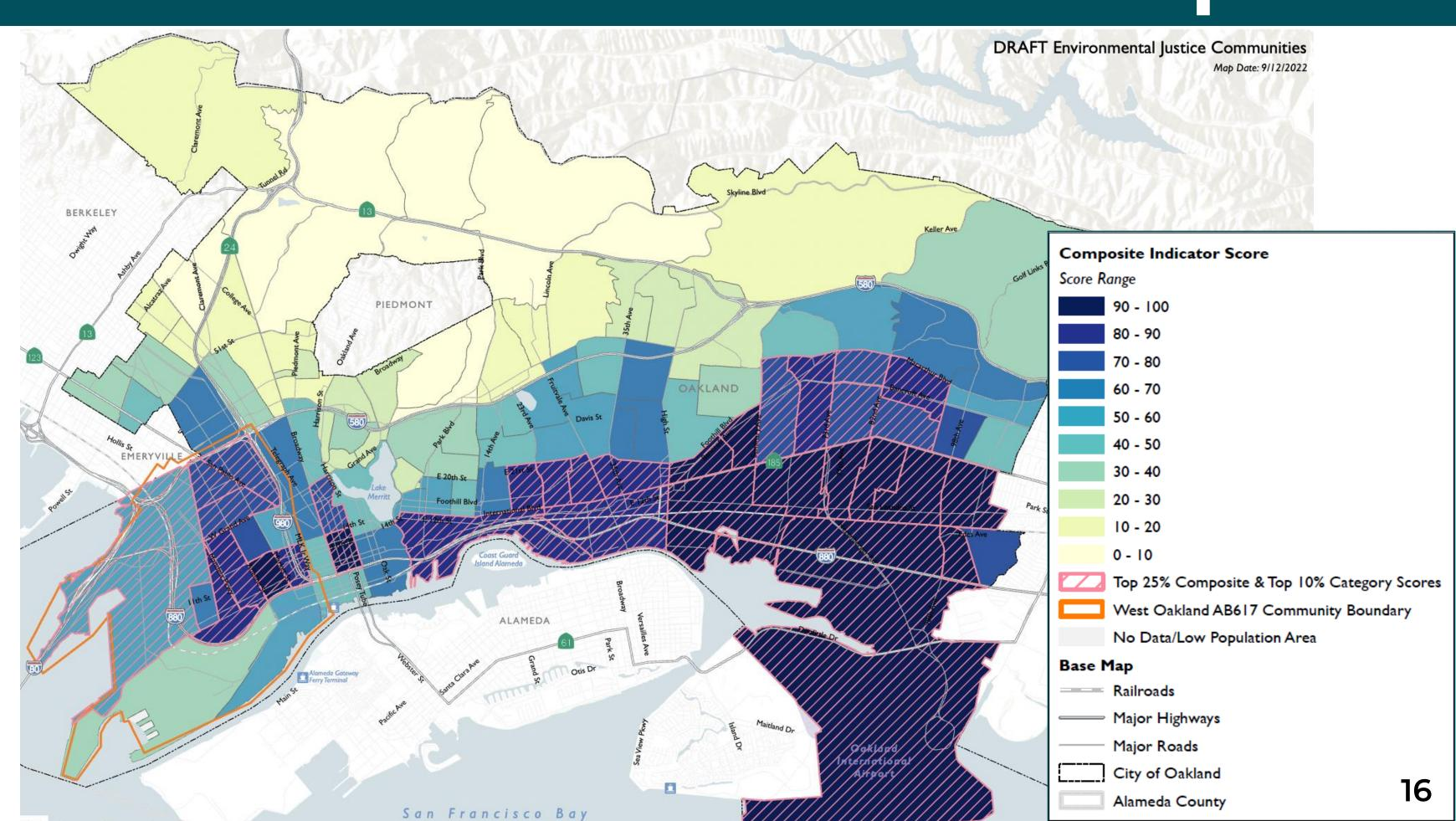


Environmental Justice Element

- Identify the location and characteristics of Environmental Justice (EJ) Communities* within the area covered by the General Plan.
- Identify objectives and policies to reduce the unique or compounded health risks in EJ Communities by:
 - ☐ Reduction of **pollution exposure**, including the improvement of air quality
 - Promotion of public facilities, food access, safe and healthy homes, and physical activity.
 - ☐ Promote **community engagement** in the public decision-making process.
 - ☐ Prioritize improvements and programs that address the needs of EJ Communities.
 - ☐ Reduction of **any** unique or compounded health risk not otherwise addressed above.



Updated EJ Communities Map



Potential EJ Policy Outcomes

Reduce Pollution Exposure

- Reduce and mitigate pollution from industrial uses & freeway traffic.
- Address and prevent health impacts of illegal dumping.
- Separate pollution sources from **sensitive land uses**, such as homes, schools, hospitals, libraries, etc.
- Address the **impacts of Goods Movement**: truck impacts and transportation of hazardous material.

Promote Safe and Healthy Homes

- Address the ongoing **impacts of redlining** by permitting more housing variety across all of Oakland.
- Provide ongoing support for, and address root causes of, **homelessness** in particular, the disproportionate impact of homelessness on Black, Indigenous, and People of Color.
- Facilitate development without displacement intentionally encouraging development that benefits existing residents.
- Address unsafe and unhealthy housing conditions by reducing exposure to mold, asbestos, lead, and other toxic substances. Reduce and mitigate pollution from industrial uses, freeway traffic

Promote Physical Activity and Public Facilities

- •Ensure EJ Communities have affordable, accessible, reliable, and safe **transportation options**.
- •Expand access to Oakland's **shoreline** for EJ Communities.
- •Implement the Urban Forest Master Plan: Expand and protect **tree canopy** cover in underrepresented areas of East and West Oakland provide shade, reduce urban heat island impacts, and reduce exposure to air pollution emissions.
- •Provide an equitable distribution of safe and well-designed parks and playgrounds, libraries, schools, childcare centers, public restrooms, and other public facilities.
- •Implement the City's 2018 cultural plan by promoting the value of "placemaking," "Place and Identity," and the "Civic Commons."

Promote Healthy Food Access

- Identify gaps in healthy food access, expand access to local healthy food to reduce food insecurity.
- Support local agriculture and equitable food production, for example by promoting community gardens.
- · Address the overconcentration of unhealthy retail (liquor stores, tobacco retailers).

Reduce Barriers to Civic Engagement

- Eliminate cultural and language barriers.
- Promote **broad and balanced participation** and increase representation in government.
- Support participatory budgeting.
- Promote cultural competence.
- Increase opportunities for youth.

Prioritize Improvements in EJ Communities

- Reduce economic inequities by targeting growth to build wealth in communities harmed by disinvestment, segregation and generational denial of opportunity.
- Promote clean, green jobs with focus on job training and opportunities for Black Americans, Indigenous peoples, Immigrants, and formerly incarcerated.
- Prioritize historically underserved areas for infrastructure improvements.
- Implement projects identified by existing residents in EJ Communities as funds become available.

Wrap Up & Next Steps



Feedback Requested

- Policy Direction: Key Goals Needed To Address Environmental Justice Issues and Advance Equitable Processes For Integrating Climate Resilience And Public Safety Strategies to address
 - Key Issues: Emerging environmental justice issues and issues related to natural and human-made hazards.
 - **Policy Gaps:** Current policy gaps related to environmental justice issues and issues related to natural and human-made hazards.
 - Racial Equity: How can the City more intentionally address racial equity or needs of vulnerable communities through these policies?

Next Steps

SPRING 2022 LAYING THE GROUNDWORK	SUMMER & FALL 2022 REVIEW & CO-DESIGN	WINTER 2022 AND SPRING 2023 EVALUATE, REFINE, & ADOPT
Collect and uplift known issues, key data, proposed solutions, goals and polices from current and past City adopted plans and community-led planning initiatives	Not Starting From Scratch: Review existing EJ and Safety goals and policies: What is working well? Identify Gaps: Where are there gaps? Where is improvement needed? Co-Design: Develop Draft EJ and Safety Goals, Objectives, Policies, and Programs. Develop comprehensive industrial lands study and recommendations for policy development.	Assess Impacts and Tradeoffs Public Draft Release of EJ and Safety Elements in January 2023
Ongoing Engagement for General Plan Update	WORKSHOPS, STAKEHOLDER INTERVIEWS, SURVEYS POP-UPS, & PRESENTATIONS AT NEIGHBORHO	S, CULTURAL EVENTS,

All Community Events and Public Meetings: oaklandca.gov/topics/meetings-and-events

LEARN MORE

To learn more about the **General Plan Update**, visit the website below and sign up for updates:

bit.ly/OaklandGPU